ART IN ARKANSAS

BUFFALO NATIONAL River at 50

SMALL TOWNS OFF THE BEATEN PATH

> UNIQUE PLACES To stay








The White River's Finest, Period

Experience unparalleled luxury at The White River Inn



Arkansas's Only Orvis Endorsed All-inclusive Lodge

- #1 Referred Lodge on the White River
- World-Class Guides, Service and Fishing
- Corporate Retreats/Team Building
- World-Class Trout
- Gourmet Meals Included
- Best View on the White River



Our season is year-around, come see us in Cotter, AR: Trout Capitol of the U.S.A. Call 870.430.2233 to book your stay.



870.430.2233 · THEWHITERIVERINN.COM · 918 COUNTY RD 174, COTTER, AR 72626

Ad paid for with a combination of state and Ozark Mountain Region funds.

FIND YOUR PLACE ON THE BUFFALO

- Fully-Equipped Luxury, Group and Family Log Cabins
- One-Day and Multiday Float Trips
- Canoe, Kayak and Raft Rentals
- Hiking and Biking Excursions
- Shuttle Services, Supplies
 and More

BUFFALO RIVER OUTFITTERS

BuffaloRiverOutfitters.com

1-800-582-2244 • (870) 439-2200 9664 Highway 65 N., St. Joe



Authorized Concessioner Buffalo River Outfitters is authorized to provide cance rentals and transportation services within the Buffalo National River.

Ad paid for with a combination of state and Ozark Mountain Region funds.



WELCOME TO THE NATURAL STATE!

THE ARKANSAS TRAVEL GUIDE WILL HELP YOU GET THE MOST OUT OF YOUR VISIT.



FRONT COVER: CRYSTAL BRIDGES MUSEUM OF AMERICAN ART, BENTONVILLE. BACK COVER: KINGS RIVER FALLS NATURAL AREA, WITTER.

STAFF CONTRIBUTORS:



LEAH DIPIETRO Deputy Chief of Communications



KIM WILLIAMS

ZOIE CLIFT

Travel Writer



DANYELLE PERRY Public Information Tech

JILL ROHRBACH Travel Writer



KIRK JORDAN Chief Photographer



Travel Writer

WILL NEWTON Photographer

The Arkansas Travel Guide is published annually. For additional copies of the Arkansas Travel Guide, visit Arkansas.com or call 800-NATURAL.

©CJRW 300 Main Street - Little Rock, Arkansas 72201 - CJRW.com 360,000 printed 1/22



TABLE <u>of</u> Contents

ARKANSAS WELCOME CENTERS	4
WELCOME TO ARKANSAS	8-9
INSIDE ARKANSAS	. 12-13
WHAT'S NEW?	. 16-17
ART IN ARKANSAS	20-23
BUFFALO NATIONAL RIVER	26-29
WATERFALLS & HIKING	34-37
LAKES	40-43
FISHING/HUNTING	48-50
CAMPING	54-56
UNIQUE LODGING	58-59
BIKING	62-65



CRATER OF DIAMONDS 68-71
STATE PARKS 74-76
HISTORY AND HERITAGE 78-80
FESTIVALS 82-83
CRAFT DISTILLERIES98-99
OFF THE BEATEN PATH 102-104
GREAT RIVER ROAD 106-107
ECLIPSE PLANNING 110
ACCESSIBLE ARKANSAS 114
LISTINGS 116-176
INDEXES 177-183





WELCOME TO The natural state

Located at entry points near the edges of the state, our **Arkansas Welcome Centers** are a travel oasis for road-weary drivers and riders. **Travel consultants are certified by the U.S. Travel Association** and love helping visitors and sharing their information and knowledge of everything Arkansas.

Not only can you pick up brochures, you can take a restroom break or check out the displays featuring Arkansas's heritage and culture. There's free Wi-Fi, up-to-date weather and traffic information, and some of the friendliest ambassadors Arkansas has to offer.

Arkansas Welcome Centers are open seven days a week from 9 a.m. until 5 p.m., except for New Year's Day, Easter, Thanksgiving Day, Christmas Eve and Christmas Day.

These map colors define Arkansas's six destination areas and coordinate with the listing sections in this Arkansas Travel Guide.

ARKANSAS Welcome centers

1 EL DORADO U.S. 167 South 870-881-9160

2 **RED RIVER** U.S. 71 North 870-772-7511

3 TEXARKANA I-30 East

870-772-4301

BENTONVILLE U.S. 71 North 479-855-3111

5 HARRISON U.S. 65 North 870-741-3343

5 SILOAM SPRINGS U.S. 412 West 479-524-4445

VAN BUREN/FORT SMITH I-40 West 479-474-9512

8 MAMMOTH SPRING U.S. 63 North 870-625-7364

9 BLYTHEVILLE I-55 North 870-762-2512

10 CORNING U.S. 67 North 870-857-6014


11 WEST MEMPHIS I-40 West 870-735-3637

12 HELENA-WEST HELENA U.S. 49 Bypass 870-338-7602

13 LAKE VILLAGE U.S. 65-82 870-265-5832

14 LITTLE ROCK

1 Capitol Mall, Suite 4A-900 501-682-7777







SCAN THIS CODE TO VIEW THE DIGITAL Version of this guide and all the other Arkansas tourism publications.

Follow us on Instagram @arkansas
 Like us on Facebook at Arkansas State Tourism
 Share your reasons to visit using the hashtag #visitarkansas



VISIT MOUNTAIN HOME

ENJOY PICTURE PERFECT GETAWAYS



There's no place like Arkansas for natural beauty, history, outdoor activities and a thriving downtown. And nowhere in the Natural State do you find all of these attributes together in one place quite like Mountain Home.

ENJOYMOUNTAINHOME.COM





WELCOME TO Arkansas!

WHATEVER SORT OF ADVENTURE YOU'RE CRAVING, THE NATURAL STATE IS READY AND WAITING WITH WIDE-OPEN LANDSCAPES AND HOSPITALITY FOR MILES.





Our state is blessed with an abundance of natural resources, outdoor activity options, world-class attractions and destinations, not to mention our friendly residents who are ready to welcome you to our home. Arkansas's tourism industry is one of the top economic drivers for our state, and it's easy to see why. An Arkansas trip is unlike any other.

You can dig for diamonds and keep what you find at Crater of Diamonds State Park in Murfreesboro.

Tour one of only two purse museums in the world at ESSE Purse Museum in Little Rock.

And enjoy James Beard-award-winning cuisine at Jones Bar-B-Q Diner in Marianna and Lassis Inn in Little Rock.

Arkansas is also home to some of the best mountain biking trails on the planet, not to mention the first national river (Buffalo National River) and the first unit in the national park system (Hot Springs National Park).

Again, welcome to our state! For more trip-planning ideas and inspiration, visit **Arkansas.com.**

Sincerely,

Slacy Aurot

Stacy Hurst Secretary Arkansas Department of Parks, Heritage and Tourism





Love hiking in the great outdoors? Enjoy authentic, local cuisine? Get a thrill hurdling down mountain biking trails? Arkansas has you covered.

Arkansas is known as The Natural State for a reason. Hiking, floating, fishing, hunting and cycling are just a few of our many outdoor activity options, along with golf, ATVing and even hang gliding. You can also take a backcountry aviation adventure and literally camp next door to your plane.

If your choice of adventure is more urban than outdoors, no need to worry. Bentonville is home to one of the finest American art museums in the nation, Crystal Bridges Museum of American Art. Our capital city of Little Rock offers culture, art and museums, not to mention outstanding dining.



You'll also find plenty of inexpensive family activities. Check out our 52 Arkansas State Parks, which are completely free to enter. Arkansas also celebrates its native sons Johnny Cash and Bill Clinton, and you can visit sites that recognize their contributions to American culture and history.

There's no doubt you'll find plenty to do in The Natural State. We can't wait to see you!

Sincerely,

2.3.m

Travis Napper Director Arkansas Tourism



LEFT: COSSATOT RIVER, MENA. ABOVE: CRATER OF DIAMONDS STATE PARK, MURFREESBORO. RIGHT: WILLIAM J. CLINTON PRESIDENTIAL CENTER AND PARK, LITTLE ROCK.



DON'T LET THE CALL OF THE OPEN ROAD BECOME A CALL TO 911. BUCKLE UP.

Seat belts save roughly **15,000** lives a year. So remember when you begin your road trip, the most effective thing you can do to protect yourself in a crash is to buckle up.

A reminder from the Arkansas State Police Highway Safety Office.



A A A A A A A A A A A A A A A A A A A	All Later
	6 MUSEUMS & SITES
	19 MAIN STREET COMMUNITIES
	77 NATURAL AREAS
AUTHENTIC ARKANSAS	ROAD TRIPS
	3 RESEARCH ARCHIVES
	13,858 HISTORIC MARKERS
	72,000+ ACRES
	the second se

AUTHENTIC ARKANSAS IS HOME TO SIGNIFICANT HISTORIC, CULTURAL AND NATURAL DESTINATIONS THAT MAKE TRAVELING WORTHWHILE. WE ARE HERE TO GUIDE YOU ALONG YOUR JOURNEY TO SEE THEM ALL.



DISCOVER MANY FREE SITES AND PLAN YOUR TRIP TODAY!




ArkansasHeritage.com


MEET THE PEOPLE. SEE THE PLACES.

ATG

nside Arkansas, a new web series from Arkansas Tourism, is designed to do exactly what its title indicates – give viewers an insider's view on the people, places and activities that make the state unique. The series, which launched on YouTube last fall, takes viewers on all-access tours of some of the most popular sites in Arkansas as well as on visits to hidden gems only the locals know. From behind-the-scenes distillery tours to fly fishing lessons with an expert angler, Inside Arkansas is a great way to find travel inspiration for visitors of all kinds.







OPPOSITE TOP: FLY FISHING ON THE WHITE RIVER. OPPOSITE BOTTOM: ROCK CLIMBING IN JASPER. ABOVE: VODKA DISTILLING AT DELTA DIRT, HELENA. BELOW: DIGGING FOR DIAMONDS AT CRATER OF DIAMONDS STATE PARK, MURFREESBORO.



UPCOMING EPISODES



Get expert advice on how to

land a rainbow trout from a professional angler.



SLEEPING WITH GHOSTS The Crescent Hotel, Eureka Springs

Walk the halls of what has been called the most haunted hotel in America on a private ghost tour.



ROCK CLIMBING Jasper

Learn the basic skills behind rock climbing at one of Arkansas's top destinations.



VODKA DISTILLING Delta Dirt, Helena

See how this company is turning sweet potatoes from their family farm into some of the besttasting vodka around.



DIGGING FOR DIAMONDS Crater of Diamonds State Park, Murfreesboro

An Arkansan who found a 10-carat diamond offers pro tips at the nation's only public diamond mine.

DISCOVER something new

COSSATOT RIVER STATE PARK





DEN STATE

STATE PARKS PASPORT War will purp related

Pick up the new ARKANSAS STATE PARKS PASSPORT

at any state park to document your travels.



From rugged trails and historic sites to scenic waterways, set out on a truly unique adventure with your family and friends at **Arkansas's 52 state parks!**

Order your free **ARKANSAS STATE PARKS GUIDE** online at **ArkansasStateParks.com** and start planning your adventure today.





WHAT'S NEW In the natural state



TRUMANN

The **St. Francis Sunken Lands Water Trail** outside Trumann is the newest of the Arkansas Game and Fish Commission's water trails. The "sunken lands" were created during the great New Madrid earthquake in 1811-1812, when the land around the St. Francis River dropped 6-8 feet over an area of about 30 miles and flooded. The adjacent wildlife management area provides habitat for waterfowl and other migratory birds. Beavers, otters, deer and raccoons travel and feed along the river, giving kayakers and canoeists a great opportunity for wildlife watching.





BENTONVILLE

The **Quiver Archery Range** is a 70-meter outdoor range with 20 archery lanes. Professional staff provide individual instruction. Archery lanes can be reserved by the hour, or annual memberships are available for individuals and families.

ROGERS

Rogers is now home to the world's largest Daisy BB gun with the installation of a 25-foot-tall Daisy BB Gun on the sidewalk outside of the **Daisy Airgun Museum**.

HISTORIC HELENA

Delta Dirt Distillery in Historic Helena officially opened its doors in April 2021. The family-owned craft distillery produces handmade and locally inspired vodka (and will eventually produce gin, whiskey and liqueurs). The distillery uses produce and grains grown on the four-generation family farm located in Phillips County. Delta Dirt Distillery plans to "Raise Spirits in the Delta" one bottle at a time. Tours available. See page 98 for more details.

OPPOSITE: ST. FRANCIS SUNKEN LANDS WATER TRAIL, TRUMANN. **ABOVE:** WORLD'S LARGEST BB GUN, ROGERS. **RIGHT:** THE RESERVE, HOT SPRINGS.

LITTLE ROCK

The Arkansas Museum of Fine Arts,

formerly known as the Arkansas Arts Center, has undergone a transformation of the museum building and grounds. See page 20 for more details.

River Mountain Park stands out as being the first professionally built mountain bike trail within the Little Rock city park system. It has around 10 miles of trails that offer a range of terrain, including downhill sections, for various riding levels.

HOT SPRINGS

The Reserve at Hot Springs is a new boutique property in Hot Springs. This historic estate, located at 2330 Central Avenue, has been fully restored with 12 guest rooms and suites. Situated on four acres, The Reserve at Hot Springs features the W.C. Brown House, a former private mansion and now a national heritage landmark. Originally built in the Queen Anne style in 1890 and then later updated with Neoclassical architecture in 1919, the house is complemented by the surrounding Legacy House, Carriage House, Enclave Suite and adjoining conservatory, gardens and additional space for events.





RACING • CASINO • HOTEL • SPA • EVENT CENTER • DINING LIVE RACING DECEMBER - MAY • OAKLAWN.COM



The city of North Little Rock is always up to something fun: new public art; outdoor adventure; chef-driven restaurants, live entertainment. We're also known as "Dogtown", are home to minor league baseball team Arkansas Travelers and host live concerts at Argenta Plaza. Come see what we're up to!



600 Main St., Ste. 120 North Little Rock 72114 (501) 758-1424



Ad paid for in part with state and Heart of Arkansas funds.

NCR NORTH Little Rock


NORTHLITTLEROCK.ORG @EXPLORENLR #EXPLORENLR (f) (y) (0) (0) THE ART SCENE IN ARKANSAS IS BOOMING.





he Arkansas Museum of Fine Arts, formerly known as the Arkansas Arts Center, is slated for an exciting and much anticipated reopening in Little Rock. Work on the museum, which included both a redesign and expansion, began in 2016 and has completely transformed the museum building and grounds.





The interesting architecture of the museum, which is free to visit, includes an innovative roof of thin, folded concrete that spans the entire length of the building. The curving indoor space winds through the entire building and connects the museum's main spaces.

The state-of-the-art building, located at **501 East Ninth Street**, includes gallery space to house installations from the museum's 14,000-work collection as well as temporary exhibits. Also at the museum are the Windgate Art School, an on-site theater and lecture hall, outdoor gathering spaces, a restaurant with outdoor dining and more. In addition to outdoor gathering spaces, the museum has created a large elevated indoor space with comfortable chairs, tables, Wi-Fi and a cocktail bar.

LEFT AND THIS PAGE: ARCHITECTURAL RENDERINGS OF THE ARKANSAS MUSEUM OF FINE ARTS, LITTLE ROCK. The museum's original 1937 limestone façade has been positioned as a beautiful feature of the main north entrance to the building.

More than 11 acres of newly landscaped grounds surround the museum at historic **MacArthur Park**, including new walking trails. These new pathways invite visitors to explore the museum's connection to this historic landmark, which is Little Rock's oldest municipal park.





LEFT: FRANK LLOYD WRIGHT'S BACHMAN-WILSON HOUSE AT CRYSTAL BRIDGES, BENTONVILLE. BOTTOM: CRYSTAL BRIDGES MUSEUM OF AMERICAN ART, BENTONVILLE. BELOW: THE MOMENTARY, A SATELLITE TO CRYSTAL BRIDGES, IS A CONTEMPORARY ART SPACE IN DOWNTOWN BENTONVILLE.

CRYSTAL BRIDGES MUSEUM OF AMERICAN ART

Art and nature coexist at another art and architectural wonder in Arkansas: Crystal Bridges Museum of American Art in Bentonville. The permanent collection of art found here spans five centuries of American masterworks ranging from the Colonial era to the current day. The permanent collection can be seen year-round, and there are temporary exhibitions throughout the year. The museum building itself is a work of art, and also of note are the beautiful grounds, which feature sculptures and 3.5 miles of walking trails that link the museum's 120-acre park to downtown Bentonville. Also onsite is a restaurant, museum store, library and a Frank Lloyd Wright house that has been preserved and relocated to the grounds. The museum is planning a major expansion that is slated to boost its size by 50 percent. Plans are to start the project in 2022 with completion by 2024.



ART IN THE OUTDOORS

You don't have to spend the day indoors to enjoy art. Little Rock, North Little Rock, Hot Springs and Fayetteville all have a strong outdoor art scene with many beautiful murals found throughout the cities. The city of Pine Bluff also has more than a dozen murals that depict the history of the city. In downtown Fort Smith, "The Unexpected" is an impressive mural project of more than 30 murals showcased on several buildings. For outdoor sculptures, visit the whimsical Vogel Schwartz Sculpture Garden, located in Riverfront Park in Little Rock. See sculptures in all shapes and forms, some big, some small, some fanciful and some with a deep message to convey.





LEFT: THE UNEXPECTED, FORT SMITH. ABOVE: VOGEL SCHWARTZ SCULPTURE GARDEN, LITTLE ROCK.

Bentonville: your arts destination

Crystal Bridges | Five centuries of American art The Momentary | Contemporary visual & performing arts

- THE PARTY OF THE



oubelondhe



479.418.5700 CRYSTALBRIDGES.ORG | BENTONVILLE, AR | THEMOMENTARY.ORG 479.367.7500

"Nothing makes you happier than walking up a rainbow."

Whether they're strolling through our historic downtown, taking in our artsy atmosphere, or exploring our stunning natural surroundings, people say the most curious things when they visit us here in Eureka Springs. Come visit our guirky corner of Arkansas and find out why.



EUREKASPRINGS.ORG EUREKA SPRINGS. CURIOUS INDEED.

THE BUFFALO RIVER:

50 YEARS AS A NATIONAL RIVER



Allowed to remain as Mother Nature intended, the Buffalo National River in northern Arkansas provides a beautiful space for hiking, horseback riding, canoeing, caving, fishing, wildlife watching and much more. **The Buffalo River was designated by Congress as America's first national river 50 years ago.**



Along the river, the National Park Service oversees more than 95,000 acres containing three designated wilderness areas. Tall limestone bluffs in earthy hues of gray, tan and brown are defining features of the Buffalo. Rushing whitewater is interspersed among sections of calmer water as the river winds its way 135 miles through the lush green valley that is home to elk, deer, black bear and other woodland creatures. It is a prime example of one of the last free-flowing streams of the Ozark region.

Over the years, millions of people have taken advantage of this landscape that is still free, wild and natural.

ROCK

To rock climbers, **Sam's Throne** is probably the most well-known chunk of rock in the Ozarks. Another hot spot for climbing in Buffalo River country is on private land owned by **Horseshoe Canyon Ranch**, where you can pay to climb. Plenty of rock in the area is suitable for bouldering.



WILDLIFE

An activity that's easy for the whole family to enjoy is wildlife watching, particularly of elk. A herd of about 600 roam the area. While not confined to the park, the herd is predominately found around the upper Buffalo. The large beasts prefer open areas for grazing with nearby wooded areas for resting. Drivers often stop their cars along roads in and around **Boxley Valley** to view elk in the fields. Morning and evening are the best times to see them. Elk education centers in Jasper and Ponca are great places to learn more.

WATER

While spring is usually the most popular floating season, sections of the river can be floated year-round. The upper Buffalo is best floated in the spring when its rapids are the most exciting. The middle section is great for canoeing in late spring and early summer, while the lower is great to float year-round. With the right gear, winter is a nice time to be on the river as well. Plenty of canoe and kayak outfitters service the river.

TRAILS

Mountain biking and hiking are very popular activities in this river park. More than 100 miles of maintained trails are open year-round. There are more than 75 miles of designated equestrian trails as well as horse camps. Some trails offer views from the top of the limestone bluffs. Other treks snake through the woods past remnants of old homesteads and down old logging roads.

TOP: ROCK CLIMBING AT SAM'S THRONE. **LEFT AND BELOW:** FLOATING ON THE BUFFALO NATIONAL RIVER.

FISH

Anglers will find a wild fish population of more than 60 species, including smallmouth bass, largemouth bass, Ozark bass and goggle-eye.

LODGING

Overnighting along the Buffalo can be unrolling a sleeping bag on a primitive backpacking adventure, pitching a tent at a National Park Service campground or staying in rustic housekeeping cabins constructed in the late 1930s by the Civilian Conservation Corps at **Buffalo Point**. Cabins and resorts just outside the park are popular with visitors as well.

HISTORY

Full of scenic beauty, the Buffalo retains cultural and natural history also. Historic areas such as the **Boxley Valley Historic District**, the **Parker Hickman Homestead** and the **Villines Cabin** can be explored. The Buffalo National River preserves many pioneer homesteads ranging from the 1840s to the 1930s. The ghost town of **Rush** is preserved and interpreted with exhibit panels.

Go to nps.gov/buff for more information about programs in the park and approved float service outfitters.




TOP: STEEL CREEK, BUFFALO NATIONAL RIVER. **ABOVE:** DARK SKY, BUFFALO OUTDOOR CENTER. **RIGHT:** PIONEER HOMESTEAD, RUSH.

DARK SKY DESIGNATION

The darkest skies in The Natural State can be found at one of Arkansas's greatest natural treasures. The Buffalo National River is now an International Dark Sky Park, a designation made by the non-profit International Dark-Sky Association.

The Association is the recognized authority for night sky protection and works with governments, communities and city planners to help reduce impacts to natural night skies where possible. The park's work to promote the protection of the Buffalo National River's natural nighttime environment as a resource to be enjoyed by visitors is what inspired the designation.

The Buffalo National River is the 26th National Park Service site to receive this designation and the first in Arkansas.



CELEBRATING 50 years

The Buffalo River was the first in the U.S. to be given a designation as a national river. This interesting piece of real estate was embroiled in a huge controversy between being dammed and being preserved as a free-flowing stream for several decades, beginning in the late 1930s. On March 1, 1972, the national river designation was finally approved by President Nixon.

Anyone who has gazed upon Big Bluff, seen the reflection of Skull Rock on a fall day, hiked the trail to Indian Rockhouse, visited Collier Homestead near Tyler Bend, guided a canoe down the river's many miles, stuck their toes or a fishing line in the water, or had a myriad of other experiences knows the Buffalo River is definitely worthy of the national designation.

Park staff have created several events throughout 2022 to celebrate the 50th year of this national park. See details at nps.gov/buff.

JasperArkansas.com

Adventure • Float • Eat • Shop • Stay Discover 10 things to do within 5 minutes of Jasper, Arkansas.



Ad paid for with a combination of state and Ozark Mountain Region funds.

Your Ozark Adventure Headquarters

Featuring Buffalo National River Great Escapes



Country Cabin Comforts

• Scenic Ozark Mountains • Guided Trips for Smallmouth Bass, Trout and Largemouth Bass • Canoes • Kayaks • Rafts • Johnboats • Hiking • Camping Near Buffalo Point Campground • Lodge • Cabins with Fireplaces and Jacuzzis


Packages Available

23 Highway 268 E. #1 • Yellville, AR

1-800-554-8657 • WildBillsOutfitter.com

Gift Certificates Available • Give a Gift of Good Times and Memories • Romance • Fun • Adventure GREAT STOP FOR BBQ AND GAS!

Wild Bill's Outfitter is an authorized canoe concessioner of the National Park Service, Department of the Interior.



Experience the ultimate Buffalo River escape!

GilbertStore.com

Journey back in time. Visit our live working museum located in the Gilbert General Store, Est. 1901. We provide all your floating needs, including canoes, kayaks, rafts and shuttle services.



Enjoy a float trip on the Buffalo National River. Then settle into one of our luxury log cabins, guest houses or duplex cabins located a very short walk from the river. RV and tent camping also available.

- Mobile Friendly
- Online Booking
- Free Wi-Fi

CLOSEST CABINS TO THE RIVER ON THE RIVER!

#1 Frost Street, Gilbert - gilbertriverfun@gmail.com - 870-439-2888 - GilbertStore.com Authorized NPS Canoe Concessionaire

Ad paid for with a combination of state and Ozark Mountain Region funds.



Luxury is Spending Time with the Ones You Love



Rainbow Drive Resort

- Excellent Year-round Fishing
- Beautiful, Quiet Setting Close to Town
- Deluxe Riverfront Cabins, Lodges & Private Homes

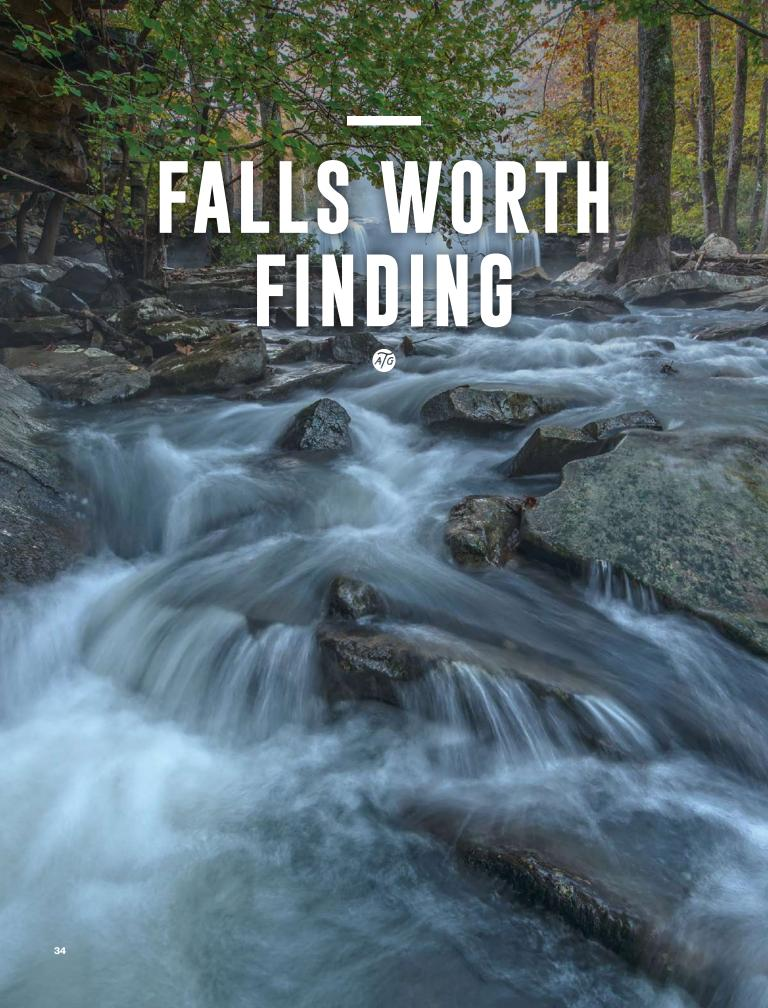
(Premium Bedding, Screened Porches, Full Kitchens)

- RV Sites & Camper Cabins
- Jon Boat & Canoe Rentals
- Outstanding Trout Guides, Fly & Spin (Catching Guaranteed)
- Catered Meals & Group Packages Custom Designed for You

RainbowDriveResort.com (870) 430-5217 • 669 Rainbow Landing Drive • Cotter, AR

Ad paid for with a combination of state and Ozark Mountain Region funds.

White River Record Brown Trout Caught Here!



hat is it about waterfalls that pulls people in? Perhaps it's the wild sounds. The roar, splash and splatter of water rushing over ledges and between rocks. Perhaps too it's the location these wonders are found – on scenic rivers, in box canyons, along trails through forests of thick canopies and rock outcroppings. Because it requires surrounding one's self in nature and provides a sense of adventure, hiking to waterfalls is a popular activity in Arkansas.

RICHLAND CREEK WILDERNESS

One of the best places to find these flowing beauties is the Richland Creek Wilderness Area. Created by the 1984 Arkansas Wilderness Act, it contains 11,822 acres in the middle of the Ozark Mountains. The narrow valleys in the wilderness are bordered by a combination of steep-sided slopes and vertical sandstone and limestone bluffs more than 100 feet high. Located within Ozark-St. Francis National Forest, the wilderness is managed by the U.S. Forest Service and is known for its crystalclear creeks and waterfalls.

THE PERFECT PLACE TO START YOUR WATERFALL QUEST IS THE RICHLAND WATERFALLS WELCOME CENTER IN WITTS SPRINGS.

RICHLAND WATERFALLS WELCOME CENTER

More than 30 waterfalls have been catalogued in the Richland Creek watershed. The tallest one is Terry Keefe Falls at about 78 feet high. Six Finger Falls is not high at all, but very impressive. You can find a map of them all, along with restrooms, at the Richland Waterfalls Welcome Center. The center also has coffee, free Wi-Fi and tables and chairs if you want to rest or take some time to read brochure material and plan a hike. There's a video to watch, a giant wall map, photos, a push pin map to show where you are from and a visitor log book.

While the welcome center is unstaffed, the building serves as the community center for Witts Springs, and locals are in and out of this public building.

The center is open from 8 a.m. until 7 p.m., seven days a week. It's free to enter and use the facilities. Overnight stays are available at a suggested donation of \$15. 196 Highway 16 West, Witts Springs, Arkansas 72686. \bigcirc

OPPOSITE: FALLING WATER FALLS, RICHLAND CREEK WILDERNESS AREA, SAND GAP. BELOW: SIX FINGER FALLS, RICHLAND CREEK WILDERNESS AREA, SAND GAP.





SUGGESTED WATERFALL HIKE

From the Richland Waterfalls Welcome Center, take a left onto AR 377 and within about a mile turn right onto Richland Creek Road. Take this road all the way to the bottom to its intersection with Falling Water Road.

Take a left and follow the road over the concrete slab bridge to cross the creek. Parking is possible on the right or left immediately after crossing the creek. A trailhead on the right leads to Horse Tail Falls, Intersection Falls, Six Fingers Falls and Box Canyon Falls (a.k.a. Fuzzy Butt Falls). The hike to Box Canyon is only about a mile. Numerous other falls can be found farther along the trail.

Take a right and find a wide spot to park your car. Walk north along the road past Six Finger Falls, where kayakers sometimes play. Just past Six Finger Falls is a trail to Terry Keefe Falls. It's about a 0.6-mile hike. Back at your car, continue north to drive through the scenic area, reaching Stack Rock, the Stack Rock Homestead, and eventually Richland Valley, the Buffalo National River and the town of Snowball.

RICHLAND CREEK RECREATION AREA

Here you'll find a small picturesque mountain stream with waterfalls, rocks and bluffs and access to the Richland Creek Wilderness Area. It contains 11 family camping units. Because of very rough roads, visitors are not encouraged to take camping trailers to Richland Creek.


If you don't want to camp, numerous cabins for rent can be found in the area.

IF YOU GO

Some things of note when traveling to this wilderness area:

- Waterfalls are best viewed after ample rainfall.
- There are no official trails to any of the waterfalls. There are some existing unofficial trails, and hikers are advised to stay on them.
- Please practice "Leave No Trace."
- There is poor-to-nonexistent cell phone coverage throughout the area.





OPPOSITE: THE FALLS AT LAKE CATHERINE STATE PARK, HOT SPRINGS. ABOVE: LITTLE MISSOURI RIVER FALLS, MENA. BELOW: COSSATOT RIVER STATE PARK, UMPIRE.



LITTLE MISSOURI FALLS near Mena

From Hot Springs, go west on U.S. 70 to Glenwood, then onto Salem. At Salem, turn right (west) on **Arkansas** 84 to Langley. At Langley, head north on **Arkansas 369** where you'll find signs directing you to the falls.

2

COSSATOT RIVER STATE PARK - NATURAL AREA Umpire

The park extends from the Ouachita National Forest, near the Arkansas 246 bridge on the north, to the Corps of Engineers property on Gillham Lake, south of Arkansas 4. The falls can be reached via Weyerhaeuser Road #52200 which runs between Highways 4 and 246 on the east side of the river. From Road 52200, turn west on 52600 which leads to Cossatot Falls.

3

THE FALLS AT LAKE CATHERINE STATE PARK Hot Springs

From I-30 (Exit 97) near Malvern, go north 12 miles on **Highway 171**, which dead ends at Lake Catherine State Park. Follow signs to the Falls Branch Trail. The waterfall is located approximately 1/4 mile from the trailhead.

IF YOU'RE BIG ON LITTLE ROCK.



Ad paid for with State and Heart of Arkansas funds.

O PINNACLE MOUNTAIN STATE PARK

Post Winery

Fort Smith Unexpected Mural Project

Queen Wilhelmina State Park

Fort Smith <u>National Historic Site</u>

Cossatot River

Lake Fort Smith State Park

A national historic site, the state's highest peak, Arkansas Wine Country, walkable outdoor murals, a wild and scenic river and the best bluegrass you could hope to hear are just some of the things you'll find in Western Arkansas' Mountain Frontier. Order your free vacation guide to find more.

WESTERN ARKANSAS'





To get a FREE VACATION GUIDE, use your smartphone to scan this code, call 1-800-332-5889 or go to VisitWestArkansas.com



This ad is paid for with a combination of State Funds & Private Regional Association Funds. For more information on our region, go to VisitWestArkansas.com.

DINING ON THE LAKE *i*

Packed coolers or houseboat fridges holding snacks and meals are part of the summertime fun of boating on a lake. But vacation eating adventures come in the form of restaurants on the water too. Arkansas lakes offer plenty of lakeside eateries. When you're running low on supplies, need a treat or just want to experience something new, there are many dining adventures you can have by boat in The Natural State.

LAKE OUACHITA

This lake is the largest in the state and features prime fishing and beautiful scenery. The lake is surrounded by the scenic Ouachita National Forest, and there are privately owned resorts, a state park and Corps of Engineers campgrounds on the lake's shores. If you want to grab a bite while enjoying these waters, you have many options, including **Mountain Harbor Lodge Restaurant at Mountain Harbor Resort & Spa**. The restaurant is open for breakfast, lunch and dinner and has a large range of options on the menu. There is also a floating Subway at the marina that is open seasonally.

LAKE CATHERINE

Lake Catherine is home to **Lake Catherine State Park**, which has the only full-service marina on the small lake. In the summer months, it is open for items such as snacks, drinks and fuel.

OPPOSITE AND ABOVE: BUBBA BREW'S SPORTS PUB & GRILL, LAKE HAMILTON. **RIGHT:** MOUNTAIN HARBOR RESORT & SPA, LAKE OUACHITA.



LAKE HAMILTON

This lake is a popular residential lake for fishing, boating and many water sports. On the lake's shores are attractions like **Garvan Woodland Gardens**, which you can get to via land or boat. Lake Hamilton is lined with condos, resorts, homes and many restaurants. Among them is **Bubba Brew's** on Lake Hamilton, a local brewery and grill that has an outdoor deck.



LAKE GREESON

Lake Greeson is a beautiful lake that has a wealth of camping areas around its lakeshore, including at **Daisy State Park**. **Self Creek Lodge & Marina** has a spot to relax and enjoy a pizza or snacks from the snack bar. There are tables on the deck and also an indoor sitting area. **Swaha Lodge & Marina** is home to the **Dam Grill**, which is open seasonally with lakeside dining from Memorial Day to Labor Day.

DEGRAY LAKE

DeGray Lake is popular for fishing, kayaking, boating, camping and water sports. Arkansas's only resort state park, **DeGray Lake Resort State Park**, is here, and you can enjoy a bite to eat at the park's lodge restaurant, the **Shoreline Restaurant**. This restaurant serves breakfast, lunch and dinner and has a variety of dishes for all tastes. Snacks can also be found on the lake at a full-service marina at **Iron Mountain Lodge & Marina**.



BULL SHOALS LAKE

Bush's Pizza in Bull Shoals isn't on the water. But, all you have to do is call in an order and they will bring it to your boat. They deliver to all docks and ramps in Bull Shoals, Lakeview and Fairview, including private docks. In addition to their signature crust, they offer a cauliflower crust that's gluten free. The hot subs are the talk of the town, and they also serve calzones, wings and salads.

LAKE NORFORK

Did someone say milkshake? **Jordan Marina** offers pizza, wings and milkshakes. Call in your pizza order while you're out on the water, and they'll have it hot from the oven for you when you hit the dock. They have tables and chairs for guests to use while enjoying the food.

BEAVER LAKE

Located on the north shore of Beaver Lake, Ventris Trail's End Resort in Garfield is a great place to stay. It's also a great place to visit by boat when you're hungry. Just tie up to its small dock and walk through the wooded path for sandwiches, salads, burgers, chili dogs, pizzas and plenty of summertime desserts.

This is only a sample of the many lake dining options that can be found in Arkansas. For more, visit Arkansas.com.

OPPOSITE TOP: SELF CREEK LODGE & MARINA, KIRBY. OPPOSITE BELOW: LAKE GREESON, NEAR MURFREESBORO. BELOW: DEGRAY LAKE, BISMARK. RIGHT: SUNSET, LAKE NORFORK, MOUNTAIN HOME.





MOUNTAIN HARBOR

RESORT & SPA ON LAKE OUACHITA





CELEBRATING 65 YEARS

The families of Harbor invite you to the vacation destination of those who treasure the natural beauty of Arkansas. Come find your sanctuary at Harbor.

- Arkansas' Premier Family Destination
- Area's Largest Full-Service Marina
- Premier Luxury Cottages and Lakeside Lodging
- Lake-View Restaurant
- Turtle Cove Spa
- Pet Friendly



MOUNTAIN HARBOR RESORT & SPA Tri-Pennant Family of Resorts (870) 867-2191 • 1-800-832-2276 MountainHarborResort.com ©

IRON MOUNTAIN

LODGE & MARINA ON DEGRAY LAKE



FAMILY OWNED AND OPERATED FOR MORE THAN 40 YEARS

The Iron Mountain Family welcomes you to find your escape on beautiful DeGray Lake.

- Log-Sided Lake Cottages
- Full-Service Marina
- Trailhead On-Site with Access to Iron Mountain Trail Systems
- RV Sites with Full Hookups
- Pet Friendly



IRON MOUNTAIN LODGE & MARINA Tri-Pennant Family of Resorts (870) 246-4310 Iron-Mountain.com



...WHERE OUR MUSIC, HISTORY, FOOD AND CULTURE ARE UNIQUELY



More than a century's worth of untold stories of our musical legacy, historical contributions to the struggles for freedom, and the brilliance of our people are waiting for discovery! If you're ready to explore stories of a unique lifestyle fueled by bayou culture and the rise of authentic Delta cuisine, you're ready to discover Pine Bluff.

What are you waiting for?

King of the Chitlin' Circuit: Bobby Rush







Ad paid for with a combination of state funds, Pine Bluff A&P Commission funds and Arkansas' Land of Legends Regional Association funds.





ExplorePineBluff.com • 870-534-2121

ARLandofLegends.com • 870-536-8742

THE HUNT FOR Adventure





THIS PAGE: NORFORK LAKE. OPPOSITE: DUCK HUNTING NEAR MCGEHEE.

FISHING

When it comes to fishing in Arkansas, "The Land of Opportunity," a former state motto, remains an apt description. The state's more than 600,000 acres of lakes and 90,000 miles of rivers and streams offer anglers numerous chances to land a trophy or catch a limit from a variety of freshwater species.

To augment those opportunities in what is now touted as "The Natural State," nature gets a helping hand at keeping Arkansas's waters full of fish. The Arkansas Game and Fish Commission operates one of the largest state-owned, warm-water hatchery systems in the world. In addition, three trout hatcheries are also located within the state.

TROUT

Today, more than 1.5 million trout are stocked annually in Arkansas's waters. Arkansas's trout streams and lakes are all located among the **Ozark** and **Ouachita mountains**, which offer four seasons of natural beauty to complement the attraction of the state's trout species. Stream-side resorts and fishing guide services are common along the **White**, the **North Fork** and the **Little Red**.


While Arkansas's trout fisheries grab most of the headlines, the state offers a wide range of fishing opportunities, both in species and environmental settings.

HIS PLACE RESORT + CRANOR'S GUIDE SERVICE = THE BEST WHITE RIVER EXPERIENCE!



We have what YOU need to take Trout Addiction to the Next Level.

LODGING · GUIDES · BOATS · CANOES · KAYAKS



866-435-6535 • HisPlaceResort.net 89 Chamberlain Lane, Cotter, AR



RIVERS & LAKES

Among Arkansas's big-lake fishing, Greers Ferry Lake near Heber Springs ranks high. Corps of Engineers dams on the White, Ouachita, Little Missouri, Caddo and Cossatot rivers have produced almost a dozen large lakes. One of Arkansas's most popular fishing lakes is the state's largest, the 48,300-acre Lake Ouachita.

Millwood Lake, a 29,500-acre reservoir located in southwest Arkansas, has produced many trophy largemouth bass. Beaver, DeGray and Greeson are other sizable reservoirs where the fishing action draws anglers by the score.

Bass, crappie, bream, walleye and catfish are the main species sought in most of the lakes.

Big-river fishing is available on both the Arkansas River, which traverses the state from west to east, creating 50-mile-long Lake Dardanelle in the process, and on the Mississippi River, which forms the state's eastern border. Both rivers and their backwater areas offer excellent angling for a variety of bass and catfish species as well as crappie.

Tournament fishing is popular on **Beaver Lake**, **Lake Dardanelle** and the **Arkansas River**. The **Mississippi** is known for its catfish.

HUNTING IN ARKANSAS

The Natural State has opportunities for hunting small and large game in diverse habitats that include the **Delta** in eastern Arkansas and the **Ozark** and **Ouachita mountains** in northern and western Arkansas.

The hunting season kicks off with dove season, followed by archery deer season and then muzzleloading. Most popular is modern gun season on deer, which starts in November. Duck season starts right after that, and it's pretty much full-bore hunting season until February.

Arkansas also has hunting seasons for elk, alligator and bear. Arkansas once was known as The Bear State.

The variety of hunting is what differentiates Arkansas from other states. While some areas of the United States are known for a certain type of hunting, the beauty of Arkansas is that it pretty much has it all. Plus, it's the duck capital of the world. The state is blessed with a good deer population, estimated at about one million. It has a very liberal bag limit – for example, six deer in some zones.

A handful of animals are open season all year long, but most game is only available to hunt in very specific and regulated seasons. Some seasons even vary by zone, so hunters should always review regulations before planning their hunts.

Arkansas has a lot of public hunting land, national forest, wildlife management areas and federal wildlife refuges that provide some very good hunting opportunities.

LICENSING AND REGULATIONS

The Arkansas Game and Fish Commission (AGFC) prints hard copies of regulation guidebooks that can be picked up at regional AGFC offices and nature centers, as well as some sporting goods stores and outdoor outfitters. **Regulations are also available online at agfc.com.**

Hunters should pick up a guidebook for details on general hunting rules, season dates, tag limits, licenses and where to hunt.

Anglers should check to see what regulations apply to the area they are going to fish since regulations differ across the state regarding size limits and harvest limits for different species. Tackle restrictions also limit anglers to certain types of tackle in certain areas. Throughout the state, there are trout waters with special regulations, such as catch-andrelease areas, where anglers are restricted to using artificial tackle with barbless hooking points only (no bait allowed).

MORE THAN FISHING

Anglers know well that going fishing is frequently about more than the fish.

It can be just as much about watching an osprey plunge feet first into the water and soar away with its prey, experiencing a fiery sunset framed by Delta cypress trees, floating on the clear waters of an Ozark Mountain stream beneath a towering, lichen-covered limestone bluff, or enjoying the turning leaves of autumn reflected in the still waters of a quiet cove.



THIS PAGE: TROUT FISHING ON THE LITTLE RED RIVER NEAR HEBER SPRINGS.

THINK TROUT... Think Stetson's!



All That's Missing Is YOU!

TROUT FISHING White River • Beautiful Cabins • Large Pool Corporate & Large Groups/Meals • Open Year-Round • Winter Discounts

870-453-8066 • Stetsons-Resort.com

Located on the White River • Flippin, Arkansas

HIS PLACE RESORT + CRANOR'S GUIDE SERVICE = THE BEST WHITE RIVER EXPERIENCE!



We have what YOU need to take Trout Addiction to the Next Level.

LODGING · GUIDES · BOATS · CANOES · KAYAKS



866-435-6535 • HisPlaceResort.net 89 Chamberlain Lane, Cotter, AR

WELCOME TO THE CLUB!





EST. 2021

HITE RIVER



FLIPPIN, AR.

SP))

Experience the newly remodeled fly fishing resort on the banks of the White River. Stay, fish and dine with trout lovers at the White River Trout Club. GUIDED TRIPS - BOAT RENTALS - LODGING - POOL

458 Marion County 7004, Flippin • info@whiterivertroutclub.com • WhiteRiverTroutClub.com

REDISCOVER CAMPING

NEW WAYS TO STAY AND PLAY

A/G



n today's world, there comes a time when you just need to "unplug." Camping is a great way to do that.

But not everyone is a hard-core outdoorsy type. Yet, there are ways to experience the natural beauty and serenity of the outdoors in Arkansas without having to go out and buy dedicated camping equipment or even researching what equipment you need.

A perfect start is a camping cabin. You'll find them at several **Arkansas State Park** locations, including ones just opened last year at **Mississippi River State Park**. So what's a camper cabin? It's basically camping without having to use a tent. It's a cost-effective option to renting a full-service cabin. The camper cabins have heat/air, beds, a table, a screened-in porch with seating, along with an outdoor picnic area with a fire ring and table. Linens are not included, so bring your own, but a bathhouse is located near the cabins.

Some will say they love the camping experience — everything except sleeping on the ground. Spending time with family. Cooking meals in a Dutch oven over a crackling fire. Enjoying an evening under the stars, listening to the sounds of nature.

LEFT: CAMPER CABIN, DEVIL'S DEN STATE PARK, WEST FORK. TOP: CAMPER CABIN AT MISSISSIPPI RIVER STATE PARK, MARIANNA. **RIGHT:** SELF CREEK LODGE & MARINA, LAKE GREESON. Watching a sunrise or sunset. Starting the morning with breakfast prepared over a campfire. You can have it all — and a bed!

If you're in need of a getaway without all the stress of packing for a full camping experience, relax! We've got you covered. You can convene with the natural world around you. With a camper cabin, you can have the full adventure — while sleeping on a mattress and without the struggle of setting up a tent!





OTHER FULL-SERVICE CAMPING OPTIONS TO EXPLORE.

Camper cabins are just one choice for a stress-free camping adventure. Arkansas also has a plethora of cabins located throughout the state that come with everything you need. But bring your own friends or family to complete the experience! Check out the full-service options like yurts or stationary RVs available throughout The Natural State. Leave the tent and sleeping bag at home. All these camping options need is you! **Visit www.arkansas.com for more information.**

LEFT: CABIN AT DEVIL'S DEN STATE PARK, WEST FORK. BELOW: YURT AT AUX ARC WILDERNESS CABINS, MARSHALL.



DAY TRIPPERS WANTED for adventure in Southwest Arkansas

MURFREESBORO



Refreshed and ready to go? Hop in your car and head north via US 278 and AR 27. In 40 minutes, you will arrive in Murfreesboro at one of the only public places in the world to dig for diamonds, **Crater of Diamonds State Park**.

Open Daily. Admission: Adults - \$8, Kids 6-12 - \$5; 5 & Under - Free • 209 State Park Rd • Murfreesboro 870-925-4000 • arkansasstateparks.com

STEP WAY BACK IN TIME

278

Now hop in your car, and drive east on Hervey to US 278; then head north for the 10-minute drive to **Historic Washington State Park** in Washington. Be sure you reserve a surrey ride!

Open Daily. Admission: Adults - \$9, Kids 6-12 - \$5; 5 & Under - Free 103 Franklin St. • Washington 870-983-2684 • arkansasstateparks.com

1 LET'S START IN HOPE

Already famous for delicious **watermelons**, Hope became known around the world when homegrown son Bill Clinton declared at his 1992 Presidential Nomination acceptance speech: "I still believe in a place called Hope." Washington

30

278

Hungry Yet?

You don't have to go far! Just walk on over to the park's **Williams' Tavern Restaurant** for a unique lunch in the restored 1832 tavern.

Open Daily for Lunch. 105 SW Carroll St. • Washington • 870-983-2890 arkansas.com/food-drink/williams-tavern-restaurant

ON TO THE DEPOT!

1

32

Start your engine, and head south on Hervey Street into downtown's restored 1912 railroad depot, now home to **Hope Visitor Center & Clinton Museum**. Open Daily. Free Admission. • 100 E. Division St. Hope • 870-722-2580 • hopearkansas.net

HOPE





Right down Hervey Street, less than a half-mile from the depot, is the childhood home of Bill Clinton.

Open Daily. Free Admission. 117 S. Hervey St. • Hope 870-777-4455 clintonchildhoodhomemuseum.com


INFO ON LODGING, RESTAURANTS *** OTHER ATTRACTIONS IN ARKANSAS'S GREAT SOUTHWEST: 800-223-4673 - AGSW.org

This ad was paid for with a combination of state funds and private regional association funds.

REMARKABLE ROOMS

ONE-OF-A-KIND LODGING OPTIONS

A/G





een there, done that? Looking for something completely "out-of-thebox" for your next adventure? There's a great chance that we have something in Arkansas that fits the bill. In The Natural State, you'll find great unique lodging opportunities everything from overnighting in a cave, hanging out amongst the stars in a treehouse or even in a safari cabin surrounded by lions, tigers and bears, oh my! There are plenty of unique lodging options for those who want to do something a little different.

Get away and UP in a treehouse cabin in The Natural State. The thought of a treehouse can be magical: sleeping nestled among the branches, away from the hustle and bustle of "real life." Feeling the cool breeze through the trees, enjoying life above ground. The good news is that Arkansas offers treehouse options that allow you to see the world from a new perspective.

Your first decision will be deciding where you'd like to visit. From the Ozarks to the Ouachitas, and from the Arkansas Delta to the state's Timberlands — treehouse rentals can be found in nearly every part of the state.

THIS PAGE: HOT SPRINGS TREEHOUSES. OPPOSITE TOP: TREEHOUSE COTTAGES, EUREKA SPRINGS. RIGHT: FLAMINGO SPRINGS, PRAIRIE GROVE.



In Southwest Arkansas, a great option is **Hot Springs Treehouses**. They offer seven different treehouses, with several featuring reclaimed wood, antique furniture and salvaged tin as part of the exterior.

Near Pocahontas, Shady River Getaway offers guests a relaxing retreat along the scenic Eleven Point River, offering peace and quiet with as much, or as little, activity as you want. More than three miles of mountain and meadow trails are great for walking, and most are suitable for the electric cart that is supplied with each cottage. The Firefly cottage, also known as the "treehouse," offers relaxation among the oak trees. Watch wildlife from the decks overlooking native habitat. Dine and relax below in the comfortable living/dining/kitchen area. Firefly comes complete with a full kitchen, full bath and gas grill. It has a large soaking tub hidden away in a private nook off the deck.


In Eureka Springs is Treehouse Cottages, offering seven choices of luxury lodging, including wood-burning fireplaces, Jacuzzi tubs, fully equipped kitchens, satellite television with DVD player and private decks. Three are located within the charming burg, and the other four are within a mile or so of downtown.

HERE ARE SOME OTHER IDEAS For unique lodging in Arkansas.

For animal lovers, **Turpentine Creek** Wildlife Refuge in Eureka Springs offers something most places don't – the sound of lions and tigers "talking" to each other during your stay. Turpentine Creek offers a variety of lodging options, ranging from RV and tent spaces to a treehouse, lodge rooms and suites.

Looking for a retro experience? Then **Flamingo Springs** in **Prairie Grove** is for you! It's a 1950s Palm Springs-inspired trailer resort featuring a variety of renovated and themed vintage travel trailers from the 1950s-70s. Permanently anchored in a semi-circle surrounding a pool, these awesome trailers can be rented by the night.

Spend the night in an authentic railroad caboose or a former Texaco Gas Station in Eureka Springs repurposed into a cottage. How about a few nights in a living cave that's become a four-bedroom natural getaway? Maybe overnight in a teepee complete with heat and air and satellite TV. What about The Natural State's version of a hobbit cave? Or even a castle! We have all that and more right here in Arkansas.



WHERE ABBEY ROAD MEETS THE ROCK 'N' ROLL HIGHWAY

LOCATED IN THE NORTHEAST CORNER OF ARKANSAS, A HALF HOUR FROM JONESBORO AND TWO HOURS FROM LITTLE ROCK

With our downtown revitalization in the Grill District and our rich musical heritage, including a stopover by The Beatles, **WALNUT RIDGE** is a one-of-a-kind destination with unique attractions, good eats and fun shops that make us a great stop for an hour, an afternoon or a weekend in the Arkansas Delta.



While downtown, don't miss Trivia at the Ridge, a self-guided walking tour exploring the rich musical history of our town.



SCAN THE QR CODE TO GET STARTED.

TO PLAN A TRIP, VISIT DOWNTOWNWALNUTRIDGE.ORG • (870) 886-6638

This ad is paid for with a combination of state and Ozark Gateway Region funds. Call 1-800-264-0316 for more information or visit ozarkgateway.com.

EAT. SHOP. PLAY. RELAX.
























Paragould

FOR A FULL LIST OF RESTAURANTS, ATTRACTIONS, SHOPPING, AND EVENTS, VISIT THESE WEBSITES...



PromoteParagould.com



DiscoverParagould.org



DowntownParagould.com

Ad paid for with a combination of state and Arkansas Delta Byways Association funds. For more information on our region, visit DeltaByways.com.

HAPPY TRALLS MORE PATHS TO RIDE AND RELAX

hile Coler Mountain Bike Preserve in Bentonville is a mountain biker's paradise, anyone who enjoys a stroll in the great outdoors will love it. If you also like camping, coffee and outdoor beer gardens, you're really in for a treat.

Coler Mountain Bike Preserve is a bike park and trail system offering more than 17 miles for every skill level. Just a fiveminute bike ride from downtown Bentonville, this recreation outlet also connects to more than 250 miles of natural-surface trails in Northwest Arkansas.

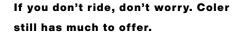
For mountain biking, this unique urban escape is divided into two main areas. Westside is best for beginner and intermediate riders, and Eastside is designed for more advanced or expert bikers. The preserve has flow, cross-country, rock, dual slalom and flyover trails with stone, wood, metal and jump features. The crowning jewel of the preserve is **The Peak One Hub**, which sends riders down one of three trails from the single hub location. Riders choose a trail based on its level of difficulty.



LEFT: COLER MOUNTAIN BIKE PRESERVE HAS A TRAIL FOR EVERY SKILL LEVEL. OPPOSITE TOP: CAMPGROUND AND COMMUNITY FIRE PIT. RIGHT: THE PEAK ONE HUB.







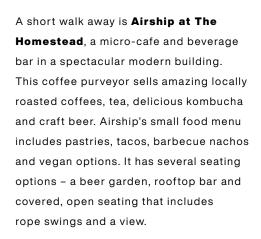
Its camping facility has extra special amenities and a whole lot of curb appeal.

It offers 22 campsites – eight small tent platforms, eight large tent platforms, five Class B camper van parking pads and one ADA-accessible site with adjacent parking. Wooden platforms offer dry setups for tents. Eight hammock stands are dispersed throughout the campground. Adding to the fun is a community fire pit that is stocked with wood at 4 p.m. every evening.

Secure restrooms and hot showers with camper-only access are housed in modern structures that blend in with the surroundings. Plus, there's a camper-only parking lot inside a secured gate. The campground also has a bike wash and repair station and a water bottle refill station.

While the campsites are primitive in that there is no water, sewer, electrical hook-ups or Wi-Fi service, the modern bathhouse coupled with a nearby micro-cafe hardly make folks feel like they're roughing it. In fact, this is where the experience becomes idyllic.





Airship is only accessible by paved trail. Two parking lots are located slightly less than a mile from the cafe, which is wheelchair accessible. **It's open from** 8 a.m. to 5 p.m. every day.

WHEN YOU GO

For a trail map, visit oztrailsnwa.com/ trail-locations/coler-mtb-preserve or email info@peelcompton.org.

Reserve your camping spot at peelcompton.org/coler-mountainbike-preserve/visit.

Note that in the campground, the only cooking permitted is with portable, propane gas grills; no charcoal or wood burning grills are allowed. And, pets are not allowed due to the proximity of the campsites and for camper and mountain biker safety.

Park at either the Coler Mountain Bike Preserve South Gateway on NW 3rd Street or at the Coler Creek Park North Gateway on Peach Orchard Road. (Enter either name into Google Maps.) **OPPOSITE AND BOTTOM:** AIRSHIP AT THE HOMESTEAD. **BELOW:** SHORE LINE SHUTTLE, BENTONVILLE.





BIKING SHUTTLE SERVICES IN ARKANSAS

Both locals and out-of-towners can benefit from taking a shuttle to mountain biking trails. Parking at some of Arkansas's most popular trailheads can be crowded. Shuttle services take the hassle out of the logistics of loading bikes, transporting them and finding a place to park. That's especially helpful to visitors who don't know the area well.


Some services pick you up at your home or hotel. Others will help transport you between trail systems or pick you up at the bottom of a downhill and take you back to the top so you can do it all over again. Shuttles with trail guide service are available as well.


All of these shuttle options are a great way to maximize your riding time and your experience on the trails. Most can be booked online.

Various bike shops offer bike rentals and shuttles as well.

LIST OF SHUTTLE SERVICES:

Adventure Mountain Outfitters, Eureka Springs BOC Downhill Shuttle, Ponca Eureka Springs Parks & Recreation Department, Eureka Springs Mt. Nebo MTB Transit, Mount Nebo Ozark Bike Guides, Northwest Arkansas Shore Line Shuttle, Bentonville Shuttle Hound, Northwest Arkansas Shuttle Ride, Little Rock Slaughter Trail Guides, Northwest Arkansas Ouachita River Haven, Pencil Bluff





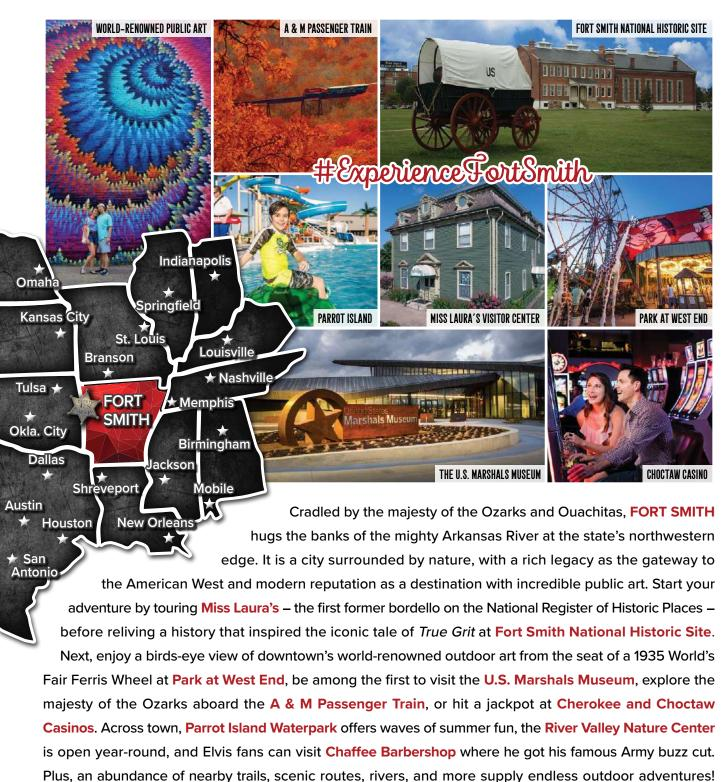


From Fitzgerald Mountain's trails and our professional sporting events to a vibrant downtown scene and kid-friendly Hunt Family Nature Center, Springdale offers unforgettable experiences for visitors of all ages!

ExploreSpringdale.com 800-972-7261 Download our app:



STAR the WESTERN FRONTIER



EXPERIENCEFORTSMITH.COM (f @ExperienceFortSmith 🖻 🎔 P @ExpFortSmith



GOLDEN ANNIVERSARY FOR CRATER OF DIAMONDS STATE PARK

C rater of Diamonds State Park is celebrating its 50th anniversary this year as Arkansas's 27th state park. This landmark destination in Murfreesboro is well-known for the steady number of diamonds that are found by visitors to the park. When a big one is found, it usually makes national and international news.

This state park is the only diamond mine in the United States where the public can search for real diamonds in their original volcanic source. On top of this, visitors can keep any rock, mineral or diamond they find while digging the park's expansive 37-acre plowed field.

At Crater, you can learn about the fascinating geology of the park, which encompasses an eroded diamond-bearing volcanic pipe. You can also learn about the history and stories tied to the discovery of diamonds in the area. Numerous displays around the park help tell this tale, starting with John Wesley Huddleston, who first discovered diamonds in the area on his 160-acre farm in 1906. His neighbor, Millard Mauney, also owned several diamond-bearing acres to the north of Huddleston's property.



arkansas.com 69



History abounds in and around the town of **Murfreesboro**. You can still see the two-story log cabin structure that Mauney called home as you drive towards Crater of Diamonds State Park. Another historical marker on the south central bounds of the diamond field marks the spot where Huddleston found the first diamonds that would change the area forevermore.

Along with diamonds, there are other rocks and minerals found onsite including quartz, jasper, mica and more. The park also has trails you can hike, including the 1.2-mile **Prospector Trail** and the 1.2-mile **Little Missouri River Trail**, half of which is paved and is known as the longest wheelchairaccessible trail in Southwest Arkansas. The park also has camping and RV options, a seasonal water park, interpretive programs, an informative visitor center and more. While at the park, you can also learn about the people who have found landmark diamonds there. Shirley Strawn, who is from Murfreesboro, found the famous Strawn-Wagner diamond there in 1990. It was later cut and went on to receive a perfect grade rating of "Triple Zero," the highest rating a diamond can achieve. Other famous finds include the Amarillo Starlight, a 16.37-carat white gem found in 1975 that still holds reign as the biggest diamond found by a park visitor since Crater of Diamonds became a state park. The grounds also still hold title to another legendary find: the largest diamond ever unearthed in the U.S., the 40.23-carat Uncle Sam, found here in the early 1920s. On average, park staff register around one to two diamond finds a day. Crater of Diamonds State Park is located at 209 State Park Road. 🌆

OPPOSITE: A GROUP OF PROSPECTORS INSPECTING GRAVEL FOR DIAMONDS IN THE EARLY 1900s. **RIGHT:** HAWKINS VARIETY STORE, MURFREESBORO. **BELOW:** LAKE GREESON, NEAR MURFREESBORO.





VISIT MURFREESBORO

After the family has gotten their fill of prospecting, you can head downtown to **Murfreesboro's Courthouse Square** to shop and grab a bite to eat at spots like the **Hawkins Variety Store**, an old-fashioned store located in a historic structure built in 1909. This variety store has been in business since the early 1940s and is a nice family stop for sandwiches, coffees, ice cream and more.

The Pike County Courthouse,

which is on the National Register of Historic Places and built in an Art Deco style, can also be seen downtown.

Boating, fishing and camping are also popular at nearby **Lake Greeson**. The lake is around 12 miles long and is known for fishing, boating, scuba diving and water sports, so it can be a destination in itself. Recreation areas are located around the lake.

DISCOVER the DIAMOND LAKES REGION

Diamonds and crystals for unearthing, mountain peaks for hiking, five clear lakes for playing, three sparkling rivers for enjoying, IMBA EPIC trails for shredding, a National Park for exploring, historic hotels and cool lake resorts for overnighting.... And all close to the dining, shopping, art and culture of Hot Springs.





This ad is paid for with a combination of state funds and private regional association funds.

MURFREESBORO Home to Crater of Diamonds State Park



DISCOVER OUR HIDDEN GEMS TUCKED AWAY IN THE FOOTHILLS OF THE QUACHITA MOUNTAINS. STAY, PLAY, SHOP AND DINE WITH US!



WISTORIC DOWNTOWN 🖤 WATER SPORTS ON THE CLEAR WATERS OF LAKE GREESON

😯 RA-DO-HA INDIAN YILLAGE: TOUR BURIAL MOUNDS, MUSEUM & HUNT FOR ARROWHEADS

- -

TROUT FISHING ON THE LITTLE MISSOURI 😽 TUN DOWNTOWN SHOPPING







f @rattlercountry

ARKS FOR EASONS S 4 A/G

(



.

0



rkansas has 52 state parks to experience year-round. No matter the season, you'll find a park here to enjoy.

WINTER

TOLTEC MOUNDS ARCHEOLOGICAL STATE PARK


Arkansas's state parks are a great place to learn about the interesting history and culture of Arkansas. Taking in this history can be done year-round including in winter. Among the many options is Toltec Mounds Archeological State Park near Scott, which makes an intriguing stop to learn about Native American culture and the largest earthen mound complex in the state. This site was used as a ceremonial center for around 400 years from 650 AD to 1050 AD. A focal point of this site, and the most noticeable, are the mounds. One is 49 feet tall, which holds the title as the tallest mound in Arkansas. The mounds are located at precise measurements from each other. In this way, they were used as an earthen calendar since the changing position of the sun on the horizon could be marked by the mounds. This was useful for keeping track of planting and ceremonial schedules. Every year, the park holds solstice and equinox celebrations where you can experience these special events on the park grounds.

LEFT AND TOP: TOLTEC MOUNDS ARCHEOLOGICAL STATE PARK, SCOTT. RIGHT: MILLWOOD STATE PARK, ASHDOWN.

SPRING MILLWOOD STATE PARK

Arkansas is known for its prime fishing and bird watching year-round, but spring brings great migration patterns for birds and a lively spawning season for many species of fish. Many state parks in Arkansas, like Millwood State Park, offer wonderful facilities to capitalize on these activities in the spring season. Millwood State Park is nestled on the southwest shore of Millwood Lake, which is located near the small community of Ashdown. Much of the 29,260-acre lake consists of submerged timber and marshes, creating wonderful fish habitats for largemouth bass, crappie and flathead catfish. Millwood Lake is known nationwide as a premier fishing destination, and the lake is home to numerous fishing tournaments throughout the year. During the spring months, Millwood is home to some of the best crappie fishing in Arkansas. Millwood Lake and the surrounding area are recognized by the Audubon Society as an important bird area, making it a premier birdwatching destination during the spring and fall migration patterns. 🔿






SUMMER LAKE CHICOT STATE PARK

Many of Arkansas's state parks are located near or on lakes, including Lake Chicot State Park in Lake Village. Lakes are a perfect summer solution, and the largest oxbow lake in North America can be found at this state park. This park offers especially great year-round birding opportunities due to its location in the Mississippi Flyway. The Great River Road All-American Road travels some of the lake's shoreline. Also available in the park are lake and levee tours, a marina with boat rentals, a seasonal swimming pool and more.

ABOVE: LAKE CHICOT STATE PARK, LAKE VILLAGE. **RIGHT:** MOUNT NEBO STATE PARK, DARDANELLE.

FALL mount nebo state park

Many state parks offer epic views, worldclass biking and hiking terrain, beautiful cabins to stay in and more. These are great to enjoy year-round, including fall. Among the spots to do so is Mount Nebo State Park near Dardanelle. This state park can be found atop 1,350-foot Mount Nebo. The 1930s-era Civilian Conservation Corps built many of the rustic-style cabins you can stay in while here. Mount Nebo State Park has 14 miles of hiking trails and is home to 25 miles of the Monument Trail system, which has plenty of mountain biking and hiking terrain to take on. The drive up Highway 155 is a beautiful venture, but please note that campers or RVs longer than 24 feet are not recommended.



SubstantArts & Historic
SitesSubstantUnique
AttractionsSubstantUnique
AttractionsDelectable
DiningSouthern
Hospitality

ENJOY FAMILY ENTERTAINMENT AT EAST ARKANSAS COMMUNITY COLLEGE FINE ARTS CENTER



EXPERIENCE OUTDOOR RECREATION AT VILLAGE CREEK STATE PARK ONLY 15 MINUTES AWAY





TEMPT YOUR TASTE BUDS

OFFERING 800+ HOTEL ROOMS AND 30+ RESTAURANTS

Forrest City Area Chamber of Commerce Forrest City Advertising & Promotion Commission 203 N. Izard • Forrest City, AR 72335 • 870-633-1651 • ForrestCityChamber.com


Ad paid for in part with promotional funding from the Forrest City Advertising & Promotion Commission and with a combination of state and Arkansas Delta Byways Association funds. For more information on our region, visit DeltaByways.com.


OUR ENDURING HISTORY

PRESERVING AND LEARNING FROM OUR HERITAGE



istory is more than words in a book. You can explore the history of Arkansas and its impact on the world at historic sites and attractions across the state. You'll find sites dedicated to Arkansas's role in the country's enduring vow for freedom for all citizens, as well as sites showcasing the state's involvement in world history.





The African American struggle for equality is detailed at museums and historically significant sites throughout the state. **Freedom Park** in **Helena-West Helena** is situated on the location of a former contraband camp. The park is dedicated to interpreting the African American experience before, during and after the Civil War. It features life-sized figures and sculptures, as well as structures representing a plantation house and a refugee dwelling. Freedom Park is the first location in Arkansas designated as a National Underground Railroad Network to Freedom site.

The Mosaic Templars Cultural Center

in **Little Rock** is dedicated to preserving, interpreting and celebrating African American history and culture in Arkansas. The museum features permanent and traveling exhibits highlighting fraternal organizations, African American entrepreneurs and integration.

Making national headlines, the "Little Rock Nine" entered Central High School with a military escort ordered by President Dwight Eisenhower. The Little Rock Central High School

National Historic Site tells the story of the 1957 desegregation crisis and how nine brave students paved the way for those in search of equality and education around the world.

OPPOSITE PAGE: LITTLE ROCK CENTRAL HIGH SCHOOL. LEFT: FREEDOM PARK, HELENA-WEST HELENA.

The **Southern Tenant Farmers Museum** in **Tyronza** offers visitors the opportunity to explore the history of the Southern Tenant Farmers Union, a group formed in 1934 that was fully integrated and also included women in important roles. The museum exhibits focus on the story of tenant farming and sharecropping and the movement to remove abuses from the widely used system. The museum is located in the building that housed H.L. Mitchell's dry cleaners and the service station owned by Clay East, two of the original organizers of the Union.

The MacArthur Museum of Arkansas

Military History, housed in the arsenal where General Douglas MacArthur was born, interprets the state's rich military heritage. The museum preserves the contributions of Arkansas men and women who served in the armed forces. Exhibits feature artifacts, photographs, weapons, documents, uniforms and other military items that vividly portray Arkansas's military history at home and abroad.

Learn more about Arkansas's aviation history at the **Arkansas Air & Military Museum** in **Fayetteville**. With exhibits ranging from the golden age of aviation to the jet age, including Vietnam-era Army helicopters and a Navy carrier fighter, the AAMM is housed in an all-wood hanger that was once an aviator training post during World War II.

The **Wings of Honor Museum** in **Walnut Ridge** interprets the rich history of the WWII Walnut Ridge Army Airfield and traces the history of the Walnut Ridge Army Flying School, one of seven in Arkansas during World War II.



ABOVE: HISTORIC ARKANSAS MUSEUM, LITTLE ROCK. **BELOW:** OLD STATE HOUSE MUSEUM, LITTLE ROCK.

Little Rock, Arkansas's capital city, is home to a variety of museums documenting the history of the state and the life of one of Arkansas's native sons. **Historic Arkansas Museum** offers visitors a glimpse into life during the Territorial period through living history tours and a variety of restored 19th century homes and buildings. The **Old State House Museum**, located in the oldest surviving state capitol west of the Mississippi River, features a variety of permanent and temporary exhibits depicting Arkansas's history as a state. The **William Jefferson Clinton Presidential Center and Park** offers visitors a glance into the life and presidency of one of Arkansas's most famous sons.





Experience the Ozarks and enjoy the beauty of the Boston Mountains through the window of a vintage excursion train. Before boarding, take a free trolley ride through the Main Street Historic District to visit the unique specialty shops, enjoy live music and indulge in fine dining. Be sure to visit the Main Street attractions, including the UAFS Drennen-Scott Historic Site, King Opera House, Crawford County Courthouse, Freedom Park and Veteran's Plaza! Learn more at VanBuren.org.



SHOPPING · DINING · EXCURSION TRAIN





TOP: WORLD CHAMPIONSHIP RUNNING OF THE TUBS, HOT SPRINGS. ABOVE: JOHNSON COUNTY PEACH FESTIVAL, CLARKSVILLE. OPPOSITE PAGE: KING BISCUIT BLUES FESTIVAL, HELENA.

FESTIVALS & Events

rkansas festivals and events come in many forms to celebrate food, music, arts, culture and more. Creating your trip to include a festival that fits your interest or offers general family fun is a great way to enhance your stay in Arkansas.

From fledgling events to long-standing ones, there are numerous events and festivals from which to choose.

LOOKING FOR SOMETHING UNIQUE? Watch participants race a 200-yard course at the annual World Championship Cardboard Boat Races on Greers Ferry Lake in Heber Springs. Head to Clinton to see the National Championship Chuckwagon Races each year. The World Championship Running of the Tubs, that's right, bathtubs on wheels and full of water, is chaotic fun in the spa town of Hot Springs. The World Famous Armadillo Festival is a staple in the community of Hamburg. Little Rock's International Greek Food Festival is the largest ethnic festival in the state. Enjoy the bagpipes and Highland games at the Arkansas Scottish Festival in Batesville. The Territorial Fair at the Historic Arkansas Museum in Little Rock puts Arkansas heritage in perspective.



TRAVELING DURING THE HOLIDAYS? The annual Trail of Holiday Lights consists of numerous cities full of bright, twinkling lights from Thanksgiving through the new year. Father's Day traditions include a car show and swap meet at the Museum of Automobiles on Petit Jean Mountain and Surf the Bay, a water sports and music festival, in Fairfield Bay. The Zombie Crawl in Eureka Springs is sure to make your Halloween unforgettable.

ARE YOU MOVED BY MUSIC? Don't miss the Fayetteville Roots Festival in the college town of Fayetteville, King Biscuit Blues Festival in Helena or the Johnny Cash Heritage Festival in Dyess. Folk, blues, jazz, classical and contemporary artists can be heard at numerous festivals and events in El Dorado, Fort Smith, Hot Springs, Eureka Springs, Rogers, Mountain View and other cities throughout the state.


WANT TO SUPPORT THE ARTS? The Bentonville Film Festival harnesses plenty of star power. Additional film festivals take place in Hot Springs, Little Rock, Eureka Springs, Conway and Fayetteville. Murals galore are found in Fort Smith as part of The Unexpected.

Cross Country Festival in Fayetteville is one of the largest cross country festivals in the nation. Numerous other running events and festivals take place throughout Arkansas, such as the Little Rock Marathon celebrating 20 years in 2022. Fat Tire Festival in Eureka Springs is a longtime favorite for mountain bikers. Cyclo-cross race weekends and tournaments are also becoming a mainstay in Northwest Arkansas.

FOOD FESTIVALS MORE YOUR STYLE? Fruits are celebrated at the Johnson County Peach Festival in Clarksville and the Tontitown Grape Festival, where you can also find heaps of homemade spaghetti. The grape harvest is also celebrated in Altus and Wiederkehr Village. Other don't-miss, food-related festivals include the Hope Watermelon Festival, Bradley County Pink Tomato Festival in Warren and the Ice Cream Social in Berryville.

LIKE FLORA AND FAUNA? Check out the Magnolia Blossom Festival, Arkansas Jonguil Festival in Washington or the Buffalo River Elk Festival in Jasper.

These are just the tip of the iceberg of authentic and fun experiences that await you. To find more festivals and events, visit Arkansas.com. 🐼



A barn in Piggott seems an unlikely writer's retreat, but it is here that literary giant Ernest Hemingway penned portions of some of his most famous works, including A Farewell to Arms. During his marriage to Pauline Pfeiffer, from 1927 to 1940, Hemingway was a frequent visitor to her family home in Piggott, and the Pfeiffers converted their barn for his use.

The Pfeiffer home and adjacent Hemingway barn studio have been restored and furnished as they were during the Hemingways' visits.

and the second second

Hemingway.AState.edu

1021 West Cherry Street, Piggott, AR 72454 Telephone: 870-598-3487 Tours on the hour Monday-Friday, 9 a.m.-3 p.m.; Saturday, 1-3 p.m.

和"别人""快速"并4





A FAREWELL







Diggode Where You're Not Just "A Face in the Crowd"


Piggott is a unique destination along the Crowley's Ridge Parkway National Scenic Byway with history, culture, outdoor activities and family fun.

Walk the murals for photo ops in our postcard town square, where local shopping and dining options are also available.

Plan a visit to Pumpkin Hollow to pick pumpkins and enjoy all the fall activities. Then join us for Christmas at the Hollow for live trees, a visit from Santa and a train ride through the Christmas Wonderland Light Show.

Visit Heritage Park for fishing lake, picnic areas, playgrounds and walking trails. Take to the nearby hiking trails for more adventure.

Immerse yourself in culture and art at the Karl and Matilda Pfeiffer Museum, featuring a historical home, native botanical gardens, world-class mineral collection and a Native American artifact collection.






PLAN YOUR TRIP ONLINE:

PumpkinHollow.com · CityOfPiggott.com · PiggottChamberOfCommerce.com · PfeifferFoundation.com

Get off the beaten path and explore the 15-county region of Arkansas Delta Byways. Add to your adventure by focusing on a specific theme or interest to make each trip an opportunity for new discoveries. Scan the QR code to get started on your next adventure!







Embrace the Richness of Soil & Soul in the gateway to the Arkansas Delta

Whether exploring the Delta Gateway Museum, catching a show at The Ritz, viewing the Blytheville Air Force Base Exhibition, shopping our historic downtown, visiting species of waterfowl at Big Lake National Wildlife Refuge, catching a photo op at our renowned art deco bus station or enjoying our delightful restaurants and award-winning hotels, you'll find **authenticity** here – a place to discover the sociability only genuine Southern hospitality can offer.

Plan your own Blytheville experience. VISIT MISSISSIPPICOUNTYCHAMBER.COM TO LEARN MORE.

Ad paid for in part by the Blytheville City Advertising Tourism & Promotion Commission.

Ad paid for in part with a combination of state and Arkansas Delta Byways Association funds.

£ 5

perience Our Soil

EXPLORE AIR FORCE HISTORY

See artifacts and other memorabilia from the historic Blytheville Air Force Base in a new museum housed in a 6,000-square-foot building that last served as the headquarters for the 340th Bombardment Squadron, a B-52 Bomber unit. The exhibition features rooms focused on the base's original service as an Army Airfield during World War II, the Strategic Air Command, a major command of the U.S. Air Force during the Cold War, and a special area honoring and remembering heroes, including crews of the fallen Linebacker II and Hulk 46, lost in Vietnam and Operation Desert Storm, respectively.

Open Fridays & Saturdays, 10 a.m. - 4 p.m. 4701 Memorial Drive • Blytheville • 870.532.2100

This exhibition is part of the larger National Cold War Center, currently in development, and will continue and expand as it records the important history of the base.

THE NATIONAL COLD WAR CENTER

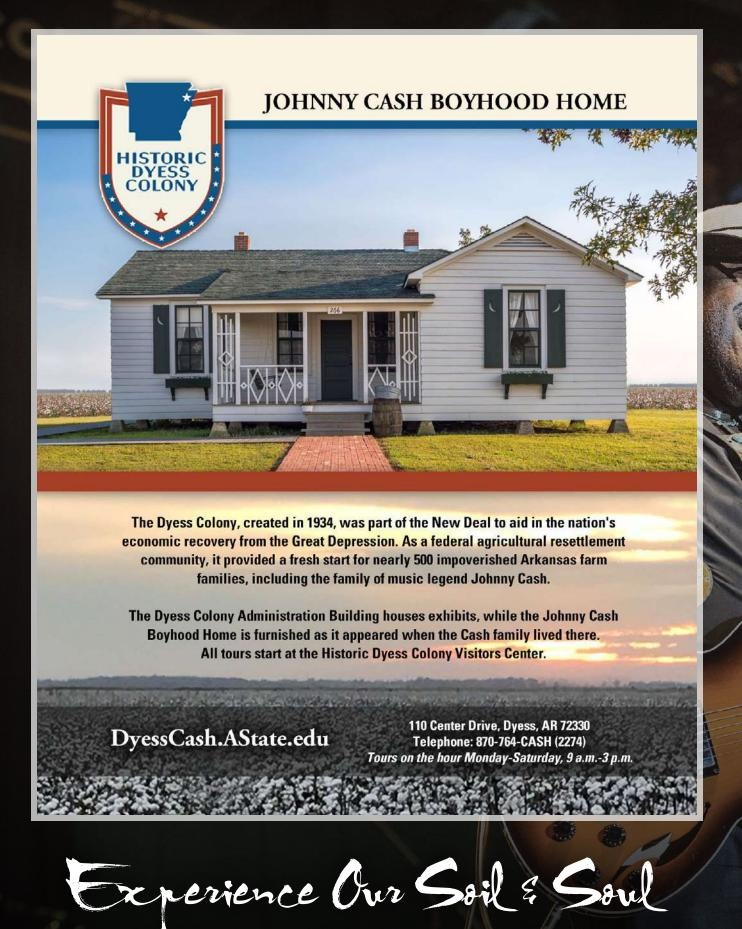
Visit NationalColdWarCenter.com to learn more about both projects or MississippiCountyChamber.com to plan your trip.



Ad paid for in part by the Blytheville City Advertising Tourism & Promotion Commission.

Arkansas's history begins in the Delta. From the Louisiana Purchase to the Cold War, natural and cultural heritage is interpreted through museums, state parks, landmarks and memorials. Get a look at the Delta's roots along genealogy and heritage trails and at some of the state's oldest cemeteries and burial sites.





Come enjoy life on the Mississippi River in historic Osceola, located just an hour north of Memphis, TN.



...access to fun outdoor activities such as fishing, hunting, and access to the Mississippi River... With a rich heritage of music, literature, Civil War history, and agriculture...





...and a collection of unique restaurants and shops, there's something for everyone to enjoy!

For upcoming events and more area information, visit OsceolaSMCChamber.com f C 0 /OSMCChamber

Plan Your Visit!

Join us throughout the year for these events and sights to see.

January - March

Main Street Osceola Crawfish Festival

April - June

Osceola Heritage MusicFest

Cotton Blossoms Bloom

MSO Arts on the Square and Farmers Market

July - September

Osceola Parks & Rec. Fireworks Display MSO Arts on the Square

Cotton Bolls Open

Ictober - December

SMC Relay for Life Car Show and Fall Festival

Christmas Parades

For dates and full info, visit OsceolaSMCChamber.com/events

The music of the Arkansas Delta is the music of America. Follow the Arkansas Delta Music Trail: Sounds from the Soil & Soul to explore the museums, markers and memorials that keep the Delta rhythms alive.





WHEN YOU'RE READY TO ROAM, Wilson is where.

Wilson, Arkansas is a town where European romance meets southern hospitality. With love for learning, culinary arts, regional culture, and community deep inside its roots, the city has become a bustling hub for folks near and far looking to experience something out of the ordinary. Recently named as one of the South's Best Small Towns by Southern Living, the newly revitalized Wilson, Arkansas combines its rich agrarian history and everpresent southern character for an experience unlike any other in the region. Plan your trip at WilsonArkansas.com

> Wilson ARKANSA



45 MINUTES FROM MEMPHIS

WILSONARKANSAS.COM





Ad paid for in part with a combination of state and Arkansas Delta Byways Association funds.

perience Our Soil & Soul

Wilson is where perfect pairings happen.

The Wilson Café and Tavern is the town's favorite local spot to dine and convene. The Wilson Café is open for lunch, dinner, and weekend brunch. Serving inspired southern dishes, classics, and a few items with a twist, the café is sure to create an unforgettable dining experience regardless of what time of day you stop in.

K CAND D



ALL AND THE ALL AND A DESCRIPTION OF THE PLANT.



The Marketplace showcases local artisans and provides them an avenue to sell their homemade items, including clothes, jewelry, and crafts. The Grange marketplace will entice you with baked goods, homegrown produce, and meals.





Wilson is where YOU'RE INVITED TO STAY.

Opening in early 2022, The Hotel Louis will offer travelers a chic southern getaway. With refined service, expansive suites, in-room dining and a bar for the weary traveler, the hotel offers an ideal home base for you to explore all that Wilson offers.



We're called Arkansas Delta Byways because we are linked by two National Scenic Byways - Crowley's Ridge Parkway and the Arkansas Great River Road, an All-American Road. Use these routes as primary arteries as you travel throughout the Arkansas Delta.





On a hot summer day in 1934, a group of sharecroppers came together to form the Southern Tenant Farmers Union. The organization made history by involving both black and white farmers, as well as placing women alongside men in leadership positions.

Today their original headquarters -- a dry cleaners and gas station owned by two of the organizers -- serves as a museum dedicated to the sharecropper lifestyle and Depression-era farm labor activities that grew into a national movement.

and a second second

STFM.AState.edu

117 Main Street, Tyronza, AR 72386 Telephone: 870-487-2909 Open Tuesday-Saturday, 9 a.m.-3 p.m.



VIBRANT ART SCENE | LIVE MUSIC | STUNNING PARKS | LOCALLY OWNED BOUTIQUES



Come for a concert at the region's largest stadium and stay to hike or bike the Craighead Forest Park trail. Enjoy our variety of local cuisine options while shopping and visiting art galleries downtown. Learn about Delta history at our museums and then spend the evening at the symphony. Whatever your travel style, you'll be glad you chose Jonesboro. **Visit TourJonesboro.com**







Visit the Sunken Lands in Northeast Arkansas, an area where large tracts of land around the St. Francis River sank during the 1811 New Madrid earthquakes, forming a large overflow swampy area prime for kayaking, boating, hunting and fishing.

Scan this QR code to explore the Sunken Lands Cultural Roadway:



Trumann • Marked Tree • Lepanto • Dyess • Tyronza

Float the Water Trail through a shaded, cypress tree forest • Fish for bass and crappie • Search for bald eagles and ospreys in the winter • Bike the Cultural Roadway to see how the land changes mile by mile • Don't miss the Marked Tree Siphons, which are on the National Register of Historic Places • Visit the original farmhouse movie set used in the Hallmark film "A Painted House," based on a novel by Arkansan John Grisham.

The fertile soil of the Delta is part of our soul. Travelers to the region can discover that elusive mystique for themselves on a drive among the cotton fields, through orchards on the ridge and catfish ponds to the south. Visit our agritourism sites for a more immersive experience.





RAISING SPIRITS IN THE DELTA

Delta Dirt is a family-owned craft distillery located in the richest farmland in the country: The Arkansas Delta. Our goal is to produce the finest handmade and locally inspired vodka, gin, whiskey and liqueurs. What makes us unique in the American distillery industry is that we grow our own produce and grains in the same community where we distill our authentic spirits. We are also committed to giving back and making a positive impact in the community by donating one percent of our sales to local education and community initiatives. In short, Delta Dirt Distillery hopes to "Raise Spirits in the Delta," one bottle at a time.

430 Cherry St. • Helena, AR 72342 • deltadirtdistillery.com



ART & ARCHITECTURE OF ST. MARY CATHOLIC CHURCH

WORLD-CLASS DESIGNERS

St. Mary Church, built 1934-1936, is considered one of the finest examples of an Early Christian Church west of the Mississippi River. Renowned artists did some of their first work here, including architect Charles Eames, painter Charles Quest and stained-glass artist Emil Frei.

> * * * Group & Individual Tours 870-338-4720 or 870-338-7602

123 Columbia St. | Helena, Arkansas



The South's Finest Guest House



Built in 1904, the Edwardian Inn is a true Delta gem located a few short miles from America's legendary Blues Highway 61. All rooms include private bathrooms, AC/heat controls, wi-fi, smart HDTVs and complimentary hot breakfast daily.

Ranked Best Inn and Most Unique B&B in Arkansas

@EdwardianInn O @edwardianinsta 317 Biscoe St., Helena | 870-338-9155 | EdwardianInn.com | info@edwardianinn.com

perience Our Soil & Soul

R&RFORTHE SOUL RIVER & RELAXATION



VISITHELENAAR.COM

ROW & CAMP THE MISSISSIPPI RIVER FLOAT CYPRESS KNOBS AT HORNER NECK EXPLORE ST. FRANCIS NATIONAL FOREST CAMP & SWIM @ MS RIVER STATE PARK HOOK MONSTER CATFISH ON THE RIVER XC MTB THE HIGH ROAD & LOW ROAD





Our 15-county region beckons you to get outside for a new adventure. Float through cypress trees on miles and miles of water trails, pedal gently rolling landscapes, hike our ridges or hook a monster fish from the Big River. Experience the Arkansas Delta in its natural state. ARKANSAS DELTA BYWAYs deltabyways.com



The Lakeport Plantation home, one of Arkansas's premiere historic structures, was built for Lycurgus and Lydia Johnson in 1859. The only remaining Arkansas plantation home on the Mississippi River, it retains many of its original architectural features and finishes.

Exhibits throughout the house tell the stories of the people who lived and worked at Lakeport, including the Johnson family, the enslaved laborers, the tenant farmers, the skilled craftsmen, the professionals who restored the antebellum home, and the Sam Epstein Angel family who donated the property.

The second s

Lakeport.AState.edu

601 Highway 142, Lake Village, AR 71653 Telephone: 870-265-6031 Tours on the hour Monday-Friday, 9 a.m.-3 p.m.



JAPANESE AMERICAN INTERNMENT MUSEUM

The Japanese American Internment Museum in McGehee houses film, photographs, personal artifacts, art and exhibits about the more than 17,000 Japanese Americans relocated to Arkansas during World War II. Also visit nearby Rohwer and Jerome to see monuments and markers that commemorate and narrate the history of both locations as Relocation Centers as well as tell stories of life in the camps.

100 S. RAILROAD ST., MCGEHEE | OPEN TUES. - SAT. 9 A.M. - 4 P.M. ADDITIONAL HOURS/SPECIAL TOURS ARE AVAILABLE BY APPOINTMENT.

Learn more about our city and find lodging and restaurants at *CityofMcGehee.com* or *TheMcGeheeChamber.com*.



You haven't fully experienced our region unless you've sampled our local flavor. Trek to iconic BBQ spots, visit Arkansas's first James Beard winner, sample Delta-raised catfish, enjoy our fine dining fare or go on a hunt for the best blue-plate special. If great food is on your ideal vacation bucket list, take a foodie road trip through the Arkansas Delta.



CENTER CEMETERY

SHARING IT UP COCKTAIL CULTURE IN ARKANSAS

AG





o say that the distillery industry in The Natural State has taken off is a bit of an understatement. In addition to a bustling craft beer scene, Arkansas is now home to some of the most unique smallbatch distilled creations in the country. One of those is the Delta Dirt Distillery.

The Williams family knows sweet potatoes. Now, they also know sweet potato vodka. Harvey and Donna Williams, co-founders of Delta Dirt in Historic Helena, are turning a multi-generation family farm into a source for some of the more novel spirits being produced in the region today.

The 86-acre farm, still managed by Harvey's brother and father, supplies the sweet potatoes. Their son, master distiller Thomas Williams, provides the innovation. Thomas went to school to learn the craft and now uses that knowledge day in and day out as he brews up Delta Dirt's signature vodka and works toward unveiling their own gin and bourbon soon.

THIS PAGE AND FAR RIGHT: DELTA DIRT DISTILLERY, HISTORIC HELENA. OPPOSITE TOP: CRYSTAL RIDGE DISTILLERY, HOT SPRINGS. OPPOSITE BELOW: ROCK TOWN DISTILLERY, LITTLE ROCK.



THE PROOF

CORE BREWING AND DISTILLING, Springdale

Arkansas-born brewery producing premium craft beer, the Scarlet Letter Hand Crafted Spiked Seltzer and ready-to-drink 25th State Craft Cocktails.

CRYSTAL RIDGE DISTILLERY, Hot Springs

Tour and taste from a large selection of moonshine, bourbon, whiskey and vodka.

DELTA DIRT DISTILLERY, Historic Helena

Family-run business making craft spirits out of sweet potatoes.

FOX TRAIL DISTILLERY, Rogers

Maker of small-batch spirits and libations produced, aged and bottled on site.

POSTMASTER SPIRITS, Newport

Small distillery known for everchanging menu and fun signature cocktails all located in a historic post office.

ROCK TOWN DISTILLERY, Little Rock

Artisan distillery creating award-winning spirits.







World's only brewery making beer with thermal spring water right here in Hot Springs National Park!

329 CENTRAL AVE! HOT SPRINGS NATIONAL PARK, AR | WWW.SUPERIORBATHHOUSE.COM 😗 🗐



H

WHERE NIGHTLIFE A CITYLIFE MEET PARK LIFE JUST BY CROSSING A STREET

ARKANSAS' #1 VACATION DESTINATION HOT SPRINGS NATIONAL PARK



HOTSPRINGS.ORG

OFF THE BEATEN PATH

SMALL TOWNS WORTH THE TRIP





ABOVE: EIFFEL TOWER, HISTORIC DOWNTOWN PARIS. OPPOSITE PAGE: WHITE'S MERCANTILE, WILSON CAFÉ AND AN ARTIFACT FROM HAMPSON ARCHEOLOGICAL MUSEUM STATE PARK, ALL LOCATED IN WILSON'S TOWN SQUARE. **S** mall towns can be found across The Natural State, and each offers a glimpse into the diverse landscapes and cultures that make up Arkansas.

PARIS, ARKANSAS

The town of **Paris** is set at the base of **Mount Magazine** in the northwest part of the state in Logan County. Paris is probably best known as being the gateway to Mount Magazine, which at 2,753 feet is the highest point in Arkansas and also home to Mount Magazine State Park. While it alone is a wonderful place for recreation, there are numerous other sites to explore while in town.

The historic downtown has plenty to see including antique shops, restaurants, boutiques, many buildings on the National Register of Historic Places and even a 25-foot **Eiffel Tower**.

Subiaco Abbey is located five miles east of Paris on AR 2. The monks of Subiaco Abbey are Benedictines and trace their monastic history back to fifth century Italy. There is a Romanesque-style Abbey Church on site, and handmade peanut brittle and "monk" hot sauce are available for purchase. There is also a craft brewery, **Country Monks Brewing**, on the grounds that is open on Saturdays.





WILSON, ARKANSAS

The Arkansas section of the **Great River Road**, which is part of a National Scenic Byway that runs 3,000 miles from Minnesota to Louisiana, has been designated an "All-American Road" by the Federal Highway Administration. Located on U.S. Highway 61, which is part of this scenic byway, you'll find the town of **Wilson**.

While here, be sure to stop by the **Wilson Café**, where you can enjoy the café's Southern menu, including local produce from the nearby **Wilson Gardens**.

Shopping can also be found at stores located around the quaint, Tudor-inspired town square. Among them is **White's Mercantile**, which is owned by the granddaughter of the legendary performer Hank Williams.

Across the square from the Wilson Café is **Hampson Archeological Museum State Park**. The park has a nationally renowned archeological collection from a Mississippian-era village known as the Upper Nodena Site, a 15-acre palisaded village once located along the Mississippi River in Arkansas from around 1400 to 1650.

DON'T LET THE CALL OF THE OPEN ROAD BECOME A CALL TO 911. BUCKLE UP.

Seat belts save roughly **15,000** lives a year. So remember when you begin your road trip, the most effective thing you can do to protect yourself in a crash is to buckle up.

A reminder from the Arkansas State Police Highway Safety Office.





THE MAIN STREET Arkansas Coffee trail

Cities and towns across Arkansas have great coffee shops to help fuel your explorations. The Main Street Arkansas Coffee Trail is the first ever statewide coffee trail in the state. The trail, which spotlights local small business coffee shops within the Main Street Arkansas network, celebrates the role of the coffee shop in historic downtowns across the state.



SCAN THIS CODE FOR MORE Details on the main street Arkansas coffee trail.



ABOVE: OLD FIRE STATION, NASHVILLE.

NASHVILLE, ARKANSAS

Nashville is a small town in Howard County in Southwest Arkansas. The town stands out for many reasons, including its history. One of the largest dinosaur trackways in the world was discovered a few miles from town. The town was also once a major center for peach trade in the state. Arkansas native and Dillard's founder William Thomas Dillard also opened up the first Dillard's store in town in the 1930s.

The history of the town and county is preserved in many local museums including the 1912 **E.A. Williams Chapel and Museum**. This beautiful museum is located in the historic 1912 Presbyterian Church. The building is on the National Register of Historic Places and stands out for its Victorian Gothic architecture.

If you are on the lookout for more history, you can head to the Old City Hall, the Old Fire Station and the Continental Trailways Bus Station. All are connected to each other in what is known as the Lyons Center Complex and all are under the reins of the Howard County Historical Society. The museums, which are all free to tour, are open Mon.-Thurs. from 9 a.m.-2 p.m., though it is best to always call ahead before making a trip since the staff is volunteer and hours can change. The contact number for the Howard County Historical Society is 870-451-4288.

Also in town is **Nashville City Park**, which has 128 acres of fun to explore including walking trails and more. Attractions such as Crater of Diamonds State Park in Murfreesboro, Historic Washington State Park in Washington and the President William Jefferson Clinton Birthplace Home National Historic Site in Hope are also within driving distance of town.







A TOWN THAT / HITS THE



TAKE OUT EACH "T" FROM STUTTGART AND YOU GET SUGAR.

OUR FRIENDS CALL IT "SUGARTOWN"

HUNTING FOR ADVENTURE? WE'RE THE PERFECT SPOT. FROM OUR VIBRANT DOWNTOWN, ANNUAL EVENTS, STATE-OF-THE-ART VENUES, AND WORLD-CLASS HUNTING, YOU'LL BE SWEET ON US.

SPEND THE WEEKEND. WWW.STUTTGARTARKANSAS.ORG OR CALL 870-673-1602.

AD PAID FOR IN PART BY THE CITY OF STUTTGART A&P COMMISSION AND WITH A COMBINATION OF STATE AND DELTA BYWAYS REGIONAL FUNDS.



MA





GREAT RIVER ROAD



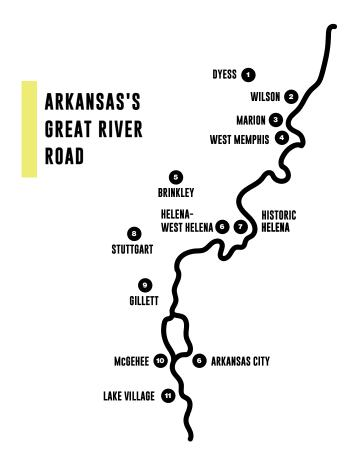
long Arkansas's eastern border is one of the state's three national scenic byways, the Great River Road.

In February 2021, the nearly 400-mile route received the Federal Highway Administration's highest designation of All-American Road. To receive the All-American Road designation, a byway must possess multiple intrinsic qualities that are nationally significant and have one-of-a-kind features that do not exist elsewhere. The road or highway must also be considered a "destination unto itself." That is, the road must provide an exceptional traveling experience that makes a drive along it the primary reason for a trip. These roads are considered the very best of America's National Scenic Byways. Created in 1938, the Great River Road All-American Road runs 3,000 miles from Minnesota to Louisiana and is the longest such designated roadway and one of the oldest.

The Arkansas section of the Great River Road features a wealth of historic sites, museums and attractions along the route. Visitors to Arkansas's first All-American Road can explore the history and culture of the Arkansas Delta and the entire state itself. From the Native Americans who called the area home to the musical legends who were born or raised in the region, travelers can visit sites to learn more about the mighty river and the lives of those who lived along its shores.

LEFT: LOUISIANA PURCHASE STATE PARK, BRINKLEY. RIGHT: DELTA HERITAGE TRAIL STATE PARK BIKE TRAIL, HELENA-WEST HELENA.







DON'T MISS:

1

HISTORIC DYESS COLONY AND JOHNNY CASH BOYHOOD HOME IN DYESS

2

CITY OF WILSON AND HAMPSON ARCHEOLOGICAL MUSEUM STATE PARK

3

SULTANA DISASTER MUSEUM IN MARION

4

BIG RIVER CROSSING IN WEST MEMPHIS

5

LOUISIANA PURCHASE STATE PARK NEAR BRINKLEY

6

DELTA HERITAGE TRAIL STATE PARK NEAR HELENA-WEST HELENA AND IN ARKANSAS CITY

0

HISTORIC HELENA

8

MUSEUM OF THE ARKANSAS GRAND PRAIRIE IN STUTTGART

9

ARKANSAS POST NATIONAL MEMORIAL NEAR GILLETT

10

WWII JAPANESE AMERICAN INTERNMENT MUSEUM IN MCGEHEE

Ű

LAKE CHICOT AND LAKEPORT PLANTATION IN LAKE VILLAGE

@cityofwestmemphis f 💙 🐻 🖸



Whether you're looking for an outdoor place to play, a concert, theater or something else entirely, there's always something fun here. West Memphis is a place to experience sunset to sunrise! From our historical music areas, live greyhound racing to our soft and hard cycling trail that connects you across the Mighty Mississippi River known as the Big River Trail.



RIDE | EAT | PLAY | STAY






visitwestmemphis.com

Ad paid for with a combination of state and Arkansas Delta Byways Association funds. For more information on our region, visit DeltaByways.com.

BW Best Western. Hotels & Resorts



Welcome to Today's Best Western

At every Best Western[®] Hotels & Resorts, you will find a warm welcome, free Wi-Fi and breakfast at most locations.* Come experience the abundant natural beauty, history and culture that Arkansas is known for. With 22 Best Western locations in Arkansas ~ you're bound to find something new where you're headed.





Reserve Today 1.800.237.8483 BestWesternArkansas.com

* Some amenities not available at all locations. Each Best Western[®] branded hotel is independently owned and operated. Best Western and the Best Western marks are service marks or registered service marks of Best Western International, Inc.©2022 Best Western International, Inc. All rights reserved.

ECLIPSING THE ORDINARY

SEE NATURAL WONDERS IN THE NATURAL STATE

A/G



AREA OF TOTAL ECLIPSE

ere's an interesting fact. There are at least two solar eclipses per year somewhere on the Earth, according to Encyclopedia Britannica. On April 8, 2024, Arkansas gets its chance for full darkness during the Great North American Eclipse. Back in 2017, many Americans "rediscovered" eclipses, and scores traveled the country to experience one of nature's amazing spectacles.

But be prepared — it's only going to get better! Arkansas is set to have nearly two-thirds of the state in the path of totality. The path will be nearly double in size and the time of darkness nearly twice as long as the 2017 event.

Make plans for your visit to Arkansas as early as possible. Many hotels and lodging properties aren't equipped to take reservations more than a year in advance, but call to see if individual properties have an "eclipse list."

Decide where you want to experience the once-in-a-lifetime event. The path runs diagonally in The Natural State, beginning in the southwest section near Texarkana and ending in the state's northeast corner.





Discover ARKANSAS

A blend of yesteryear's charm and modern convenience, Russellville is a small city with a big heart. Art galleries, antique markets and enticing eateries populate the historic downtown area as music from local talent fills the air. Land loving outdoor enthusiasts will find gritty adventure in nearby public wild lands and parks. Water enthusiasts can boat, ski and fish on Lake Dardanelle. Russellville sits conveniently at the crossroads of Interstate 40 and scenic Highway 7 with interesting and fun opportunities in every direction.





www.discoverrussellville.org f 🖸 🖗 🖸 479.967.1762

Paid for with a combination of state funds and private regional association funds.



Located in the heart of The Natural State, Conway is the perfect place for an outdoor adventure.

No matter what brings you to Conway, Arkansas, you're bound to discover something else that makes you want to stay. With three colleges, the city of 66,000 is not your ordinary small town. Conway is a growing city – rooted in education – with a thriving downtown, a flourishing arts scene, and awe-inspiring natural beauty. Its visible sense of community will make you feel right at home. Its hidden gems will leave you wanting to explore.


Conway. Full of possibilities.



CONVAY Convention & Visitors Bureau GETSMART

Paid for with a combination of state funds and private Heart of Arkansas association funds

Discover SPRING RIVER Country



Whether you're looking for a waterfront getaway, fall colors and campfires, dark night skies, one-ofa-kind shopping and dining, Southern hospitality or the ultimate fishing spot, Spring River Country's outdoor recreational amenities and historic main streets nestled at the base of the Ozark Mountains make the perfect backdrop for your next adventure, any time of the year.





For more area information call 1-800-264-0316 or find us online at:

DiscoverCherokeeVillage.com

@discovercy

Ad paid for with a combination of Cherokee Village and Hardy Advertising and Promotion Commission taxes, and State of Arkansas and Ozark Gateway Regional Tourism funds.



BING AND IN THE



Situated on the edge of 53,000-acre Table Rock Lake, Holiday Island has the views, amenities and variety of activities to make it the perfect location for a vacation or permanent residence.

With the incredible mountain, lake and valley views, work from home, commute to Northwest Arkansas or retire to our paradise.

- RESORT LIFESTYLE - COMMUNITY GARDEN - BOATING - FISHING - SWIMMING - GOLF - HIKING - CAMPING - TENNIS - PICKLEBALL - MARINA AND BOAT RENTALS - MEETING FACILITIES - HOMES - BUILDING LOTS



5 miles north of Eureka Springs on Hwy. 23 VisitHolidayIsland.com HolidayIsland.us 479-270-1393

ACCESSIBLE Arkansas

dventures in Arkansas come in all forms for all people. Those with accessibility needs have plenty of options for exploring The Natural State. From hiking trails to one of the best caverns in the United States, you'll find a variety of attractions and sites that are accessible.


Blanchard Springs Caverns, considered to be one of the best "living caves" in the country, has the Dripstone Trail that is wheelchair accessible, provided the individual has some assistance. The half-mile-long trail takes visitors through two enormous rooms featuring glistening formations, stalactites, stalagmites and flowstones. Nearby is the Blanchard Spring Trail, a 0.2-mile trail that features a waterfall and is good for all skill levels. Stroll on the paved trail to where Blanchard Springs gushes as a waterfall from the hillside.

In **Hot Springs National Park**, you'll find the Grand Promenade. Named a National Recreation Trail, the promenade is 1/3-mile long and runs alongside Bathhouse Row. The brick-paved trail features benches, native and ornamental plants, game tables, wildlife and the famous springs that gave the town its name and made it famous. The promenade provides wheelchair accessibility via ramps at its south and north ends. Near Greers Ferry Lake, the **Buckeye Nature Trail** is a National Recreation Trail that features a 660-foot, smooth-surface path accessible to wheelchairs. Located downstream from the Greers Ferry Dam, the **Mossy Bluff Trail** meanders along a bluff overlooking the Little Red River and provides picnic tables and two vista points for hikers.

The Upland Trail, located at the Dale Bumpers White River National Wildlife Refuge in St. Charles, is a 1-mile, paved loop trail. The refuge, designated as a Wetland of International Importance, is one of the most important areas for wintering waterfowl in North America, as well as the home to the only population of native black bear in The Natural State.

Many of the 52 **Arkansas State Parks** feature accessible hiking trails as well as barrier-free fishing piers. Cabins and lodges located at the parks also offer accessible options. Located at Petit Jean State Park near Morrilton, Cedar Falls Overlook is a vantage point high above 95-foot Cedar Falls, one of the most photographed waterfalls in Arkansas. A barrier-free walkway with wayside exhibits leads down to the stunning overlook.

IMAGINE THE Stories YOU'LL TELL



Went Kayaking for the first time

Paid for with a combination of state and Greers Ferry Lake/Little Red River Tourism Association funds. Go to VisitGreersFerryLake.com for our free area guide.

GREERS



Caught so many fish!





Explored new shores

An outdoor lover's paradise. Fairfield Bay is a one-of-a-kind family recreation destination on the beautiful 40,000 acre Greers Ferry Lake. Swim and fish the clear water, play championship golf, delve into history, and hike Arkansas' only mountain island trail.

Fairfield Bay 🔶 Visitfairfieldbay.com





These map colors define Arkansas's six destination areas and coordinate with the listing sections in this Arkansas Travel Guide.

UPPER DELTA

The Upper Arkansas Delta is bordered by the Mississippi River. It was once home to American icons Ernest Hemingway and Johnny Cash and still packs plenty of culture. Sports enthusiasts will enjoy golf courses, river fishing, gaming and greyhound racing. Craighead Forest Park offers outdoor recreation, and Jonesboro has dining and shopping galore.

② LOWER DELTA

Incredible blues music and awesome oxbow lakes are just the beginning of the Lower Delta. The area is rich in culture with artists of all types energizing the population and museums that perpetuate our storied history. Sportsmen will appreciate Arkansas's celebrated duck hunting scene. Outdoor enthusiasts can also spot waterfowl and other wildlife at the Delta Rivers Nature Center.

3 CENTRAL

This area of the state is literally and figuratively at the center of it all. Commerce, business, tourism, outdoor activities, upscale and downhome cuisine – it's all here. Visit Little Rock Central High School National Historic Site, where nine students made history in 1957, or explore the life of a leader at the Clinton Presidential Center. See Central Arkansas!

④ SOUTHWEST

Adventure awaits! This area offers diamond lakes, the Ouachita National Forest, natural hot springs and spas, scenic byways, art, history, horse racing and even a chance to dig for diamonds! It's also where former President Bill Clinton was born and raised. Come play in Southwest Arkansas.

5 NORTHWEST

Rivers and wine flow through Northwest Arkansas, and the Ozark Mountains rise high to greet the sun. The Buffalo National River gets its start here in the Ozarks, offering plenty of fishing, floating and other recreational fun. Charming mountain towns dot the area and offer uncommon shopping and dining experiences. Northwest Arkansas is a great time for everyone.

6 NORTH CENTRAL

The diversity of the North Central Arkansas highlands provides endless adventures. Take time to enjoy all the opportunities for outdoor recreation: witness the wonders of underground caverns, cast a line at Bull Shoals Lake, try trout fishing on the White River, enjoy nature on a classic hiking trail or pick up the pace on miles of EPIC mountain bike trails.



Highlighted listings are Arkansas Travel Guide advertisers.

AUGUSTA

AUGUSTA HISTORIC **PRESBYTERIAN CHURCH**

Preserved, pre-Civil War, Gothic Revival church serves as local museum and cultural center. Restored interior highlighted by ornate plaster ceiling and wall art moldings, stained-glass windows, Gothic doors, rich woodwork, original vintage pump organ and pulpit. & 870-347-5656 - 211 N. Third St.

CACHE RIVER WILDLIFE MANAGEMENT AREA

Considered a wetland of international importance and a major wintering ground for waterfowl. Small game, waterfowl and big game hunting; fishing, wildlife observation and photography. Includes 48,415 acres of bottomland forest, associated sloughs and oxbow lakes. & 26320 AR 33 S. • fws.gov/cacheriver

PEEBLES FARM

In summer, farm offers acres of watermelons and cantaloupes. In fall, see pumpkins, gourds, corn stalks and wheat straw. During fall, enjoy a corn maze, hayrides, petting zoo, you-pick pumpkins, sunflowers and cotton, kiddie train, duck races, food concessions and horse and wagon rides. & * 76 Woodruff 249 Rd. - peeblesfarm.com

BLYTHEVILLE

ARKANSAS WELCOME CENTER

Offers information on Arkansas attractions and free Westrock coffee and Wi-Fi. Open 9 a.m. to 5 p.m., seven days a week. & ***** I-55 North = arkansas.com/blytheville/place/

blytheville-welcome-center

BLYTHEVILLE

AIR FORCE BASE EXHIBITION Artifacts and other memorabilia from the historic Blytheville Air Force Base. Includes special area honoring and remembering heroes. 870-532-2100 - 4701 Memorial Dr.

DELTA GATEWAY MUSEUM

Housed in the Art Deco-style Kress Building in Blytheville's downtown historic district, this history and heritage museum introduces broad historical themes for one of the world's most fertile agricultural regions. Temporary and long-term exhibits. 210 W. Main St.

deltagatewaymuseum.weebly.com

FLAG PLAZA AT MEMORIAL PARK

Flags of all 50 states, our nation's capital and the five branches of military at the Arkansas International Airport (formerly Eaker Air Force Base). 870-532-2100 = 4701 Memorial Dr.

HISTORIC BUS DEPOT

Listed on the National Register of Historic Places, one of three Art Deco-style depots still known in existence. Built in 1939, the building houses local tourist information center and headquarters for Main Street Blytheville. 🕭

105 N. 5th St. • mainstreetblytheville.com

RITZ CIVIC THEATER

Local and touring productions are showcased in this renovated movie palace. 🗄 306 W. Main St. • artsmissco.org

CORNING

ARKANSAS WELCOME CENTER

Offers information on Arkansas attractions and free Westrock coffee and Wi-Fi. Open 9 a.m. to 5 p.m., seven days a week. 🗄 🏶 6717 U.S. 67 - arkansas.com/corning/place/

corning-welcome-center

DALTON

RICE-UPSHAW HOUSE

Constructed in 1828 and used as a one-story store/loom house by Reuben Rice, who established a rural trading center in 1812. Structure features an original log partition wall, a rarity in vernacular architecture. Restored to the 1840s era when it was expanded to serve as a family dwelling house. Oldest-standing private dwelling in Arkansas.

Off AR 93 - arkansas.com/dalton/toursexperiences/rice-upshaw-house

WILLIAM LOONEY TAVERN

One of the finest surviving examples of early log building traditions in Arkansas. Constructed in the early 1830s and used as a rural tavern/inn by William Looney. During restoration, it was discovered that the structure was also used for Looney's distilling industry. Until his death in 1846, he produced up to 1,500 gallons of apple brandy yearly. Off AR 93 • arkansas.com/dalton/tours-

experiences/william-looney-tavern

DYESS

HISTORIC DYESS COLONY: JOHNNY CASH BOYHOOD HOME

The home that Cash and his family moved into in 1935 and the Dyess Colony Visitors Center and Administration Building are open to visitors. The home is furnished as it appeared when the Cash family lived there. The Administration Building includes exhibits about the colony and the impact of Dyess on Cash and his music. & 110 Center Dr. - dyesscash.astate.edu

EARLE

CRITTENDEN COUNTY MUSEUM

Restored train depot houses exhibits on cotton farming, early churches and schools. Art displays include the work of nationally known Delta artist Carroll Cloar. 1112 Main St. facebook.com/CCMEarle

FORREST CITY

EACC FINE ARTS CENTER

Performance center on campus of East Arkansas Community College. Seats up to 1.100 for concerts. plays, musicals and special events. Also offers banquet/exhibit hall, kitchen, black box theater and art gallery. & 1700 Newcastle Rd. eacc.edu/eacc-fine-arts-center

LARRY S. BRYANT MULTI-PURPOSE

WELLNESS CENTER/SPORTS COMPLEX Facilities for softball, baseball, basketball, soccer and football. Wellness center for family fitness. 870-633-3667 = 2510 S. Washington St.

ST. FRANCIS COUNTY MUSEUM

Exhibits include fossils, Native American artifacts, war history items and local art. Rotating temporary exhibits. Located inside historic restored home. & 870-261-1744 = 603 N. Front St.

HARRISBURG

LAKE POINSETT STATE PARK

Situated among the scenic rolling hills atop Crowley's Ridge, the largest lake on the ridge offers an enclosed, air-conditioned pavilion, great fishing, camping, picnicking, hiking trails, marina rentals and interpretive programs throughout the year. The lake is in the process of refilling after being drained for repairs. All fishing is catch and release only at this time. All facilities at Lake Poinsett State Park continue to be open. 🗄 🏶 5752 State Park Ln.

arkansasstateparks.com/lakepoinsett



JACKSONPORT

JACKSONPORT STATE PARK

Historic 1872 courthouse museum with unique exhibits that interpret the trade, travel, steamboat transportation and history of the area. The park's two-story visitor center is nearby. Other facilities include a campground, pavilion, playground, picnic area, swim beach, wildflower conservation area, Tunstall Riverwalk Trail and boat ramp access to the White River. 205 Avenue St. arkansasstateparks.com/jacksonport

JONESBORO

ARKANSAS STATE UNIVERSITY MUSEUM The museum features a Mastodon skeleton, prehistoric Native American artifacts, exhibits illustrating early settlement and towns, "Rockabilly! The Northeast Arkansas Story" exhibit and changing hands-on children's exhibits. & 320 University Loop W. • astate.edu/museum

BILL AND ALICE NIX PETTING ZOO

Located on the campus of Arkansas State University. When open, the ASU College of Agriculture offers havrides and horseback riding. 119 N. Caraway Rd. - astate.edu/college/ agriculture-and-technology/outreachprograms/bill-and-alice-nix-petting-zoo

BRADBURY ART MUSEUM

The museum features changing exhibitions of contemporary art in all media with programming that promotes the understanding of art and its significance to society. 201 Olympic Dr. • bradburyartmuseum.org

CRAIGHEAD FOREST PARK

City-owned park with fishing lake, camping, picnic sites and recreational fields. Offers basketball softball, horseshoes, volleyball, disc golf, bike/ running trails, bird watching and playgrounds. & **4** jonesboro.org/197/craighead-forest-park

CROWLEY'S RIDGE NATURE CENTER

The center has topographical models, an animated wildlife diorama, a special-effects movie theater, wildlife exhibits, nature trails, observation tower and more. & 600 E. Lawson Rd. agfc.com/en/explore-outdoors/natureand-education-centers/flwcrnc

DELTA SYMPHONY ORCHESTRA

Concerts performed yearly in the Fowler Center at the Arkansas State University campus, as well as in venues throughout Jonesboro and the region. The only professional symphony in Northeast Arkansas. & deltasymphonyorchestra.org

DOWNTOWN JONESBORO

Features interesting shops, restaurants, art galleries, day spas and events and festivals throughout the year. & downtownjonesboro.com

UPPER DELTA

FIRST NATIONAL BANK ARENA

The sports and entertainment complex hosts everything from basketball to conventions and music concerts. &

217 Olympic Dr. - astateconvo.com

FORUM THEATER

Restored 1926 Jonesboro movie theater serves as a performing arts center for local productions. Home of the Foundation for the Arts, community theater and classes in art and design, dance and drama. 🕭

115 E. Monroe - foajonesboro.org

FOWLER CENTER

Located on the Arkansas State University campus, the Center includes a 975-seat concert hall, drama theater and the Bradbury Art Gallery. The Distinguished Performance Series each year includes musical concerts, theater performances and family friendly performing arts events. & **201 Olympic Dr. - fowler.astate.edu**

LAKE FRIERSON STATE PARK

Popular fishing and day-use facility with limited camping. Park offers a barrier-free fishing pier, boat rentals, climate-controlled pavilion, visitor center, playground and hiking trail. 🕹 🏶 7904 AR 141

arkansasstateparks.com/lakefrierson

LEPANTO

LEPANTO'S "A PAINTED HOUSE"

The original movie set farmhouse used in the Hallmark Hall of Fame production of John Grisham's novel has been reassembled in Lepanto & 870-475-2415 - Greenwood Ave.

MADISON

ST. FRANCIS RIVER BRIDGE

Built in 1933, one of only three Arkansas bridges featuring a central swing span. On the National Register of Historic Places. 870-633-2172 U.S. 70 Over St. Francis River

MANILA

BIG LAKE NATIONAL WILDLIFE REFUGE

Preserves more than 11,000 acres of Delta habitat for wildlife and water conservation. Offers wildlife watching, fishing, nature walks, driving tours, limited small game hunting and eagle sanctuary. 2274 AR 18 - fws.gov/refuge/big_lake

HERMAN DAVIS STATE PARK

A one-acre state park and monument commemorate one of World War I's greatest heroes. 🗄 🏶 ĂR 18 and Baltimore St.

arkansasstateparks.com/hermandavis

MARION

SULTANA DISASTER MUSEUM

Tells the story of the Sultana, America's greatest maritime disaster, which killed nearly 1,800 of the almost 2,400 passengers onboard in April 1865, near Marion on the Mississippi River. & 104 Washington St. sultanadisastermuseum.com

SULTANA HISTORIC MARKER

Marker honoring the April 1865 sinking of the Sultana, America's worst maritime disaster. 870-739-6041 - 14 Military Rd.

MARKED TREE

MARKED TREE DELTA AREA MUSEUM

Behind a late 1800s general store façade, the museum has a replica of a small-town community hospital and an early history gallery that includes Native American pottery from the 13th century and telephone exhibits from the early 1900s. & 870-358-4998 - 308 Frisco St.

MAYNARD

MAYNARD PIONEER MUSEUM

Housed in a century-old log house and outbuildings. Depicts a typical rural home of the late 19th century. A park surrounds the site. AR 328 W. at Spring St. - facebook.com/ maynard-pioneer-park-and-museum

MCCRORY

THE KEN THEATRE

McCrory's restored former movie house now serves as regional performing arts center. 103 E. 2nd St.

facebook.com/the-ken-theatre

NEWPORT

BLUE BRIDGE CENTER FOR THE DELTA ARTS

Celebrates visual arts of the Delta. Hosts exhibits, workshops and more, including the Delta Visual Arts Series and the free Delta Visual Arts Show held each February. 🕭 201 Hazel St.

arkansas.com/newport/entertainmentnightlife/blue-bridge-center-delta-arts

DOWNTOWN ENTERTAINMENT PARK

Park offers an outdoor music venue, a Veteran's Walk, a Public Servant's Walk, fountain and the location for community outdoor events. \pounds newportarcity.org/chamber-of-commerce

IRON MOUNTAIN DEPOT

A 1904 brick-and-stucco building listed on the National Register of Historic Places. Site of the annual Depot Days Festival the last Saturday in September and an exhibit space for the annual Delta Visual Arts Show. 401 Front St. newportarcity.org/chamber-of-commerce

JACKSON COUNTY COURTHOUSE

Listed on the National Register of Historic Places, the courthouse is a late-Victorian brick building with a clock tower topped by Lady Justice. Also a focal point during the Christmas season. &

208 Main St. - newportarcity.org

JACKSON MEMORIAL MUSEUM **OF FUNERAL SERVICE**

Exhibits a horse-drawn hearse and funeral buggy from the 19th century, chapel and other exhibits. 1900 Malcolm Ave.

jacksonsfh.com/Funeral_Services_ Museum 386109.html

ROCK 'N' ROLL HIGHWAY 67 MUSEUM

Museum tells the story of the role Newport and Jackson County played in the early years of Rock 'N' Roll. Housed inside the Newport Economic Development Commission and Newport Area Chamber of Commerce building, which also displays local and regional artists' works year-round. & 201 Hazel St. arkansasrocknrollhighway67museum.com

OSCEOLA

DOWNTOWN OSCEOLA

Contains 41 buildings on the National Register of Historic Places. Unique shops, restaurants, mural and monuments. 🗄 🎃 Main St. - arkansas.com/osceola

MISSISSIPPI COUNTY COURTHOUSE

A 1912 building with a solid copper dome. One of the most photogenic courthouses in Arkansas. Listed on the National Register of Historic Places 200 W. Hale Ave.

MISSISSIPPI COUNTY HISTORICAL MUSEUM

Located in a 1904 building that once housed a dry goods store. Chartered in 1988 to promote, preserve and protect the history of Mississippi County. 209 W. Hale Ave.

facebook.com/mississippi-county-museum

OSCEOLA MUNICIPAL GOLF COURSE

A nine-hole, par-72, 6,370-yard course. Three major tournaments are held annually. The course also features a junior golf program. & 903 S. Country Club Rd. arkansas.com/osceola

OSCEOLA PARKS & RECREATION

Recreational facilities and activities for all ages, including the Osceola Community Center with an indoor walking track, two basketball courts, two racquetball courts, a weight and exercise room, and padded aerobics room. & * arkansas.com/osceola

SANS SOUCI LANDING

Located along the banks of the Mississippi River on Arkansas's section of the Great River Road National Scenic Byway, the park is on the site of the former Sans Souci plantation that was a hospital during the Civil War. Other historical markers are located in the park. Free ramp access to the Mississippi River. 🗄 🏶 End of AR 198 - osceolachamber.net

PARAGOULD

THE COLLINS THEATRE

Opened in October 1925, the Collins, formerly the Capitol Theater, was used for movies, Vaudeville and other productions. Will Rogers once performed on its stage. The world premiere of the classic "The Man Who Came To Dinner" took place on its screen. Currently being used as a venue for live stage productions. & 120 W. Emerson - collinstheatre.com

HISTORIC DOWNTOWN PARAGOULD

The downtown area hosts yearly events and features many shops and restaurants. Main downtown area includes restored Collins Theatre and Greene County 1888 Historic Courthouse. 🕭 🏖

Pruett St. - downtownparagould.com

PARAGOULD COMMUNITY CENTER AND WATER PARK

Offers soccer and baseball fields, indoor basketball and racquetball, fitness area and indoor walking track. The Aquatics Center offers an indoor, heated therapeutic pool and offers an indoor, neated therapeutic poor a competition pool. Outdoor area features a water park and children's play area. **3404 Linwood Dr.**

paragould.org/discover-paragould/ recreation/community-center

PARAGOULD WAR MEMORIAL/ STATUE OF LIBERTY

On the grounds of the historic Greene County Courthouse, the Paragould War Memorial features a replica of the Statue of Liberty. The seven-foot bronze statue has the distinction of being the oldest Statue of Liberty outside the state of New York. 🕭 🍲

320 W. Court St.

arkansas.com/paragould/points-interest/ war-memorialstatue-liberty

Located near the mighty Mississippi River and just 15 minutes from Downtown Memphis, Marion offers all the conveniences of a big city with the comfort of a small town. Enjoy charming boutiques and locally owned businesses, community festivals, the unique Sultana Disaster Museum, plenty of hotels and restaurants to keep you satisfied and comfortable, and nearby casinos and nightlife for those with an adventurous side.

Relax at the many parks and playgrounds. Have fun with friends and family at the golf course, recreational complex and local fishing hole. Or experience the great outdoors at one of the dozen state parks that are within an hour's drive!

Come and discover why people have made this little slice of paradise their weekend getaway and forever home.

marionar.org or 870-739-6041 | f



Ad paid for with a combination of state and Arkansas Delta Byways Association funds. For more information on our region, visit DeltaByways.com.

MARION Rich History & A Bright Future

CLOCKWISE FROM TOP LEFT: The Merry Magnolia Sultana Disaster Museum Marion Performing Arts Center

UPPER DELTA

PARKIN

PARKIN ARCHEOLOGICAL STATE PARK

Preserves the site of a Mississippian Period Native American village, 1000-1550. Offers research station, museum, interpretive center and periodic digs. The Northern Ohio School, a restored African American one-room schoolhouse circa 1910, is located on the park grounds. & 60 AR 184 N. arkansasstateparks.com/parkinarcheological

PIGGOTT

HEMINGWAY-PFEIFFER MUSEUM AND EDUCATIONAL CENTER

Family home of Paul and Mary Pfeiffer, whose daughter Pauline married Ernest Hemingway. The house and Barn Studio where Hemingway wrote portions of "A Farewell to Arms" and many short stories during visits to Piggott are listed on the National Register of Historic Places. Includes exhibits related to his life and museum store. 1021 W. Cherry St. - hemingway.astate.edu

MATILDA & KARL PFEIFFER MUSEUM

Tour includes the main floor of a 1930s Tudor Revival home, specimens from the world-class Matilda Pfeiffer mineral collection and locally collected Native American artifacts. Newly improved 11 acres of grounds feature stunning outdoor art pieces, a beautiful fountain and pond, children's musical playground and picnic area. 1071 Heritage Park Dr. pfeifferfoundation.com

PUMPKIN HOLLOW

For more than 25 years, Pumpkin Hollow has been the home of northeast Arkansas's only pumpkin patch, as well as The Natural State's original corn maze. Features a zipline, hayrides, pony rides and more, as well as the scariest haunted attractions in the tri-state area. 671 CR 336

pumpkinhollow.com horrorinthehollow.com

POCAHONTAS

CAPTURE OF CONFEDERATE GENERAL JEFF THOMPSON SITE MARKER

Perhaps the most significant event of the Civil War in the area was the capture of Confederate General Jeff Thompson at his headquarters in the St. Charles Hotel by Union troops. The monument marks the spot on the Pocahontas town square where Thompson was captured. 🗄 🏶

Bettis & Everett Streets seerandolphcounty.com

CENTURY WALL

A must-see; three walls feature images of the 100 most influential Americans of the 20th century. & * Junction of U.S. 67, AR 115 & AR 90

seerandolphcounty.com

CIVIL WAR MONUMENT Replica of 1870s Civil War monument on the historic Court Square. QR code links visitors to information on the significant events of the Civil War in the area. & ☆ Bettis & Everett Streets seerandolphcounty.com

THE CIVIL WAR RIVER WALK MEMORIAL TRAIL

Located along a paved trail in Overlook Park, the trail features historical markers detailing the significant Civil War history of Randolph County & & Junction of U.S. 67, AR 115 & AR 90

seerandolphcounty.com

DAVIDSONVILLE HISTORIC STATE PARK

Site of Arkansas's first post office, courthouse and land office. Davidsonville faded away close to 15 years after being established in 1815. Park offers camping, lake and river fishing, trails, pavilions, playgrounds and picnic areas. Visitor center features a replica 1820s hunter-trapper flatboat, interactive virtual tour of the historic town and exhibits that explore the history of Davidsonville and life on the Arkansas frontier. 🗄 🏶 8047 AR 166 S.

arkansasstateparks.com/davidsonville

DOWNTOWN PLAYHOUSE

Located in the former Randolph Music Theatre, the Playhouse features several performances each year and serves as a coffee house with live music and community events throughout the year. 302 N. Marr St.

thedowntownplayhouse.com

EDDIE MAE HERRON CENTER

Museum located in a one-room building that served as a church and a school preserves and displays the history and culture of Randolph County's African American community. 1708 Archer St. - herroncenter.org

FRISCO TRAIN DEPOT/ VISITOR INFORMATION CENTER

The train depot was built in 1921. The restored old depot houses the local tourist information and welcome center. &

210 McDonald St. seerandolphcounty.com

HAUNTED POCAHONTAS TOUR

A tour of the most haunted sites in the National Historic District of downtown Pocahontas, including Arkansas's most prolific serial killer, "the Black Widow," gangland killing, the "Mad Butcher of Rice Street," the Civil War's St. Charles Massacre and several more. Available at special community events or by appointment. & seerandolphcounty.com

HISTORIC DOWNTOWN POCAHONTAS

Seventeen blocks designated as a National Historic Commercial District with buildings dating to 1873. One of the best-preserved examples of Victorian-era architecture in Arkansas. Offers unique shopping, art studios and regional cuisine, and includes Arkansas's oldest pharmacy and barbershop.

seerandolphcounty.com

HISTORIC RANDOLPH COUNTY COURTHOUSE

The 1872 Courthouse in the center of the historic court square is considered one of the most significant examples of Victorian Italianate architecture in the region. Visitors can tour the beautifully restored interior rooms and view photographs from Randolph County's history on the walls. Home to the Randolph County Chamber of Commerce. & 107 E. Everett St.

seerandolphcounty.com

THE IMPERIAL DINNER THEATRE

Offers productions throughout the year in state-of-the-art facility; dinner theatre, arts education program and Studio for the Arts. & 1401 AR 304 E.

facebook.com/imperialdinnertheatre

THE POCAHONTAS METEORITE

Meteorite... or is it? You decide! The large stone was found in the Black River bottoms in 1859 by A.H. Keith. It was donated to the city by his family in 1986 in celebration of the Arkansas Sesquicentennial. Located on the Randolph County Courthouse lawn. 🕹 🏖 107 E. Everett St. seerandolphcounty.com

RANDOLPH COUNTY HERITAGE MUSEUM

Museum of local and regional history located on the old court square in the National Historic District. Contains exhibits such as a complete pearl button factory, genealogical and pictorial archives, temporary exhibits and shows in the Museum Annex & 106 E. Everett St. - randolphcomuseum.org

VETERAN'S MEMORIAL

Located on the lawn of the new Randolph County Courthouse. The memorial honors those who gave the ultimate sacrifice for the protection of freedoms while serving their country. & 107 W. Broadway St. - seerandolphcounty.com

POWHATAN

LAKE CHARLES STATE PARK

The 645-acre spring-fed lake offers fishing for bass, crappie, bream and catfish. The park features campsites, RV rentals, Rent-A-Yurt, swim beach, pavilion, playground, picnic sites, interpretive programs and nature trails. & # 3705 AR 25 arkansasstateparks.com/lakecharles

POWHATAN HISTORIC STATE PARK

Home of five restored structures, all in the original locations and on the National Register of Historic Places: the 1888 brick Italianate Courthouse, 1873 Jail, c. 1848 Log House, c. 1888 Commercial Building and 1889 two-room school. & **AR 25** arkansasstateparks.com/powhatancourthouse

RECTOR

RECTOR COMMUNITY MUSEUM

Museum collects and preserves artifacts and information that document the area's heritage. Interpretive exhibits and educational programs also offered & 121 W. 4th St. rectorarkansas.com/museum

ST. FRANCIS

CHALK BLUFF NATURAL AREA AND CHALK BLUFF BATTLEFIELD PARK

The site of several skirmishes during the Civil War. The battle and the town's history are interpreted through plaques placed along a walking trail. The Chalk Bluff Natural Area offers a nature trail loop that begins and ends at the parking area. Visitors will pass through a playground and public-use pavilion before dropping towards the St. Francis River. The trail winds along ridges, over knolls and into forested valleys. Hikers will see many interpretive panels along the way that give the natural and cultural history of the area. Portions of the trail are paved. & **CR 347**

deltabyways.com/things-to-do/chalk-bluffpark-battle-site-and-natural-area

TURRELL

WAPANOCCA NATIONAL WILDLIFE REFUGE

Forested wetlands with 600-acre lake near the Mississippi River with agricultural land, bottomland hardwood forest, early-stage reforested hardwoods, open water and flooded cypress/ willow swamp. Prime wintering area for migratory waterfowl. Bald eagles, great blue herons, great egrets and anhingas also nest on the refuge. 178 Hammond Äve. fws.gov/refuge/wapanocca

TYRONZA

SOUTHERN TENANT FARMERS MUSEUM

First headquarters of the Southern Tenant Farmers Union; focuses on farm labor movement, tenant farming and share-cropping systems. Stories told through historic photographs, artifacts related to tenant farming, oral history, 1930s newsreel footage and interactive exhibits, including interviews with former union leaders. & 117 S. Main St. - stfm.astate.edu

Newport's Downtown Entertainment Series

More than 40 events for all ages ... Free admission!

- Monster Kids' Fest
- Live Concerts
- Family Movie Nights
- Classic Movie Nights
- Delta Arts Festival
- Cultural and Performing Arts Events
- Depot Days Festival
- Community Choir Performances

Events expanding in 2022! Join us April through December in Downtown Newport






Proud Past. Bright Future.

NewportARCity.org • 870-523-3618





Ad paid for in part with a combination of state and Ozark Gateway Region funds. OzarkGateway.com



Within 20 miles of Pocahontas in Randolph County one can see as much or more Arkansas history than anywhere in the state. Start in historic downtown Pocahontas featuring Arkansas's oldest and best architecture. There, explore the **17-block National Historic District** and the **1872 Randolph County Courthouse** at its center. Head out to Dalton for the oldest log dwelling in the state, the **Rice-Upshaw House**. Get outside in Ravenden Springs at the newly designated **Natural Heritage Area, Hall's Creek Canyon** or take the **Five Rivers Challenge** and explore the five rivers that converge in Randolph County. Visit the **Old Frisco Train Depot** at 200 McDonald Street to see the **Transportation & Heritage Museum** and for more information about Pocahontas and Randolph County.

GET YOUR TRIP STARTED ONLINE AT SEERANDOLPHCOUNTY.COM

This ad is paid for with a combination of state and Ozark Gateway Region funds. Call 1-800-264-0316 for more area info.

UPPER DELTA

WHITTON FARMS

Features a variety of heirloom vegetables, cut flowers, native plants and herbs on 11 acres of retired pastureland. Owners pride themselves on the use of organic and sustainable farming methods. Field trips and garden tours available with advance appointments. 5157 W. AR 118 - whittonfarms.com

WALCOTT

CROWLEY'S RIDGE STATE PARK

Atop forested hills, Crowley's Ridge State Park occupies the former homestead of namesake Benjamin Crowley, whose family first settled this area. See Civilian Conservation Corps structures. Enjoy cabins, campgrounds, fishing and swimming lakes, pavilions and trails. & * 2092 AR 168 N.

arkansasstateparks.com/crowleysridge

WALNUT RIDGE

BEATLES PARK

In 1964, the Beatles landed at the Walnut Ridge airport for a nearby vacation spot. Upon their return, most of the town was waiting. The sculpture, "The British Invasion of the Rock 'N' Roll Highway," commemorates the visit. The sculpture is 10 feet tall and 20 feet wide and features life-size silhouettes of The Beatles. 🗄 🏶 110 SW 2nd St.

downtownwalnutridge.org

GUITAR WALK

A 115-foot-long by 40-foot-wide guitar, based on an Epiphone Casino played by John Lennon, honors the musicians that played along the nearby Rock 'N' Roll Highway 67. Features nine plaques dedicated to some of the country's musical Elgends, including Conway Twitty, Johnny Cash, Elvis Presley, Jerry Lee Lewis, Sonny Burgess and Billy Lee Riley. & *

109 SW Front St.

downtownwalnutridge.org

HISTORIC WALNUT RIDGE WALKING TOUR

Downtown Walnut Ridge is reclaiming the town's rich history with a walking tour that takes visitors back in time with a series of plaques, large photographs and detailed descriptions of Walnut Ridge's past. The Walnut Ridge Heritage Walk includes landmark structures of the past and present and presents information about early leaders, merchants and cultural figures. & * Downtown Walnut Ridge downtownwalnutridge.org

RESETTLEMENT VILLAGE/ HISTORIC CLOVER BEND

Oldest present-day community in Lawrence County. Winter home of writer Alice French (aka Octave Thanet). The site offers a chance to experience life on a homestead during the 1930s, when Clover Bend was part of Roosevelt's Farm Resettlement Program. & arkansas.com/clover-bend/points-interest/ clover-bend-resettlement-village-restoration

THE WALNUT RIDGE ARMY FLYING SCHOOL MUSEUM

Located on the grounds of the Walnut Ridge Airport, the museum traces the history of the school, one of seven in Arkansas during World War II. Large collection of "nose art." Also houses war-related books and videos.

70 S. Beacon Rd. - wingsofhonor.org

WALNUT RIDGE DEPOT

Restored 1910 Italianate/Mediterranean-style train station that now serves as the local chamber of commerce and visitor center. & 109 SW Front St. - arkansas.com/walnutridge/attractions-culture/walnut-ridge-depot

WEST MEMPHIS

ARKANSAS WELCOME CENTER

Offers information on Arkansas attractions and free Westrock coffee and Wi-Fi. Open 9 a.m. to 5 p.m., seven days a week. &

704 E. Service Rd. N. - arkansas.com/ west-memphis-welcome-center

BIG RIVER CROSSING

Featuring stunning views of the Mississippi River, the Big River Crossing connects downtown West Memphis to downtown Memphis. The boardwalk is built alongside the historic Harahan Bridge and is the longest public pedestrian bridge along the Mississippi River. & ☆ Bridgeport/Dacus Lake Rd., I-55 Exit 1

bigrivercrossing.com

FALLEN OFFICERS MEMORIAL

Located in Worthington Park, the large-scale sculpture honors fallen peace officers and firefighters who have given their lives in the line of duty

S. Worthington Dr. and N. Missouri St.

KWEM RADIO

Arkansas State University Mid-South operates the internet station that influenced the course of modern music. See the numerous artifacts related to its rich history including a replica of the original KWEM studio when it was located in downtown West Memphis. Inside University Center 2000 W. Broadway - asumidsouth.edu/ my-midsouth/kwem

RIVERSIDE INTERNATIONAL SPEEDWAY

Opened in 1949, the speedway has been in continuous operation, making it the oldest dirt track in Arkansas and one of the oldest in the U.S. & 151 Legion Rd. riversideinternationalspeedway.com

SOUTHLAND CASINO RACING

Since 1956, Southland has been an entertainment destination in Arkansas. In addition to world-class live Greyhound racing, Southland Park offers more than 2,000 gaming machines, as well as great dining options. Southland Casino Racing has begun a \$250-million expansion that will expand gaming offerings to 2,400 gaming machines and as many as 60 live table games. When completed, the new 113,000-square-foot casino complex will feature new and expanded dining options. & 1550 N. Ingram Blvd. - southlandcasino.com

TILDEN RODGERS SPORTS COMPLEX

Sprawling park with many sports and recreation activities like horseshoe pits, 8-acre fishing lake with pier, picnic shelters, play area, volleyball nets, walking track and more. 825 N. Airport Rd. - westmemphisar.gov

WILSON

THE GRANGE AT WILSON GARDENS

The Grange at Wilson Gardens is a unique venue centered on agriculture, culinary arts and special events. Come shop at The Grange Marketplace, open Tuesday through Saturday, 11 a.m.-4 p.m., and explore creations by local artisans, regionally grown produce and plants, and food from The Grange Kitchen. As the epicenter for agriculture in the region, The Grange encourages visitors to stop by the gardens and take a self-guided tour of the grounds, learning the many produce and herb selections grown on-site. 🗄 🏶

15 S. Jefferson St. - wilsongrange.com

HAMPSON ARCHEOLOGICAL MUSEUM STATE PARK

Exhibits the nationally renowned collection of Dr. James K. Hampson from the Nodena site, a 15-acre village. Interprets the lifestyles of the farming-based civilization that lived there from A.D. 1400 to 1650. Artifacts and exhibits share the story of this early aboriginal tribe, who also developed their art, religion and political structure while creating a thriving trading network. & 33 Park Ave.

arkansasstateparks.com/parks/hampsonarcheological-museum-state-park

HISTORIC WILSON

Founded by Robert E. Lee Wilson in 1886, Wilson was once the most important company town in the South. Learn about The Delta School. Shop the town square, especially White's Mercantile, owned and curated by Holly Williams, granddaughter of the legendary Hank Williams, and get inspired by Wilson Café's delectable regional dining. Nearby, Wilson Gardens offers sustainably grown produce and programming for healthy lifestyles. Located on-site, The Grange is available for rent for special events. 🕹 🏶 wilsonarkansas.com

THE HOTEL LOUIS

Nestled in the heart of Wilson's Town Square, this brand-new luxury boutique hotel combines the city's signature Tudor-style architecture and ever-present southern charm for an experience unlike any other in the region. Whether it's sipping on a specialty cocktail at the hotel bar, Birdshot, enjoying the Delta sunset from the rooftop deck, or hosting your company's next meeting, The Hotel Louis invites everyone to come stay awhile in Wilson. 🕭 🏶

1 Park Ave. • thehotellouis.com

THE WILSON CAFÉ AND TAVERN

Serving inspired southern dishes, classics and a few items with a twist, The Wilson Café and Tavern creates memorable dining experiences for the casual diner to the well-traveled connoisseur. Homegrown local produce and herbs combined with homemade baked goods, exemplary cuisine and an unexpected, rustic-industrial atmosphere unite into an extraordinary, delightful experience, & 2 N. Jefferson St. - eatatwilson.com

WYNNE

THE CROSS COUNTY MUSEUM AND ARCHIVES

Museum housed in a 1939 elementary school and features collections relating to the history of Cross County. Archives available for genealogical research. & 711 E. Union Ave. crosscountymuseum.com

THE RIDGES AT VILLAGE CREEK

Andy Dye-designed golf course; features 27 holes located within the rolling terrain of Crowley's Ridge. The challenging course is nestled within the dramatic backdrop of this unique landform's mixed hardwood forest. 4144 AR 284

theridgesatvillagecreek.com

VILLAGE CREEK STATE PARK

Two fishing lakes, modern cabins, campgrounds, visitor center, horse camp with stalls, multi-use trails, golf course and recreation opportunities are the hallmarks of this 7,000-acre park. & * 201 CR 754

arkansasstateparks.com/villagecreek

ARKANSAS CITY

CHOCTAW ISLAND WILDLIFE MANAGEMENT AREA

Area covers 8,300 acres and is an attraction and habitat for wildlife, featuring 9 miles of nature trails and opportunities for bird watching and wildlife viewing. & Off AR 4 agfc.com/en/zone-map/695

DELTA HERITAGE TRAIL STATE PARK TRAILHEAD

Includes a multi-use building designed in the style of historic rail depots, an administrative building, bathhouse facilities and an open pavilion. Site development of the trailhead also includes improved parking, picnic areas and two large tent pads for overnight camping, as well as interpretive wayside panels. 910 DeSoto Ave.

arkansasstateparks.com/deltaheritagetrail

DESHA COUNTY COURTHOUSE

One of the oldest courthouses in the state. Listed on the National Register of Historic Places. 870-877-2426 608 Robert S. Moore Ave.

JOHN H. JOHNSON CULTURAL

AND EDUCATIONAL MUSEUM

Restored childhood home of founder and publisher of Ebony and Jet magazines. Museum tells story of his success. & 870-877-2426 = 606 President St.

BARTON

DELTA HERITAGE TRAIL STATE PARK

Rails-to-trails conversion being developed in phases along the former Union Pacific Railroad right-of-way stretching from near Lexa to Rohwer, with an extension via the Mississippi River levee to Arkansas City. More than 44 miles now completed. & # 5539 U.S. 49

arkansasstateparks.com/deltaheritagetrail

BRINKLEY

CENTRAL DELTA DEPOT MUSEUM AND VISITORS CENTER

Located in a restored 1912 railroad depot on the National Register of Historic Places, the museum contains exhibits on the Louisiana Purchase, area railroads, the ivory-billed woodpecker and more & 870-589-2124 - 100 W. Cypress St.

LOUISIANA PURCHASE STATE PARK

Wooden boardwalk into a headwater swamp leads to a monument marking the starting point of 1815 surveys for the Louisiana Purchase. Interpretive panels explain history and describe park flora and fauna. & **AR 362** arkansasstateparks.com/louisianapurchase

CASSCOE

POTLATCH CONSERVATION EDUCATION CENTER

Located in one of America's largest tracts of bottomland hardwood forest and housed in the historic Lion Oil Company Lodge, the Center is listed on the National Register of Historic Places. 625 Cook's Lake Rd. - agfc.com/en/exploreoutdoors/nature-and-education-centers/pcec

CROSSETT

CROSSETT CENTENNIAL PARK

Located in the heart of town, the park celebrates the Rose Inn, a once prominent structure in Crossett. & * Main Street facebook.com/cityofcrossett

CROSSETT CITY PARK/LUCAS POND

Includes playground equipment, picnic tables and pavilions. Lucas Pond is a 51-acre stocked pond with fishing piers and a paved walking/ biking trail. & * 1141 Parkway Dr. facebook.com/cityofcrossett

FELSENTHAL NATIONAL WILDLIFE REFUGE

Refuge consists of 65,000 acres offers fishing, hunting, hiking trails and wildlife observation. Home to the endangered red-cockaded woodpecker. Exhibits showcase wildlife and Native Americans. 🕁 🏶 5531 U.S. 82 W. • fws.gov/refuge/felsenthal

OLD CROSSETT COMPANY HOUSE

Shotgun mill house recalls Crossett's founding as a company-owned mill town. Tours by appointment. AR 133T - facebook.com/cityofcrossett

WIGGINS CABIN

Oldest structure in Ashley County until a fire in 2002 left only the twin fireplaces. The replica was constructed by hand on the grounds. Junction of AR 133T & Parkway Dr. facebook.com/cityofcrossett

DUMAS

DESHA COUNTY MUSEUM

Ten buildings re-create life in a typical south Arkansas farming community, including an authentic log farmstead, two-story log house with outdoor kitchen, blacksmith shop and more. 264 U.S. 165

facebook.com/deshacounty.org

MAIN STREET DUMAS

Two downtown blocks are designated a National Historic District. Home to restaurants, shops, the Dumas Art Center, a Farmers Market and Billy Free Memorial Park. 🗄 🏶 dumas mainstreet.org

EUDORA

DR. A. G. ANDERSON HOUSE Restored 1901 house with period furnishings houses town's visitor center 870-355-4436 = 185 S. Main St.

FIRST BAPTIST CHURCH OF EUDORA

Listed on the National Register of Historic Places, this church is believed to have organized as early as 1860 as one of the first African American churches in the area.

870-355-4436 • AR 159 S.

J. AUSTIN WHITE CULTURAL CENTER

Home to arts and cultural programs targeting children in grades K-12. & 160 S. Main St. - facebook.com/jawcc

TOMMY MARSHALL CURIOSITY CENTER

An interactive, STEAM-focused children's museum. Exhibits designed with focus on children ages 4-12, though several activities can be enjoyed by a much broader age range. 194 S. Main St. . facebook.com/tommy-

marshall-curiosity-center

GILLETT

ARKANSAS POST MUSEUM STATE PARK

Includes local history artifacts and materials, authentic Delta structures and a plot of restored prairie vegetation. Explore the complex of five exhibit buildings and learn about the life and history of Arkansas's Grand Prairie and Delta. 🗄 🏶 5530 U.S. 165 S. - arkansasstateparks.com/ arkansaspostmuseum



ARKANSAS POST NATIONAL MEMORIAL

National Park Service site commemorates the first European settlement in the lower Mississippi River Valley (1686) and Arkansas's first territorial capital. Visitors center offers film and exhibits. 🕹 🏶 1741 Old Post Rd. • nps.gov/arpo

HAMBURG

ASHLEY COUNTY MUSEUM

Local history exhibits housed in the Victorian 1918 Watson House. Many of the interior decorative elements remain. Available for special events and tours by appointment. 302 N. Cherry St. ashleycountymuseum.com

HELENA-WEST HELENA

ARKANSAS WELCOME CENTER

Offers information on Arkansas attractions and free Westrock coffee and Wi-Fi. Open 9 a.m. to 5 p.m., seven days a week. & * 1007 Martin Luther King Dr.

arkansas.com/helena-west-helena/place/ helenawest-helena-welcome-center

BATTERY C PARK

Sits atop Crowley's Ridge and is one of four Civil War batteries in Helena. The site offers interpretation of the July 4, 1863, Battle of Helena. 🗄 🏶

1298 Yorkshire Dr. - arkansasheritage.com/ delta-cultural-center/about/venues

BETH EL HERITAGE HALL

Built in 1915 to provide a place of worship for the large Jewish population of Helena. Now called Beth El Heritage Hall, it has been restored and is available as a venue for community events. Pecan & Perry streets

arkansasheritage.com/delta-cultural-center/ about/venues

CENTENNIAL BAPTIST CHURCH

National Historic Landmark and only known Arkansas example of an African American church designed by an African American architect. Exterior only. & 398 Columbia St. visithelenaar.com

CHERRY STREET HISTORIC DISTRICT

National Register of Historic Places district encompasses a section of town that was once a thriving river port. The buildings represent a fine collection of late-19th and early-20th-century commercial architectural styles. 🗄 🏶 mainstreethelena.org

CHERRY STREET PAVILION

Outdoor performance stage offers events throughout the year, including the King Biscuit Blues Festival each October. Available for rentals. 告 ✿ 118 Cherry St. ■ arkansasheritage.com/ delta-cultural-center/about/venues

LOWER DELTA

COURT SQUARE PARK

Features interpretive panels and markers telling the story of the community's past, including the Civil War. New marker tells the story of Harold Jenkins, who grew up in Helena and became musical legend Conway Twitty. 🗄 🏖 600 Block, Cherry St. visithelenaar.com

DELTA CULTURAL CENTER

Museum in restored depot and storefront tells the story of Arkansas's Delta along the Mississippi River. Interactive audio exhibits on region's heritage of blues, country, rockabilly and gospel music. & 141 Cherry St., 95 Missouri St.

deltaculturalcenter.com

DELTA DIRT DISTILLERY

Family-owned craft distillery located in the Arkansas Delta, committed to making a positive impact in the community while producing the finest handmade and locally inspired vodka, gin, whiskey and liqueurs. 430 Cherry St.

deltadirtdistillery.com

DELTA HERITAGE TOURS

Cultural and musical tours of Mississippi River town feature an authentic gospel church service, live blues music, sampling of soul food and visits to Helena's historic attractions. Customized tours with advance notice. &

deltaheritagetours.net

THE EDWARDIAN INN

Just a few miles away from the legendary "Crossroads" of America's famous Blues Highway, you can explore the music-rich history of the Delta and stay where former U.S. presidents and governors have vacationed. 317 Biscoe St. - edwardianinn.com

ELAINE MASSACRE MONUMENT

The Elaine Massacre was by far the deadliest racial confrontation in Arkansas history. The September 1919 event stemmed from tense race relations and growing concerns about labor unions. 350 Perrv St.

elainemassacrememorial.org

FORT CURTIS

Reproduction of Union Civil War fort built in August 1862 by Union forces occupying Helena. One of five fortified positions used to repulse a Confederate attack on July 4, 1863. During the Battle of Helena, 4,129 Union soldiers were positioned in and around the fort against 7,646 Confederate troops. 🗄 🏶

350 Columbia St.

arkansasheritage.com/delta-cultural-center/ about/venues

FREEDOM PARK

Five major exhibits exploring the African American experience in Civil War Helena follow the journey of African Americans from fugitive slave to freedom and beyond. First site in Arkansas to be designated on the National Park Service's National Underground Railroad Network to Freedom program. 🗄 🏶 750 S. Biscoe St.

arkansasheritage.com/delta-cultural-center/ about/venues

HELENA MUSEUM OF PHILLIPS COUNTY

Wide array of artifacts ranging from Native Americans to the Civil War and Renaissance art. Oldest purpose-built museum in Arkansas. One of the largest collections of Thomas Edison memorabilia. Rare autographed photo of Helen Keller and first edition, signed book donated by Mark Twain. Established in 1929. & 623 Pecan St.

helenamuseum.com

HELENA RIVER PARK


Picnicking and fishing available in this park on the banks of the Mississippi River. Elevated boardwalk leads to dramatic view of the mighty stream Mark Twain made legendary. Interpretive panels on birding and the history of the river are offered. 🕹 🏖 visithelenaar.com/attractions/helenaon-the-big-river/helena-river-park

HISTORIC DOWNTOWN MURAL

Sea wall mural depicts blues history and early Helena culture. 🗄 🏶 100 Cherry St. visithelenaar.com

HISTORIC HELENA CIVIL WAR INTERPRETATION

Interpretive wayside panels at locations throughout the historic town, including Court Square Park, Helena Museum of Phillips County, Levee Walk, Kelly Courtyard and Phillips County Library. 🗄 🏶 visithelenaar.com/featured-attractions/ civil-war-helena



"KING BISCUIT TIME" RADIO SHOW

Longest-running daily blues radio show in the United States. First aired on Nov. 21, 1941, featuring Sonny Boy Williamson and Robert Lockwood, Jr. Name comes from show sponsor, King Biscuit Flour. Broadcasts live from the Delta Cultural Center weekdays at 12:15 p.m. & 141 Cherry St.

arkansasheritage.com/delta-cultural-center/ news-events/king-biscuit-time

LILY PETER AUDITORIUM

Host to Warfield Concert Series and other cultural events. Located on campus of Phillips Community College.

1000 Campus Rd. - visithelenaar.com

MAGNOLIA CEMETERY

African American cemetery established in the 1850s. The final resting place of William H. Grey, one of the first African Americans elected to the Arkansas General Assembly, along with other Black pioneers. &

Off Springdale Rd. on Wire Rd. visithelenaar.com/attractions/civil-warhelena/magnolia-cemetery

MAPLE HILL CEMETERY AND HELENA CONFEDERATE CEMETERY

Historic cemeteries on Crowley's Ridge. Burial place of three Confederate generals, including Helena resident Gen. Patrick Cleburne. Confederate Cemetery is burial location of many killed at the Battle of Helena. & ♥ 1801 Holly St. • visithelenaar.com

MERCI CAR

One of 49 boxcars filled with gifts sent to the U.S. following WWI from France to show gratitude to American troops. Located on the grounds of the Richard L. Kitchens Post, constructed in 1922 and one of the oldest American Legion buildings in Arkansas. & & 406 Porter St.

visithelenaar.com/venue/american-legionhut-merci-car

PILLOW-THOMPSON HOUSE

One of the South's finest examples of Queen Anne architecture. Authentically furnished Victorian home open for free tours. & **718 Perry St.** pccua.edu/community/pillowthompson-house

QUAPAW CANOE COMPANY

First canoe and kayak rental outfitter located on the lower Mississippi River offers canoe and kayak rentals and guided tours of the Mississippi River, St. Francis River and Buck Island. & & island63.com

ST. MARY CATHOLIC CHURCH

Built in 1934 by Charles Eames, who was best known for designing furniture. Church features stained glass windows by Emil Frye, considered one of the best window designers in the world and often called upon to repair stained glass windows at the Vatican. The sanctuary features a mural by artist Charles Quest, whose work now appears in museums throughout the world. **123 Columbia St.**

visithelenaar.com/attractions/

historic-homes-and-churches/st-maryscatholic-church

THAD KELLY COURTYARD

Pocket park located on Cherry Street is a multi-purpose venue for small events, receptions and picnics. Interpretive panels tell the story of Civil War Helena. & **415 Cherry St.** visithelenaar.com/venue/thad-kelly-courtyard

WARFIELD CONCERTS

Celebrating 54th season in 2022, free concerts, ballet and musical theater events are offered throughout the year. & warfieldconcerts.com



We look forward to seeing you here!

Enjoy outdoor recreation at Mississippi River State Park in the St. Francis National Forest. Walk our picturesque downtown to see murals and other art projects. Savor local flavor at our hometown restaurants, including the James Beard honored Jones BBQ. Or, plan a visit during Autumn on the Square, our premier arts, entertainment and community festival.

870-662-6614 • MariannaRegionalChamber.org

Ad paid for with a combination of state, Marianna A&P Commission and Arkansas Delta Byways Association funds. For more information on our region, visit DeltaByways.com.

JEROME

JEROME RELOCATION CENTER HISTORIC MARKER

Commemorates site of a World War II relocation center for Japanese Americans, housing 8,497 at its peak. After closing, it was used as a German POW camp until the end of the war in Europe. & * 1063 U.S. 165 S.

facebook.com/wwiijapaneseamerican internmentmuseum

JERSEY

MORO BAY STATE PARK

The park offers a marina, camping, hiking, fishing and various interpretive programs throughout the year. Moro Bay offers five two-bedroom, fully furnished cabins for rental. & # 6071 Hwy. 600

arkansasstateparks.com/morobay

LAKE VILLAGE

ARKANSAS WELCOME CENTER

Offers information on Arkansas attractions and free Westrock coffee and Wi-Fi. Open 9 a.m. to 5 p.m., seven days a week. & & 3697 U.S. 65 and U.S. 82 S. arkansas.com/lake-village-welcome-center

JACK R. RHODES LAKE FRONT PARK

Located on scenic Lake Chicot, the park offers a swimming area, walking path, beach volleyball court, small amphitheater, fishing piers, boat ramp and picnic pavilions. & *

lakevillagechamberofcommerce.org

LAKE CHICOT STATE PARK

Arkansas's largest natural lake and the largest oxbow lake in North America. Features cabins, campgrounds, pool, hiking trail, picnic sites, marina, store and visitor center. & # 2542 AR 257

arkansasstateparks.com/lakechicot

LAKEPORT PLANTATION

Last remaining antebellum plantation home on the Mississippi River in Arkansas. Plantation focuses on the people and cultures of the Mississippi River Delta and tells the stories of the house, restoration and people who lived and worked there. & **601 AR 142**

lakeport.astate.edu

LINDBERGH MARKER

Marks area where Col. Charles A. Lindbergh made his first night flight. & & Lakeshore Dr. Iakevillagechamberofcommerce.org

lakevillagechamberofcommerce.org

NEW HOPE MISSIONARY BAPTIST CHURCH

One of the oldest African American churches in Arkansas, founded in 1860 by former slave Jim Kelly. Part of the church cemetery is on the National Register of Historic Places. & # 870-265-5997 • 518 St. Mary's St.

OUR LADY OF THE LAKE CHURCH MUSEUM

Church established in 1866. Museum features photos and documents relating to the Italian immigration to the area, history of the church, historical photographs and letters from Italy to some of Lake Village's earliest settlers. & **870-265-5439**

314 S. Lakeshore Dr.

LOWER DELTA

MARIANNA

MARIANNA/LEE COUNTY MUSEUM

Exhibits include general store, parlor, kitchen, cotton farming, Civil War and World War II artifacts. By appointment only.

67 W. Main St.

facebook.com/mariannaregionalchamber

MISSISSIPPI RIVER STATE PARK

Located within the St. Francis National Forest, the park features campgrounds, day-use areas, swim beaches, group-use areas, boat ramps, hiking trails and scenic views of Crowley's Ridge and the Mississippi River. The park's visitor center features an exhibit gallery interpreting the Delta, Crowley's Ridge and the Mississippi River. 🗄 🏶 2955 ÁR 44

arkansasstateparks.com/mississippiriver

ST. FRANCIS NATIONAL FOREST

At more than 22,000 acres, this is one of the smallest and most diverse forests in the U.S. Known for the variety of plant and animal life, it features a variety of the finest bottomland hardwoods in the country, making it especially beautiful in autumn. Crowley's Ridge Parkway and Great River Road scenic byways run through this forest. 🗄 🏶

2955 AR 44 . fs.usda.gov/osfnf

MCGEHEE

DOWNTOWN MCGEHEE

Offers shops, a restored depot featuring a garden and the World War II Japanese American Internment Museum. Adjacent park is home to a bright red caboose and gazebo. Memorial Park with playground includes water feature, fallen firefighters monument and human sundial. 🗄 🏶 themcgeheechamber.com

WORLD WAR II JAPANESE AMERICAN **INTERNMENT MUSEUM**

Home to "Against Their Will," an exhibit that tells the stories of those confined at the Jerome and Rohwer internment sites. Located inside the McGehee Depot. 🗄

100 S. Railroad St. facebook.com/wwiijapaneseamerican internmentmuseum

MONTICELLO

THE ALLEN HOUSE

A must-stop on any haunted tour. Billed as "The Most Haunted House in America." Private residence. Tours available by appointment. Open without appointment on Halloween. 705 N. Main St. allenhousemonticello.com

CUT-OFF CREEK WILDLIFE MANAGEMENT AREA

Camping sites and an abundance of wildlife. Drew CR 51

agfc.com/en/zone-map/679

DREW COUNTY HISTORICAL MUSEUM

View artifacts and antiques in a home built in 1906. Also see two 1800s log cabins. Tours by appointment. & 404 S. Main St.

facebook.com/drewcountymuseum

LAKE MONTICELLO

A 1,520-acre lake known for trophy bass. Also offers picnic area, boat ramp, bow range and model airplane airport. arkansas.com/fishing-spot/lake-monticello

MONTICELLO NORTH MAIN HISTORIC DISTRICT

Collection of more than 20 houses built around the turn of the 20th century. Features a broad range of Victorian-style homes, one of which is said to be haunted & North Main Street

POMEROY PLANETARIUM

Located in the Turner Neal Museum of Natural History, the planetarium presents a wide variety of programs to groups. Coupled with presentations and weather permitting, telescopes are often set out for viewing astronomical objects. 346 University Dr. • uamont.edu/academics/ math-ns/museum.html

SELMA METHODIST CHURCH

Built in 1874, it was the first property in Drew County listed on the National Register of Historic Places. 870-367-6741 • AR 4

arkansas.com/monticello/attractionsculture/selma-methodist-church

SELMA ROSENWALD SCHOOL

Historic 1924 school for African Americans built using seed money from Julius Rosenwald Fund. Rosenwald, Sears CEO, helped build more than 5,000 schools in 15 southern states, including around 300 in Arkansas. 870-367-6741

Selma-Collins Rd.

SEVEN DEVILS SWAMP NATURAL AREA

Located along Cut-off Creek at the point where the creek flows from the pine-covered hills of the Coastal Plain to the flat lowlands of the Mississippi Alluvial Plain.

East of Monticello, just off AR 35 deltabyways.com/things-to-do/seven-devilsswamp-wildlife-management-area

TURNER NEAL MUSEUM OF NATURAL HISTORY

Museum of natural history of South Arkansas with three collections of big game; houses the Pomerov Planetarium.

346 University Dr. - uamont.edu/academics/ math-ns/museum.html

PARKDALE

OVERFLOW NATIONAL WILDLIFE REFUGE

Hunting area for deer and waterfowl. Also features hiking trails, wildlife observation and photography opportunities. 3858 AR 8 E.

fws.gov/refuge/overflow

PINE BLUFF

ARKANSAS ENTERTAINERS HALL OF FAME

Animatronic Johnny Cash welcomes visitors to exhibits chronicling careers of entertainers with Arkansas roots. & 500 E. 8th Ave. explorepinebluff.com

ARKANSAS RAILROAD MUSEUM

Features Engine 819 and other rolling stock, railroad memorabilia and model trains. 1700 Port Rd.

arkansasrailroadmuseum.org

ARKANSAS RIVER

Offers fishing for largemouth bass and Corps of Engineers recreation areas. 🗄 🏶 arkansas.com/fishing-spot/arkansas-river

ARTS AND SCIENCE CENTER FOR SOUTHEAST ARKANSAS

Exhibits in the visual arts and sciences. Performances throughout the year in 232-seat theater. Free gallery admission. & 701 S. Main St. - asc701.org

CITY PARKS

Numerous city parks located throughout Pine Bluff. 🕹 🌡 explorepinebluff.com

DELTA RIVERS NATURE CENTER

Exhibits and films reveal the history and importance of Arkansas's Delta streams and associated wetlands. Live and preserved wildlife on display as well as 20,000-gallon aquarium, hiking trail for wildlife observation and gift shop. 1400 Black Dog Rd. agfc.com/en/explore-outdoors/nature-

and-education-centers/gmhdrnc

EXPLORE PINE BLUFF

Visitors Information Center for Pine Bluff. Features temporary exhibits. Website provides information about the cultural heritage of Pine Bluff and the surrounding area. 🕭 623 S. Main St.

explorepinebluff.com

HESTAND STADIUM

Home to Southeast Arkansas District Fair, Livestock Show and Rodeo; hosts horse shows, musical concerts, antique car shows, antique fairs and other events throughout year. 870-535-2900 420 N. Blake St.

HISTORIC DOWNTOWN MURALS

More than 10 colorful murals depicting the city's past make downtown Pine Bluff an outdoor art gallery. & **Downtown Pine Bluff** explorepinebluff.com

JEFFERSON COUNTY REGIONAL PARK

Offers softball complex, boat launch, RV hookups, 18-hole golf course, nature trail and amphitheater. & 870-536-0920 - U.S. 65B

LAKE SARACEN SPLASH PAD

One of the most advanced in Arkansas, featuring 78 programmable, high-flow jets and LED lighting. Open Memorial Day through Labor Day. Free and open to the public. & 200 Lake Saracen Dr.

explorepinebluff.com

MARTHA MITCHELL HOME

Tour the childhood home of Martha Mitchell, a controversial figure during Watergate. The house was built in 1887 by Martha's maternal grandparents. 902 W. 4th Ave.

explorepinebluff.com

PINE BLUFF CONVENTION CENTER

Arena, auditorium/theater and the Arkansas Entertainers Hall of Fame. Hosts conventions, concerts and sporting events. & **1** Convention Center Plaza pinebluffconvention.center

PINE BLUFF/JEFFERSON COUNTY HISTORICAL MUSEUM

Glimpse the past of Pine Bluff and Jefferson County, from the earliest settlements to cotton, lumber and rice plantations. The Honors Gallery pays tribute to all those from Jefferson County who served, from the Civil War through Afghanistan. & 201 E. 4th St. facebook.com/pine-bluffjefferson-countyhistorical-museum

SARACEN CASINO RESORT

Offers 2,300 slot machines, 30 table games, poker play, sports book, six restaurants, live entertainment, indoor and outdoor event venues and 300-room hotel tower under construction. 1 Saracen Resort Dr. saracenresort.com

SARACEN LANDING

More than 10,000-square-foot pavilion and concrete fishing pier featuring a fountain that sprays water 40 feet into the air. Home of the Pine Bluff Farmers Market (May-October); on the shores of 500-acre Lake Saracen downtown. 🗄 🏶 200 Lake Saracen Dr. explorepinebluff.com

UNIVERSITY MUSEUM AND CULTURAL CENTER

African American history exhibits include "Keepers of the Spirit," photos, text, artifacts and memorabilia tracing history of the University of Arkansas at Pine Bluff, the state's oldest historically black college. & 1200 N. University Dr. uapb.edu/administration/office of the chancellor/title_iii/university_museum_ cultural center.aspx

UNIVERSITY OF ARKANSAS AT PINE BLUFF FINE ART GALLERY

Rotating exhibits are shown. Part of the Isaac S. Hathaway-John M. Howard Fine Arts Center. & 1200 N. University Dr. facebook.com/uapbartdepartmentofart

ROHWER

ROHWER JAPANESE AMERICAN RELOCATION CENTER

Site of Japanese American internment camp during World War II commemorated in monuments created by camp residents. The National Historic Landmark's exhibits include kiosks and wayside panels, with audio narrated by "Star Trek" actor George Takei, who was interned at the camp with his family. Off AR 1

rohwer.astate.edu

ST. CHARLES

DALE BUMPERS WHITE RIVER NATIONAL WILDLIFE REFUGE VISITORS CENTER

Preserves one of the largest contiguous tracts of bottomland hardwood forests in the Mississippi River Valley. Hunting, fishing, wildlife observation, photography and nature trails, visitor center, interactive exhibits and bookstore. 🗄 🏶 57 S. CC Camp Rd.

fws.gov/refuge/white_river

ST. CHARLES MUSEUM

Civil War artifacts and diorama, wildlife exhibits and items relating to the history of St. Charles. Hours vary. & 870-282-3425 870-282-3704 608 Broadway Ave.

STAR CITY

CANE CREEK STATE PARK

On Cane Creek Lake, the park allows visitors to explore two of the state's distinct natural settings - the West Gulf Coastal Plain and East Arkansas's Delta. Park offers interpretive programs, campsites, picnic sites, gift shop, hiking and biking trail, playground, pavilions, RV rentals, nature exhibits, barrier-free fishing piers, and fishing boat, kayak and bicvcle rentals. 🗄 🏶 50 State Park Rd.

arkansasstateparks.com/canecreek

THE COUNTRY VILLAGE

A collection of restaurants and shops housed in a quaint country village setting. 🗄 870-628-3181 **Knight Haven Circle**





VISITORS OF ALL KINDS CAN FIND PLENTY TO SEE AND DO!

ExploreMonticello.com

Ad paid for with a combination of state and Arkansas Delta Byways Association funds. For more information on our region, visit DeltaByways.com.

STUTTGART

ARTS CENTER OF THE GRAND PRAIRIE

Works by local and regional artists are presented, as well as a performing arts series and educational programs. 180 W. 12th St.

grandprairiearts.com

GRAND PRAIRIE CENTER

State-of-the-art auditorium and conference center on the campus of Phillips Community College of the University of Arkansas. Features a performance arts series. Conference rental space available. 2709 U.S. 165 S.

pccua.edu/community/gpc

MUSEUM OF THE ARKANSAS GRAND PRAIRIE

Tells the story of the people who pioneered Arkansas's emergence as the nation's leading rice state and of the German settlers who gave the town its name. Exhibits include farm equipment, pioneer life, duck hunting and antique musical instruments. See authentic and re-created prairie structures. 921 E. 4th St.

grandprairiemuseum.org

WARREN

BRADLEY COUNTY

HISTORICAL MUSEUM Located in a National Register-listed home built in the 1850s. Tours by appointment. & 200 W. Ash St. = facebook.com/ bradleycountyhistoricalmuseum

BRADLEY COUNTY VETERANS MUSEUM

Museum pays homage to veterans and educates the public about military heritage. & 210 N. Main St. bradleycountyveterans.org

WARREN SPEEDWAY

One of Arkansas's largest go-kart rental facilities. 916 Bradlev 7 S.

facebook.com/warren-arkansas-speedway

WHITE HALL

CRENSHAW SPRINGS WATER PARK

Water park features a lazy river, toddler splash area and slide, diving boards, a rock-climbing wall and more. 🕭 9801 Dollarway Rd.

crenshawsprings.com

WILMOT

LAKE ENTERPRISE Oxbow lake with giant cypress trees and good fishing. Ashley Rd. arkansas.com/fishing-spot/lake-enterprise



BAUXITE

BAUXITE HISTORICAL ASSOCIATION MUSEUM

Colonial-style building represents four decades (1920s-1950s) of mining industry history. Call for hours. **501-557-9858**

6707 Benton Rd.

BENTON

GANN MUSEUM OF SALINE COUNTY

Only known structure in the world built of bauxite. WCA exhibits include Niloak pottery, Quapaw and Caddo Indian artifacts and an area devoted to the aluminum era of Saline County, the Civil War, WWI and WWII.

218 S. Market St. - gannmuseum.com

LA HACIENDA MEXICAN RESTAURANT

A lively atmosphere and fresh ingredients have made this family-owned hangout a local favorite for authentic Mexican food and margaritas. 17401 I-30 Frontage Rd. lahaciendaofbenton.com

RIVERSIDE PARK AND RIVER CENTER

Complex consists of a soccer complex, softball complex, Boys and Girls Club, senior center and trails. The River Center consists of an aquatic center, basketball courts, volleyball courts, indoor track and fitness and aerobics room. 1800 Citizens Dr. bentonar.org/parks-recreation

ROYAL THEATRE Fully restored movie house listed on the National Register of Historic Places; live productions by The Royal Players. 111 S. Market St. • theroyaltheatre.org

SALINE RIVER

Last major undammed stream in the entire Ouachita Mountain range; offers excellent fishing, scenery and backcountry floating.

SHOPPACH HOUSE HISTORIC PARK

Centerpiece of the park is the 1853 Shoppach House, the oldest standing structure in town. **508 N. Main St.**

SPLASH PAD AT TYNDALL PARK

A total of 70 gallons of water per minute pump through the various pipes and fountains during four-minute cycles; for all ages. 🗄 🏶 913 E. Sevier St. bentonar.org/maps/parks

CAROT

ALLMAN/BEVIS SPORTS COMPLEX

Softball complex with fields and batting cage; soccer complex with age-specific fields. 3001 S. 1st St. - cabotparks.com

CABOT ART WALK

Includes large photo-friendly murals and also mini-murals that are painted annually by local artists, all of which are walkable, cabotart.com

CABOT BMX TRACK

A 1,150-foot bicycle motocross track with asphalt turns; sanctioned by USA BMX. 2351 Willie Ray Dr. usabmx.com/tracks/1783

CABOT COMMUNITY POND AND WALKING TRACK

Stocked pond; lighted, paved walking trail wraps the shore; multi-family pavilion with grill, disc golf course, playground and pavilion. 881 Kerr Station Rd. - cabotparks.com

CABOT SPORTSPLEX AND AQUATIC PARK

Sportsplex features baseball fields with a walking track around the perimeter, football fields, dog park and state-of-the-art aquatic facility. & * 1245 Bill Foster Memorial Hwy. cabotparks.com

CAMP NELSON CONFEDERATE CEMETERY

Historic monument to unknown Texas and Arkansas Confederate soldiers; one of a small number of all-Confederate cemeteries in Arkansas; listed on the National Register of Historic Places. Rye Street, one mile NW of AR 321 and AR 319 Junction

CONWAY

ARKANSAS RIVER

Great bass, crappie, catfish and bream fishing; Old Ferry Landing Park, Toad Suck Ferry Pool or Cadron Settlement Park public access areas.

ARKANSAS SHAKESPEARE THEATRE

The Arkansas Shakespeare Theatre (AST) is the only professional Shakespeare Company in the state. AST performs five works each summer throughout the month of July at various locations around Conway and central Arkansas. arkshakes.com

BAUM GALLERY

Educational art museum featuring national and international touring exhibitions, juried student and faculty shows. Located on the campus of the University of Central Arkansas.

201 Donaghey Ave. - uca.edu/art/baum

BEAVERFORK LAKE PARK

Swimming, boating, fishing, boat launch ramp, picnic tables with grills, two pavilions, large accessible fishing dock, sand volleyball courts and baseball field. **b 20 Kinley Dr.** conwayparks.com

CADRON SETTLEMENT PARK

On the National Register of Historic Places, this site on the Arkansas River offers boat launching ramp, picnic areas, a pavilion and more. 6200 AR 319 - conwayparks.com

CITY PARKS

Conway's city parks include indoor recreation facilities, softball and baseball fields, a soccer complex, basketball and racquetball courts, walking and cycling trails, rodeo arena, skate parks, playgrounds and picnic areas. **conwayparks.com**

CONWAY SYMPHONY ORCHESTRA

Professional orchestra performing masterwork and undiscovered musical gems, as well as holiday and children's shows and park concerts. Performances held in Reynolds Performance Hall on the University of Central Arkansas campus. 201 Donaghey Ave. - conwaysymphony.org

DOWNTOWN CONWAY FARMERS AND CRAFTS MARKET

Farmers and crafts market located in Downtown Conway offering a variety of vegetables, baked goods and handmade crafts. Saturdays, May-Oct. **718 Parkway St.**

FAULKNER COUNTY MUSEUM

Preserves the history of Conway and Faulkner County; exhibits include historic and modern crafts, equipment, photographs and more. 801 Locust St. - faulknercountymuseum.org

LAKE CONWAY

The largest lake ever constructed by a state wildlife agency; around 6,700 acres of prime crappie and bass fishing.

PICKLES GAP VILLAGE

A family friendly historic shopping village with unique shops including a handmade fudge factory, an old-fashioned country market with a variety of foods, a plant nursery with beautiful local plants, a vintage market and live music most days. 501-327-8049 = 315 U.S. 65 N.

RED CURTAIN THEATRE

Offers performance opportunities through community theatre, workshops and private instruction. 913 W. Oak St. redcurtaintheatre.com

REYNOLDS PERFORMANCE HALL

State-of-the-art performing arts auditorium is home base for UCA Public Appearances which feature nationally known performers, orchestral concerts, theatrical performances and lectures. Located on the University of Central Arkansas campus. & 223 Beatrice Powell Dr.

uca.edu/publicappearances

SPLASH PADS

Free and open to the public daily during the summer months. **600 5th Ave.** 2310 Robinson Ave. - conwayparks.com

TOAD SUCK PARK

Includes boat ramp, picnic areas, pavilions. playground and campsites; excellent fishing. & # 501-759-2005 - 93 Park Rd.

DES ARC

BAYOU DES ARC

WILDLIFE MANAGEMENT AREA

A 935-acre wildlife management area with 320-acre fishing lake. The hardwood bottomland habitat makes it a popular hunting and birding spot. **AR 11 - agfc.com**

LAKE DES ARC

A 320-acre public Arkansas Game and Fish Commission lake with campsites, some primitive and some with electrical hookups; hunting, fishing, bird watching and accessible fishing pier. & * AR 11 - agfc.com

LOWER WHITE RIVER MUSEUM STATE PARK

Interprets the impact of the lower White River on settlement and commerce during the steamboat era, 1831-1931. & 2009 W. Main St. - arkansasstateparks.com/ lowerwhiterivermuseum

TOM ROE RIVERFRONT MEMORIAL PARK

Public boat ramp provides access to the White River. Also has playground, picnic spaces, pavilion and a paved walking trail. Clairborne and 2nd Sts.

CENTRAL

WHITE RIVER

Accessible for fishing at the Tom Roe Riverfront Memorial Park, a few hundred feet from the end of Main Street.

GREENBRIER

NORTH CADRON CREEK

A favorite central Arkansas float stream features bluffs, pinnacles and caves; upper stretches have whitewater certain times of the year. **U.S. 65 N.**

WOOLLY HOLLOW STATE PARK

Located on 40-acre Lake Bennett. Offers swimming, fishing, boating, camping, interpretive programs, hiking and a 10-mile mountain biking trail. Also on-site is historic Woolly Cabin, the log home of the area's first settlers. & * 82 Woolly Hollow Rd.

arkansasstateparks.com/woollyhollow

HAZEN

MIKE FREEZE WATTENSAW WILDLIFE MANAGEMENT AREA

Includes primitive campsites, retriever trial areas, target archery ranges and concrete launch ramp. Hardwood forests attract deer and waterfowl hunters. Small ponds offer excellent fishing. **agfc.com**

WATTENSAW BAYOU WATER TRAIL

A 7.8-mile Arkansas Water Trail divided into two sections (3.5 miles and 4.3 miles); offers views of watchable wildlife in natural habitats. agfc.com/en/explore-outdoors/wildlifeviewing/water-trails

JACKSONVILLE

ARKANSAS GAME AND FISH FOUNDATION SHOOTING SPORTS COMPLEX This multi-use complex is the largest of its kind in

the state. 2800 Graham Rd. - agff.org

BAYOU METO URBAN CANOE TRAIL

Shaded waterway provides canoeists and kayakers a view not seen from any other location, including large cypress trees, beaver dams and wildlife. Access by ramps at Dupree Park and Reed's Bridge Battlefield Heritage Park

CITY PARKS

Parks with playgrounds, pavilions, sports fields, dog park, lakes, soccer complex and paved walking trail. Indoor recreation facility features fitness equipment, indoor pool, basketball and racquetball courts, banquet rooms, aquatics park and skate park. **Cityofjacksonville.net**

HOLLAND BOTTOMS WILDLIFE MANAGEMENT AREA

Approximately 6,000-acre Arkansas Game and Fish reserve is popular for deer, small game and waterfowl hunting; contains Lake Pickthorne, an excellent bass, crappie and bream fishing impoundment. **agfc.com**

JACKSONVILLE MUSEUM OF MILITARY HISTORY

Explores significant battle and home-front activities including the Civil War Battle of Reed's Bridge, WWI, WWI, the Korean War, Vietnam and the history of the Little Rock Air Force Base & **100 Veterans Cir. - jaxmilitarymuseum.org**

LITTLE ROCK AIR FORCE BASE

World's largest training and maintenance facility for C-130 and C-130J aircraft. Group tours between 15-50 people available with prior request. U.S. 67/167 - littlerock.af.mil

REED'S BRIDGE

BATTLEFIELD HERITAGE PARK

Includes an 1860s-era replica homestead, a walking trail with narrative markers highlighting the 1863 Civil War battlefield site; special events held throughout the year. AR 161 at Bayou Meto Creek

RON NEWPORT RECYCLING EDUCATION PARK

Environmental center with emphasis on materials that can be recycled at home or school; whimsical sculptures made from recycled materials, education stations and more. &

1300 Marshall Rd. recyclingeducationpark.org

SPLASH ZONE WATER PARK

Water park with both an adult area and children's area. & 201 W. Martin St. cityofjacksonville.net

KEO

CHARLOTTE'S EATS AND SWEETS

Award-winning restaurant housed in the historic Leak's Drugstore building, complete with original walnut soda fountain; mini-museum explains the history of the pharmacy. 501-842-2123 - 290 Main St.



CENTRAL

HISTORIC DOWNTOWN KEO

Commercial district listed on the National Register of Historic Places; 1900-1961 commercial center of cotton-growing community; located along AR 232. Main and Fleming streets

VETERAN'S PARK

Memorial monuments honor veterans from the community. & **AR 232 and Pine St.**

LITTLE ITALY

LITTLE ITALY ARKANSAS

HERITAGE SOCIETY AND MUSEUM A small and informative museum that documents and preserves the history of Little Italy, Arkansas. 33615 AR 300 Roland (Little Italy) littleitalymuseum.org

LITTLE ROCK

AC HOTEL BY MARRIOTT

Minutes from the Bill Clinton Presidential Library, guests are treated to sophisticated, European interior, freshly baked breakfast, handcrafted cocktails in the AC Lounge and plush rooms for a relaxing stay in downtown Little Rock. 201 W. Capitol Ave. - marriott.com/litar

ARKANSAS CIVIL RIGHTS HERITAGE WALK

Runs from the Old State House Museum on West Markham Street to the Clinton Presidential Library. Names of Freedom Riders, sit-in activists and former President Bill Clinton showcased in sidewalk plaques. New names added annually. 🗄 🏶 W. Markham Street

ARKANSAS GOVERNOR'S MANSION

Tours available by appointment. 🕭 1800 Center St. arkansasgovernorsmansion.com

ARKANSAS HISTORY COMMISSION AND STATE ARCHIVES

A repository of the state's history; historic documents, paintings, artifacts, photographs and genealogical research; Research Room open to the public. 🕭

1100 North St. - arkansasheritage.com/ arkansasstatearchives/home

ARKANSAS MUSEUM OF FINE ARTS

International collection of art, including acclaimed works on paper and special exhibitions; live theatre performances for family audiences; lectures, films and festivals. & 501 E. Ninth St. arkmfa.org

ARKANSAS REPERTORY THEATRE Largest non-profit professional theatre

company in the state. 601 Main St. - therep.org

ARKANSAS RIVER

The Arkansas River flows from west to east, delivering abundant recreational opportunities.

ARKANSAS RIVER TRAIL

An 88-mile multi-use loop through Little Rock, North Little Rock, Maumelle and Conway; additional loop from the Clinton Presidential Bridge in North Little Rock to the Big Dam Bridge and back to the Little Rock side of the Clinton Bridge is 15.6 miles. 🗄 🏶 arkansasrivertrail.org

ARKANSAS SKATIUM

Roller skating, ice skating, roller derby, broomball and hockey; classes offered; pro shop on-site. 1311 S. Bowman Rd. - arkansasskatium.com

ARKANSAS STATE CAPITOL

Constructed between 1899 and 1915. Neoclassical building providing more than a century of service since the legislature first met in the unfinished structure in 1911; features Arkansas limestone, plus six bronze doors crafted by Tiffany and Co. of New York and ornate chandeliers by the Mitchell-Vance company & 500 Woodlane St. sos.arkansas.gov/state-capitol

ARKANSAS STATE CAPITOL GROUNDS MONUMENTS

'Testament" honors the Little Rock Nine. Also on-site: Arkansas Fallen Firefighters Memorial, Vietnam Veterans Memorial, Medal of Honor Memorial, Law Enforcement Officers' Memorial. War of 1812 Memorial Fountain. War Prisoners' Marker. Bauxite and Granite Mountain Boulders. Monuments to Confederate Soldiers and Confederate Women, American Revolution Bicentennial Monument and Fountain. 🕹 🏶 501-682-5080 = 500 Woodlane St.

ARKANSAS SYMPHONY ORCHESTRA

The ASO connects, enriches, inspires and advances Arkansas through the power of music. arkansassymphony.org

ARKANSAS WELCOME CENTER

Statewide travel information, brochures, maps and staff to answer questions and provide recommendations; gift shop offers Arkansasbranded apparel and gift items, as well as other items of local interest. &

1 Capitol Mall, Ste. 4A-900 arkansas.com

THE ART GROUP GALLERY

Gallery owned and operated by the featured artists. 11525 Cantrell Rd. artgrouparkansas.com

BALLET ARKANSAS

Professional dance company presents several performances annually, including the popular "Nutcracker" in December. 520 Main St. - balletarkansas.org

BARK BAR

Arkansas's first indoor-outdoor dog park and bar/restaurant where dogs and their humans can eat, drink and play together. & ***** 1201 S. Spring St. - barkbar.com

BARTON COLISEUM AND STATE FAIRGROUNDS COMPLEX

Multipurpose arena hosts traveling circuses, music, rodeos, extreme sports, horse and livestock shows. Hosts the Arkansas State Fair each October. & 2600 Howard St. arkansasstatefair.com

BARTON ROCK AND ROLL MUSEUM

A history of rock bands that have performed in Little Rock's Barton Coliseum over the years. & 2600 Howard St. - arkansasstatefair.com

BASS PRO SHOP

Situated next to a five-acre lake with gift shops and nature center; large indoor aquariums and water features stocked with native fish species; a collection of museum-quality fish and wildlife mounts, along with historic photos and exhibits that pay tribute to Arkansas's great outdoor heritage, are featured. 🗄 🏶

1 Bass Pro Dr.

basspro.com/littlerock

THE BERNICE GARDEN

Sustainable garden with patio, canopy, sculpture and landscaped areas. Hosts a farmers market on Sunday mornings, vintage market and special events, including the annual Arkansas Cornbread Festival in the fall. 🗄 🏶 1401 S. Main St. • thebernicegarden.org

BIG DAM BRIDGE

The longest bridge built specifically for pedestrians and bicyclists and the second-longest pedestrian/bicycle bridge in the United States. & & arkansas.com/north-little-rock/sportsrecreation/big-dam-bridge

BIG ROCK FUN PARK

Family fun park has go-karts, an arcade with prizes, high ropes course, outdoor maze, bumper boats, batting cages, mini-golf and more. Space is available for parties and corporate events. 11411 Baseline Rd. bigrockfunpark.com

BOBBY L. ROBERTS LIBRARY OF ARKANSAS HISTORY AND ART

Dedicated to Arkansas history, people, places, artists and events: collections, exhibits and galleries; retail store. & 401 President Clinton Ave. robertslibrary.org

CAPITAL HOTEL

Each element of this 19th-century structure was meticulously restored, including the ornamental cast-iron façade, the lobby's mosaic tile floor, the marble staircase and columns, as well as the stained-glass windows and ceiling; listed on the National Register of Historic Places; awardwinning restaurant and bar on site. 111 W. Markham St. - capitalhotel.com

CITY PARKS

More than 60 park facilities offering a variety of activities including hiking, ball fields, soccer, tennis, golf and picnicking are located all across town; some include dog parks. 🗄 🏶 littlerock.gov/residents/ parks-and-recreation

CLINTON PRESIDENTIAL CENTER AND PARK

Chronicles the work and life of the nation's 42nd president. Houses an Oval Office and Cabinet Room exact replicas, impressive permanent collections, temporary exhibits and 42 Bar & Table restaurant. University of Arkansas Clinton School of Public Service is on site in the renovated 1899 Choctaw Station. 🕁 🏶 1200 E. President Clinton Ave. clintonlibrary.gov

CLINTON PRESIDENTIAL PARK BRIDGE The former Rock Island Bridge has been

converted from a historic railroad bridge into a pedestrian pathway. Connects Little Rock to North Little Rock as part of the Arkansas River Trail system. & * 1200 E. President Clinton Ave.

CRAFT BREWERIES -LOCALLY LABELED PASSPORT

Collection of local craft breweries, wineries and an award-winning distillery. Pick one up at any visitor information center or participating venue.

littlerock.com/food-drink/ locally-labeled-beverages

CURRAN HALL

VISITOR INFORMATION CENTER Little Rock's first official Visitor Information Center housed in a beautifully restored circa 1842 Greek-Revival-style house featuring gardens with plants and trees true to the 1840s antebellum time period. 🕭 615 E. Capitol Ave.

littlerock.com/little-rock-destinations/ historic-curran-hall

DAISY BATES HOUSE

Home of L.C. and Daisy Bates, which served as a haven to the Little Rock Nine during the 1957 desegregation crisis. It is not open to the public. 1207 W. 28th St. NEW CONTINUOUS BELAY SYSTEM ON THE HIGH ROPES COURSE!

BIG FAMILY FUI

MINI-GOLF • GO-KARTS • ARCADE LAZER FRENZY • BATTING CAGES • BUMPER BOATS AMAZING MAZE • AERIAL ADVENTURE • ROPES COURSE


BIG

PΔ

11411 Baseline Road • Little Rock • 501-455-3750

BigRockFunPark.com









501 East Ninth Street, Little Rock, Arkansas 72202 arkmfa.org / 🞯 @arkmfa / (501) 372-4000



CENTRAL

DAVE AND BUSTER'S

Adult play land with arcade games, including classics like Pac-Man. A nationwide chain with Little Rock roots. 10900 Bass Pro Pkwy. daveandbusters.com

DEFY EXTREME AIR SPORTS

Defy takes the fun of your favorite air sports to a whole new level. Dodgeball, aerial skills and more make this trampoline park anything but typical. 4711 Talley Road - defy.com/locations/ defv-little-rock

DREAMLAND BALLROOM

DIFLAMILAND BALLROOM Located in historic Taborian Hall; on National Register of Historic Places; Ray Charles, Louis Armstrong, B.B. King, Duke Ellington, Ella Fitzgerald, Nat "King" Cole, plus Arkansas natives Al Hibbler and Louis Jordan appeared here. 800 W. 9th St., 3rd Floor dreamlandballroom.org

EMPRESS OF LITTLE ROCK

Hornibrook Mansion built in 1888 described by the National Register of Historic Places as best example of ornate Victorian architecture in Arkansas and most important example of Gothic Queen Anne style regionally. 2120 Louisiana St. • theempress.com

ESSE PURSE MUSEUM AND STORE

The only museum of its kind in the U.S. The main exhibit is a showcase of the purse's evolving function, design and contents, illustrating the story of American women in the 20th century. Features various temporary exhibits throughout the year. 1510 S. Main St.

essepursemuseum.com

FIREHOUSE HOSTEL AND MUSEUM

First international hostel in Central Arkansas. The museum is dedicated to firefighter memorabilia. 1201 Commerce St. . firehousehostel.org

FOURCHE CREEK WETLANDS

One of the nation's largest urban wetlands, Fourche Creek Watershed drains 108,000 acres of runoff from Little Rock and surrounding areas. fourchecreek.org

HEIFER INTERNATIONAL

Headquartered in Little Rock, a hands-on global education facility includes interactive exhibits about the people and the places where Heifer International works to end hunger and poverty. The Heifer Urban Farm features animals and a garden. & 1 World Ave. • heifer.org/heifervillage

HILLARY RODHAM CLINTON CHILDREN'S LIBRARY

Technology lab and teaching kitchen; more than 21,000 books, DVDs and CDs. & 4800 W. 10th St. cals.org/childrens-library

HINDMAN PARK URBAN CANOE TRAIL Urban canoe launch sites provide paddlers easier access to the 20-mile creek; expands access to Fourche Creek and other city parks and trails. 60 Brookview

HISTORIC ARKANSAS MUSEUM

Territorial Arkansas is preserved in this acclaimed restoration of pre-Civil War Little Rock homes including the city's oldest building, the 1827 Hinderliter Grog Shop. Contains one of the country's best Bowie knife collections. 200 E. 3rd St. • historicarkansas.org

H.U. LEE INTERNATIONAL GATE AND GARDEN

A symbol of friendship between South Korea and America honors H.U. Lee, founder of ATA International, headquartered in Little Rock. 101 E. Markham St.

I-30 SPEEDWAY

Racing IMCA modifieds, hobbies and street and hobby stocks on 1/4-mile clay oval; hosts special events and races, including the annual Short Track Nationals 12297 I-30 #A = I-30speedway.com

JUNCTION BRIDGE

Constructed in 1884; now a pedestrian and bicycle bridge that spans the Arkansas River joining downtown Little Rock and North Little Rock. & * Riverfront Park • 202 La Harpe Blvd.

LA HACIENDA MEXICAN RESTAURANT

A lively atmosphere and fresh ingredients have made this family-owned hangout a local favorite for authentic Mexican food and margaritas. 3024 Cantrell Rd. - Iahaciendalittlerock.com

LA PETITE ROCHE PLAZA

Area in Riverfront Park that surrounds the capital city's namesake, "the little rock;" includes an accessible walking bridge connecting the park and the Junction Bridge, plus a plaza with interpretive panels explaining the significance of "la petite roche." 🕹 🏶

Riverfront Park • 202 La Harpe Blvd.

LAKE MAUMELLE

Popular for fishing, sailing regattas, canoeing, kayaking and boating. No swimming. There is a private marina on Lake Maumelle that rents and sells a variety of watercraft. & * Off AR 10

LITTLE ROCK AUDUBON CENTER

Energy-efficient green building insulated with hay bales located on more than 450 acres of forest, grass and wetlands; 4 miles of trails provide excellent wildlife and bird watching opportunities. & 4500 Springer Blvd. - ar.audubon.org

LITTLE ROCK CAMPAIGN **CIVIL WAR MARKER**

This marker in Riverfront Park designates where the main body of General Steele's army entered Little Rock on Sept. 11, 1863. **202 La Harpe Blvd.**

LITTLE ROCK CENTRAL HIGH SCHOOL NATIONAL HISTORIC SITE

Epicenter of the historic 1957 integration led by the Little Rock Nine students. Part of the National Park Service, it is a top 10 site along the U.S. Civil Rights Trail. **2120 Daisy Bates Dr.** nps.gov/chsc

LITTLE ROCK CLIMBING CENTER

Indoor rock climbing gym; climbing walls for beginners and seasoned pros. 12120 Colonel Glenn Rd., Ste. 7000 littlerockclimbingcenter.com

LITTLE ROCK FARMERS MARKET

Housed in the River Market's open-air pavilions overlooking Riverfront Park; farmers selling fresh produce, vendors selling locally prepared food and arts and crafts; open Saturdays May-Sept. 🗄 🏶 400 President Clinton Ave. rivermarket.info

LITTLE ROCK NATIONAL CEMETERY

Graves of veterans from Civil War to present; originally a Union encampment during the Civil War; designated a national cemetery in 1868. 2523 Springer Blvd.

LITTLE ROCK TOURS

Award-winning sightseeing tour company offering guided tours of and charter service for Little Rock and Hot Springs. 3100 Interstate 30 littlerocktours.com

LITTLE ROCK ZOO

Nationally accredited facility is home to mammals, birds, reptiles and amphibians. Visit Penguin Pointe, the wilds of Africa or the Arkansas Heritage Farm to touch, feed and groom animals with ties to The Natural State. & **1 Zoo Dr.** littlerockzoo.com

MACARTHUR MUSEUM OF **ARKANSAS MILITARY HISTORY**

Located in the historic tower building of the Little Rock Arsenal, the museum is a National Historic Landmark and the birthplace of General Douglas MacArthur; exhibits vividly portray Arkansas's military heritage from Territorial days to present. 503 E. 9th St. = littlerock.gov/for-residents/ parks-and-recreation/macarthur-museum-ofarkansas-military-history

MARGARET CLARK ADVENTURE PARK

Unique play experience designed specifically for pre-school-aged children. Features areas for climbing, walking on balance beams, going through tunnels, exploring nature and a stage to put on shows.

Riverfront Park = 202 La Harpe Blvd. littlerock.com/little-rock-destinations/ margaret-clark-adventure-park

MOSAIC TEMPLARS CULTURAL CENTER

Collects, preserves, interprets and celebrates Arkansas's African American culture and community from 1870 to present through permanent, changing and traveling exhibits; houses the Arkansas Black Hall of Fame. & 501 W. 9th St.

mosaictemplarscenter.com

MOSS MOUNTAIN FARM

Moss Mountain is the country home of lifestyle personality P. Allen Smith. Tours are available. 23700 Ross Hollow in Roland pallensmith.com/the-farm

MOUNT HOLLY CEMETERY

Some of Arkansas's most prominent people are buried here, including political figures, business leaders and Confederate generals. 12th and Broadway Sts. mounthollycemetery.org

MURRY'S DINNER PLAYHOUSE

Professional dinner theatre performs Broadway musicals, comedies and solo performances; a Little Rock entertainment staple since 1967. 6323 Colonel Glenn Rd. - murrysdp.com

MUSEUM OF DISCOVERY

Arkansas's science, technology, math and engineering center. Oldest museum in Arkansas, dating back to 1927; accredited by the American Association of Museums. 500 President Clinton Ave. museumofdiscovery.org

OLD STATE HOUSE MUSEUM

Built in 1836, this museum is the oldest surviving state capitol west of the Mississippi. It was the backdrop of President Clinton's 1992 and 1996 presidential acceptance speeches and is now a museum of Arkansas history featuring permanent and changing exhibits. & 300 W. Markham St. oldstatehouse.com

OUACHITA NATIONAL RECREATION TRAIL

Stretches for 223 miles across the Ouachita National Forest from near Talihina, Oklahoma, to Pinnacle Mountain State Park in west Little Rock; longest trail in the Ouachita National Forest.

OUTLETS OF LITTLE ROCK

Outlet mall with more than 60 stores located next to Bass Pro Shop in the Gateway Town Center. & 11201 Bass Pro Pkwy. outletsoflittlerock.com

ARKANSAS NATIONAL GUARD MUSEUM



Located on Camp Robinson NORTH LITTLE ROCK 6th Street & Missouri Avenue Monday - Friday, 8 a.m. - 3 p.m. To come on Post, you will need a driver's license, proof of insurance and vehicle registration.

(501) 212-5215 **★** ARNGMuseum.com


Welcome to Arkansas, home of the Clinton Presidential Center.



Visit us online at www.clintonpresidentialcenter.org



eClintonCenter



Intersection of 1-30 & 1-430 • Exit 128 | OutletsofLittle Rock.com

CENTRAL

PEABODY SPLASH PARK

Designed from suggestions made by area children, playground includes outdoor and underground rooms, large native stones for climbing and large water spray area with motion-sensored waterspouts. & Riverfront Park = 202 La Harpe Blvd.

PINNACLE MOUNTAIN STATE PARK

Activities include interpretive programs, festivals, hiking, mountain biking, horseback riding, canoeing, kayaking, technical nock climbing, fishing and more. Arkansas Arboretum and visitor center on site. & & 11901 Pinnacle Valley Rd.

arkansasstateparks.com/pinnaclemountain

PRESIDENTIAL PARK WETLANDS

Thirteen acres of wetlands accessible by trails and elevated walkway along the Arkansas River. 1200 President Clinton Ave.

QUAPAW QUARTER

A 9-square-mile area that encompasses Little Rock's oldest and most historic areas. Includes 15 National Register Historic Districts, Little Rock Central High School, Arkansas Governor's Mansion and MacArthur Park. 615 E. Capitol Ave. - quapaw.com

RIVER LIGHTS IN THE ROCK

Three downtown bridges lit with millions of multi-colored LED lights provide nightly shows at the top of each hour. & * riverlightsintherock.com

RIVER MARKET DISTRICT

This high-energy area of downtown Little Rock along the Arkansas River is filled with restaurants, bars, museums, outdoor sculptures, Riverfront Park and a seasonal farmers market. 🕭 🏶 President Clinton Ave. - rivermarket.info

RIVER MARKET

ENTERTAINMENT DISTRICT An open container zone is permitted on the weekends and certain holidays in the multi-block entertainment district, which includes the River Market area of Little Rock. Alcoholic beverages must be purchased from businesses within the district that are licensed to sell alcohol. rivermarket.info/RMED

RIVER MOUNTAIN PARK

Mountain bike park that caters to all skill levels. Includes around 10 miles of trails that offer a range of terrain. Located at the base of River Mountain, just up from the Two Rivers boat launch parking lot.

ROBINSON CENTER

Renovated historic performing arts center with state-of-the-art acoustical and audio technology; grand ballroom and expansive terrace overlooking the Arkansas River; home of the Arkansas Symphony Orchestra, Ballet Arkansas and Celebrity Attractions Broadway Series. & 426 W. Markham St. - robinsoncenter.com

ROCK REGION METRO STREETCAR

Vintage trolley replicas transport through downtown Little Rock and North Little Rock. rrmetro.org

ROCK TOWN DISTILLERY

The first legal distillery in Arkansas since prohibition; artisan craft distillery uses grains grown in-state to create award-winning spirits. Tasting tours available; visitor center and gift shop on site. 1201 S. Main St. rocktowndistillery.com

ROCK TOWN RIVER OUTFITTERS

Little Rock's first Arkansas River outfitter. Guided tours and kayak and bicycle rentals. 400 President Clinton Ave. rocktownriveroutfitters.com

RON ROBINSON THEATER

This event venue, which is part of the Central Arkansas Library System's (CALS) Main Library campus, provides programs for all ages including films, music performances, lectures and more. 100 River Market Ave.

cals.org/ron-robinson-theater

RUSTY TRACTOR VINEYARDS

Call 501-916-2294 in advance for availability. 10 Rusty Tractor Ln. rustytractorvineyards.com

SCULPTURE AT THE RIVER MARKET

Highlights a collection of nearly 100 works of art, many of them in the Vogel Schwartz Sculpture Garden, and features natural terraces and walkways in Riverfront Park; located north of the Little Rock Marriott and east toward the River Market District.

sculptureattherivermarket.com

SEQUOYAH NATIONAL RESEARCH CENTER

Largest assemblage of Native American items in the world; acquires and preserves the writings and ideas of Native North Americans. Open to the public. 🕭

5820 Asher Ave. - ualr.edu/sequoyah

SOUTH ON MAIN

An upscale Southern restaurant and entertainment venue. Concerts, lectures and other special events programming is tied to the Oxford American Magazine showcasing Southern cuisine and culture. 1304 S. Main St. - southonmain.com

STATEHOUSE CONVENTION CENTER

Approximately 220,000 square feet of public, meeting and exhibit space & 101 E. Markham St. littlerockmeetings.com

STUDIO THEATRE AND LOBBY BAR

Local theatrical production company. 320 W. 7th St. • studiotheatrelr.com

TWO RIVERS PARK AND BRIDGE

Built for pedestrians and cyclists as part of the Arkansas River Trail. Connects to Two Rivers Park, located at the confluence of the Arkansas and Little Maumelle rivers. 🕁 🏶 6900 Two Rivers Rd. arkansasrivertrail.org

UNIVERSITY OF ARKANSAS AT LITTLE ROCK FINE ARTS GALLERIES

Three galleries showcase traveling, invitational, solo and group exhibitions, along with works by students. 2801 S. University Ave. ualr.edu/art/galleries

URBAN AIR ADVENTURE PARK

One of the nation's top indoor amusement park chains, Little Rock's Urban Air Adventure Park offers plenty of bouncy fun in addition to climbing walls, VR fun, slides, tunnels and more. 801 S. Bowman Rd.

urbanairtrampolinepark.com

U.S. CIVIL RIGHTS TRAIL

Collection of churches, courthouses, schools and museums spanning 14 states and the District of Columbia that played a pivotal role in the 1950s and 1960s. Little Rock has six sites, including Little Rock Central High School National Historic Site as a top 10 destination. Various locations - civilrightstrail.com

WAR MEMORIAL PARK

NATURAL PLAY AREA AND PAVILION Designed as a tribute to Arkansas's outdoors, includes huge boulders native to Arkansas and splash pad resembling creeks, rivers and waterfalls A

5101 W. Markham St.

WAR MEMORIAL STADIUM

Built in 1948 as a memorial to Arkansas war veterans, the more than 54,000-seat stadium hosts college and high school football games, concerts and other special events. Home to Little Rock Rangers men's and women's soccer teams.

1 Stadium Dr. - wmstadium.com

WEEKEND THEATER

Nonprofit theatrical community that produces year-round avant-garde, experimental plays. 1001 W. 7th St. • weekendtheater.org

WILDWOOD PARK FOR THE ARTS

Situated on 105 picturesque acres; home to botanical gardens, trails, an arboretum and the 625-seat Lucy Lockett Cabe Festival Theatre. * 20919 Denny Rd. - wildwoodpark.org

WITT STEPHENS JR. CENTRAL ARKANSAS NATURE CENTER Exhibits and programs highlight the role of fish and wildlife management in an urban setting; watchable wildlife opportunities; Clinton Presidential Park Wetlands boardwalk nearby; located in Little Rock's Riverfront Park overlooking the Arkansas River. 🕭 602 President Clinton Ave.

centralarkansasnaturecenter.com

LONOKE

JOE HOGAN STATE FISH HATCHERY

The largest and one of the oldest state-owned warm water pond hatcheries in the United States. Tours available. 🕭 🌸

23 Joe Hogan Ln. - agfc.com

LONOKE COUNTY MUSEUM Displays county history. Call for hours. 501-676-6750 - 215 SE Front St.

MAYFLOWER

BELL SLOUGH WILDLIFE

MANAGEMENT AREA AND NATURE TRAIL Scenic areas for hunting, fishing, wildlife and bird watching; Kenny Vernon Nature Trail offers day hiking and bird watching. Grassy Lake Road - agfc.com

GRASSY LAKE WATER TRAIL

Part of the Arkansas Water Trails system; located in Bell Slough Wildlife Management Area just south of Mayflower. Grassy Lake Road - agfc.com

MORRILTON

DEPOT MUSEUM

Restored circa-1915 Missouri-Pacific railroad depot houses displays. 501-354-8102 • 501-354-8578 201 E. Railroad Ave.

LAKE OVERCUP

property; one of Arkansas's crappie hot spots. & **AR 9 - agfc.com** An Arkansas Game and Fish Commission

MORRILTON HISTORIC DISTRICT

Some of the structures include one of only two Carnegie libraries left in the state. Classic Revival-style county courthouse and more. Church and Broadway streets mainstreetmorrilton.org

MOVIE HOUSE WINERY

Handcrafted semi-sweet and dry wines. 99 Sandtown Rd. moviehousewinery.com

MUSEUM OF AUTOMOBILES

Vintage vehicles dating from 1904 to 1967; located atop Petit Jean Mountain and home to the only two Arkansas Climber automobiles known to exist. &

8 Jones Ln. - museumofautos.com

PETIT JEAN STATE PARK

Flagship of the state parks system; encompasses 2,658 acres; includes 95-foot Cedar Falls, miles of trails, scenic overlooks, camping, cabins and Mather Lodge and Restaurant. & ☆ 1285 Petit Jean Mountain Rd. petitjeanstatepark.com

RIALTO COMMUNITY ARTS CENTER

Historic, 1911-renovated movie theatre; features art gallery, concerts, community theatre, children's camps and community meetings. **215 Broadway St. = rialtomorrilton.com**

WINTHROP ROCKEFELLER INSTITUTE

A renowned conference center, this nonprofit's mission is to continue Gov. Winthrop Rockefeller's collaborative approach to transformational change. & **1 Rockefeller Dr.**

rockefellerinstitute.org

NORTH LITTLE ROCK

ARGENTA ARTS

AND ENTERTAINMENT DISTRICT

Infused with creative energy, Argenta is North Little Rock's downtown historic district. Includes an outdoor dining district with local restaurants, craft breweries, theaters and Argenta Plaza. & & Main and Maple streets argentaartsdistrict.org

ARGENTA COMMUNITY THEATER

Theater located in the Argenta Arts District. Local productions range from narrative dramas to musical theater. & 405 Main St. argentacommunitytheater.org

ARGENTA DRUG STORE

Built in 1887, it is the oldest continuously operating pharmacy west of the Mississippi River. & **324 Main St.**

ARGENTA FARMERS MARKET

Seasonal farmers market with North Little Rock and Arkansas produce and products. 510 Main St. - argentaartsdistrict.org/ argenta-farmers-market

ARGENTA PLAZA

Downtown public venue in the heart of the Argenta Arts District hosting weekly, monthly and annual public and private events. The plaza features jetted fountains, a 20-foot-high, 50-foot-long water wall, backyard with grassy berms and a "front porch" area with swings facing Main Street.

510 Main St. • northlittlerock.org

ARKANSAS INLAND MARITIME MUSEUM

Tour the longest-serving submarine in the world, the USS Razorback (SS-394). The USS Hoga tugboat, a National Historic Landmark, makes this the only place in the world to see two floating Naval vessels that bookend World War II. & **120 Riverfront Park Dr. - aimmuseum.org**

ARKANSAS NATIONAL GUARD MUSEUM

Chronicles the progression of the state's guard from a frontier militia to modern military. & 6th Street and Missouri Avenue, Camp Robinson - arngmuseum.com



ARKANSAS REGIONAL INNOVATION HUB

Regularly offers classes, workshops and events centered around "making," such as carpentry, welding, graphic design, laser cutting, 3D printing, screen printing and more. **204 E. 4th St. - arhub.org**

ARKANSAS RIVER TRAIL

An 88-mile, multi-use loop through Little Rock, North Little Rock, Maumelle and Conway; additional loop from the Clinton Presidential Bridge in North Little Rock to the Big Dam Bridge and back to the Little Rock side of the Clinton Bridge is 15.6 miles. & * arkansasrivertrail.org

THE BAKER

North Little Rock's most visible Queen Anne Victorian structure in the historic Argenta Arts District. The Baker is an 1896 home that was renovated into a boutique inn. 501 Main St. • stayatthebaker.com

BARKS & REC DOG PARK

Leash-free, three-acre dog park designed with three fenced areas separated for small, medium and large dogs. **4200 Joe Poch Rd. - nirpr.org**

BARRY THOMAS FINE ART & STUDIO

American impressionist artist, Barry Thomas, gives you everything you need to develop your craft with creative and innovate lessons. **711 Main St. - barrythomas.us**

BEACON OF PEACE AND HOPE

The beacon is an artistic structure erected by the Women's Action for New Directions to inspire those who view it to think of a world where peace and hope survive hand in hand. **120 Riverfront Park Dr. • arkwand.com**

BIG DAM BRIDGE

The longest bridge built specifically for pedestrians and bicyclists and the second-longest pedestrian/bicycle bridge in the United States. & & arkansas.com/north-little-rock/sports-

recreation/big-dam-bridge

BURNS PARK

Largest city park in Arkansas at 1,700-acres, Burns Park offers baseball, disc golf, golf, soccer, softball, tennis, fishing, skateboarding, dog park, small amusement park and numerous playgrounds. & ***** I-40, Exit 150 - nlrpr.org

BURNS PARK DISC GOLF COURSE

Gentle-rolling park with many pines; two 18-basket courses. **22 Funland Dr. - nirpr.org**

1981 DMC DeLorean TIME MACHINES DO EXIST.



MUSEUMOFAUTOS.COM

Ad paid for with a combination of state and Arkansas Valley Tri-Peaks funds.

BURNS PARK GOLF COURSE

Golf course with 36 holes, a driving range, clubhouse and fully-stocked golf shop. **30 Championship Dr. - nlrpr.org**

BURNS PARK TENNIS CENTER

Featuring 42 hard courts, 24 of which are outdoor, six indoor and 12 QuickStart courts. **4000 Joe Poch Rd. - burnsparktennis.com**

CENTRAL ARKANSAS

FISHING GUIDE SERVICES Expert-guided fishing trips in Central Arkansas. arfishingguide.com

CLINTON PRESIDENTIAL PARK BRIDGE See listing under Little Rock.

DIAMOND BEAR BREWING COMPANY

Produces craft beers in the time-honored traditional methods of European brewers, using only two-row malted barley, hops and yeast, plus Arkansas water. & & foo N. Broadway St. • diamondbear.com

DICKEY-STEPHENS PARK

Home of AA minor league Arkansas Travelers, affiliate of the Seattle Mariners. & & 400 W. Broadway St. - travs.com

DOWNTOWN RIVERSIDE RV PARK

Located downtown on the Arkansas River, a few blocks from the Argenta Historic District and a close walk from downtown Little Rock and the Arkansas River Trail. & # 250 S. Locust St. downtownriversidervpark.com

EMERALD PARK

Scenic views of the Arkansas River and downtown Little Rock from the river bluffs. Primarily used for hiking and is accessible year-round. Marge Gardner Lane • nlrpr.org

FAULKNER LAKE ORCHARD

Canning classes, cooking classes, farm-to-table dinners, nights in the orchard. **503 Morris Rd.** faulknerlakeorchard.com

THE FILLING STATION

North Little Rock's first food truck court with rotating food trucks, small farmers market and indoor/outdoor seating. **3623 JFK Bivd.** facebook.com/thefillingstationNLR

FLYWAY BREWING COMPANY

Brewery and chef-led restaurant in downtown North Little Rock. & **314 N. Maple St.** flywaybrewing.com

FUNLAND AMUSEMENT PARK

A seasonal attraction open on weekends April - September within Burns Park. Affordable family fun. **25 Funland Dr. - nlrpr.org**

CENTRAL

HAUNTED ARGENTA

Haunted Argenta Ghost Tours offers tours in historic downtown Argenta and focuses on the local history, tales, myths and legends. hauntedargenta.com

THE JOINT THEATER AND COFFEEHOUSE

Coffee shop by day, entertainment venue by night. Original, family-friendly comedies written by former SNL writers on Fridays and Saturdays. 301 Main St. • thejointargenta.com

JUNCTION BRIDGE

Constructed in 1884; now a pedestrian and bicycle bridge that spans the Arkansas River, joining downtown Little Rock and North Little Rock. & *** 120 Riverfront Park Dr.**

MCCAIN SHOPPING DISTRICT

Includes McCain Mall, large variety of popular chain and local restaurants, movie theater. 3929 McCain Blvd. simon.com/mall/mccain-mall

NORTH LITTLE ROCK HERITAGE CENTER

Located in the old Argenta fire station, the center hosts temporary historical exhibits. 506 Main St. • northlittlerock.org/places/ north-little-rock-heritage-center

NORTH LITTLE ROCK WELCOME CENTER

The North Little Rock Welcome Center offers visitors information and includes souvenir and gift items. Customers can shop local products, from shirts to jewelry, Arkansas goods to postcards. Welcome Center staff are knowledgeable about the area and can help you find nearby hotels, restaurants, attractions and things to do. 600 Main St. - northlittlerock.org/northlittle-rock-welcome-center

NORTH SHORE RIVERWALK

Picturesque views and lighted walkways; connects to the Arkansas River Trail System. 🗄 🏟 northlittlerock.org

THE OLD MILL

AT T.R. PUGH MEMORIAL PARK Authentic reproduction of an 1800s waterpowered grist mill; believed to be the last standing structure from the movie "Gone with the Wind." 3800 Lakeshore Dr. - northlittlerock.org

ONE HEART PLAYGROUND

Arkansas's first all-inclusive playground for children with varying degrees of physical and sensory impairments; allows guardians with physical impairments to be able to interact with the children. 11 Funland Dr. - nirpr.org

RIVERVIEW SKATEBOARD PARK

North Little Rock's first skate park is located just east of Big Rock Quarry along the River Road. 2801 River Rd.

ROCK REGION METRO STREETCARS

The METRO streetcars run on a 3.4-mile North Little Rock. Attractions along the route include Simmons Bank Arena, the Argenta Arts District of North Little Rock, Little Rock's River Market District, the Historic Arkansas Museum and the William J. Clinton Presidential Center. rrmetro.org

ROCK TOWN RIVER OUTFITTERS

Guided kayak tours on the Arkansas River and bike rentals for the Arkansas River Trail. 1600 Rockwater Blvd. rocktownriveroutfitters.com

ROCKWATER MARINA

A full-service marina on the Arkansas River. 🖢 🏶 1600 Rockwater Blvd. rockwatermarina.com

SIMMONS BANK ARENA

An 18,000-seat concert and event venue that draws top talent in music, sports and entertainment. 1 Simmons Bank Arena Dr. simmonsbankarena.com

ST. JOSEPH CENTER OF ARKANSAS

Former orphanage on National Register of Historic Places; 56,000 square feet on four floors surrounded by 63 acres of pastoral grounds; surrounded by 63 acres of pastoral grounds seasonal farm stand, gardening workshops, butterfly garden and livestock. 6800 Camp Robinson Rd. stjosephcenter.org

TRAIL OF TEARS EXHIBIT

Commemorates a significant station on the Trail of Tears, which saw 30,000 to 40,000 Native Americans pass by this area during their forced relocation to Oklahoma. Located on the North Shore Riverwalk. 🗄 🏶 Willow Street and Riverfront Drive

UNIVERSITY OF ARKANSAS -**PULASKI TECH CENTER FOR**

HUMANITIES AND ARTS A 500-seat venue that brings in world-renowned musicians and performers for public concerts and events. 3000 W. Scenic Dr. charts.uaptc.edu

VETERANS MEMORIAL

Community-wide project memorializing North Little Rock's veterans who were killed in action and honoring all military personnel. 2801 Orange St. (Laman Plaza)

PERRYVILLE

CAMP OUACHITA GIRL SCOUT CAMP HISTORIC DISTRICT

Built between 1936-1941; listed on National Register of Historic Places; only surviving Girl Scout facility in the country constructed by Works Progress Administration and Civilian Conservation Corps. 618 AR 324 S.

FLATSIDE PINNACLE WILDERNESS AREA

Almost 10,000 acres of wilderness with small creeks, panoramic views and rugged terrain; includes 10 miles of the Ouachita National Recreation Trail. Off AR 9

LAKE SYLVIA RECREATION AREA

An 18-acre lake with swimming area, campsites, trails (including a paved, barrier-free interpretive trail), access to the Ouachita National Recreation Trail, picnic sites and fishing. 🗄 🏶 AR 324, off AR 9

PERRY COUNTY HISTORICAL MUSEUM

Museum housed in a former American Legion hut constructed by the Civilian Conservation Corps in the 1930s; call for hours of operation. & 501-889-5580 - 408 Main St.

SCOTT

MARLSGATE PLANTATION

Restored antebellum plantation home listed on the National Register of Historic Places; open for group tours and special occasions. 2695 Bearskin Lake Rd. - marlsgate.com

PLANTATION AGRICULTURE MUSEUM STATE PARK

Interprets cotton agriculture in Arkansas from statehood in 1836 through WWII; restored 1920s gin and more. 🗄 📽 U.S. 165 and AR 161 arkansasstateparks.com/parks/plantationagriculture-museum

SCOTT SETTLEMENT

Depicts early farming life through a collection of historic plantation structures. & 15525 Alexander Rd. arkansas.com/scott/points-interest/ scott-plantation-settlement

TOLTEC MOUNDS ARCHEOLOGICAL STATE PARK

Unique mound complex, now a National Historic Landmark; was the cultural center of the Plum Bayou people and site of Native American celebration ceremonies: one of the largest archeological sites in the Lower Mississippi River Valley. & *

490 Toltec Mounds Rd., off U.S. 165 arkansasstateparks.com/toltecmounds

SEARCY

CENTER ON THE SQUARE

PERFORMING ARTS/DINNER THEATRE Performing arts dinner theatre; children's theatre program. 219 W. Arch St. centeronthesquare.org

DOWNTOWN SEARCY MURALS Murals in historic downtown Searcy depicting industrial and other scenes representative of White County 🗄 🌣

HARDING UNIVERSITY BENSON AUDITORIUM

Hosts special events each year, including the American Studies Institute Distinguished Lecture Series with national and world leaders speaking on campus. 🕁

201 S. Blakeney - harding.edu

HARDING UNIVERSITY HISTORY HOUSE

Gallery rooms preserve Harding University's rich heritage. 205 Lott Tucker Dr.

harding.edu

PIONEER VILLAGE

Collection of 19th-century buildings, farm equipment and other items preserved by the White County Historical Society; call for hours. 501-278-5010 • 1200 Higginson St. cityofsearcy.org/cityservices/pioneervillage

RIALTO THEATER

Opened in 1923, remodeled in the 1940s, one of only a few historic theaters to maintain a daily schedule. 🕭

501-268-6699 • 100 W. Race Ave. searcyrialtotheater.com

SEARCY ART GALLERY

Gallery housed in historic structure completed in 1874 by Captain Benjamin Clayton Black; the Victorian home has a highly decorative veranda and contains period furnishings. & 300 E. Race Ave.

SHERWOOD

HIGHWAY 89 RACEWAY OFF-ROAD SPORTS PARK

This 500-acre park has off-road trails in an open field, motocross tracks and a couple of mud bogs open to 4x4 trucks. Call before you haul. 501 697-6943 • 737 AR 89 S.

HISTORIC ROUNDTOP FILLING STATION

Unique structure listed on the National Register of Historic Places; built in 1936 for Pierce Oil Company, one of the "baby Standards" formed after the government broke up John D. Rockefeller's Standard Oil Company in 1911. 6491 Roundtop Rd.

CINCENTRAL ARKANSAS









Start planning your next getaway.

Discover Central Arkansas! Nestled on the banks of the Arkansas River is the state's capital of outdoor adventure. From road cycling to mountain biking, rock climbing to kayaking, Central Arkansas has it all. And when you're not on the trail, there are thriving cities to explore. Whether you're in the mood for bustling breweries or a world-renowned distillery, award-winning restaurants or the best in Southern cooking, you'll find it all in the communities of Central Arkansas.

TO LEARN MORE VISIT LITTLEROCK.COM • CONWAYARK.COM • NORTHLITTLEROCK.ORG

THIS IS ARKANSAS.

THIS IS WHERE YOU CALI

Looking for a gorgeous setting to call home? Then check out Arkansas. In addition to beautiful scenery and limitless outdoor activities, The Natural State also offers an affordable cost of living and a pace that is perfect for slowing down and enjoying life. Visit Arkansas.com/relocate to see how much further your money can go with our relocation calculator. PETIT JEAN STATE PARK



ARKANSAS.COM/RELOCATE



ARKADELPHIA

ARKADELPHIA AQUATIC PARK

Family-friendly facility with a refreshing pool and other fun features. & 2575 Twin Rivers Dr. arkadelphia.gov/parks-and-recreation

CLARK COUNTY ARTS AND HUMANITIES

COUNCIL/ARKADELPHIA ARTS CENTER Umbrella organization hosting events, exhibits, workshops and productions. 625 Main St. • ccahc.org

CLARK COUNTY FARMERS MARKET

Nestled between Ouachita Baptist University and Henderson State University in Arkadelphia City Park. **Central Park on 10th St.**

CLARK COUNTY HISTORICAL MUSEUM

Dedicated to preserving and presenting the history of Clark County from prehistoric times to the present. **750 S. 5th St. clarkcountyhistory.com**

DESOTO BLUFF TRAIL PARK

Paved trail with historical interpretive signage leading to the bluff that overlooks the Ouachita River. N. 10th St. (U.S. 67)

DIAMOND LAKES

REGIONAL VISITORS CENTER Staffed and maintained under the offices of the Arkadelphia Regional Economic Development Alliance. 126 Valley St., I-30 Exit 78 arkadelphiaalliance.com

DOWNTOWN ARKADELPHIA

Home to an art gallery, numerous boutiques, restaurants, businesses and nonprofit organizations. Main, Clinton and Clay streets between 5th and 10th streets arkadelphiaalliance.com

DOWNTOWN RIVER PARK

Hosts concerts in the state-of-the-art amphitheater in downtown Arkadelphia. **1st St.**

HENDERSON STATE UNIVERSITY'S ARKANSAS HALL

State-of-the-art facility that hosts numerous productions of music and drama. 1118 Henderson St. • hsu.edu

HISTORICAL TOUR OF CLARK COUNTY

Take a driving tour to see several homes listed on the National Register, some of which date to the 1840s. **2401 Pine St. arkadelphiaalliance.com** **IRON MOUNTAIN LODGE & MARINA**

Set on 130 acres, Iron Mountain includes lakeside cottages, a full-service marina, scuba air refills, boat rentals and a spacious conference facility. **134 Iron Mountain Marina Dr. iron-mountain.com**

IRON MOUNTAIN

MOUNTAIN BIKE TRAIL SYSTEM Mountain bike trail system in Arkadelphia. Find trail head parking at Skyline Drive and Flashback Road near Iron Mountain Lodge and Marina. facebook.com/ironmountainmtbtrails

OUACHITA BAPTIST UNIVERSITY JONES PERFORMING ARTS CENTER

Site of numerous productions of music and drama. & Ouachita Street - obu.edu

REYNOLDS SCIENCE CENTER PLANETARIUM

Located on campus of Henderson State University; state-of-the-art planetarium projector; public shows during academic year. & 1100 Henderson St. - hsu.edu

ASHDOWN

ASHDOWN CITY PARK Softball and baseball fields, playground equipment and more. & # 1211 Gordon Dr.

DOWNTOWN ASHDOWN

Several sites listed on the National Register of Historic Places include the Will Reed House (home of Chet Lauck, Lum of "Lum and Abner Radio Show") located in Alleene, the Old Winthrop School Museum in Winthrop and the Little River Chamber of Commerce located in a historic depot building circa 1908, with a Drovers Caboose on site. & ☆ 180 E. Whitaker St.

MILLWOOD LAKE

Spans four counties (Little River, Sevier, Howard and Hempstead) with camping sites and boat ramps. & *** 1564 AR 32 E.**

MILLWOOD LANDING RESORT

18-hole golf course, restaurant, cabins and RV camping. & # 596 AR 317 millwoodlandinggolfresort.com

MILLWOOD STATE PARK

Renowned site for fishing and bird watching. & * 1564 AR 32 E.

arkansasstateparks.com/millwood

POND CREEK NATIONAL WILDLIFE REFUGE

This 27,500-acre refuge along the Little and Cossatot rivers is open for hunting during designated seasons. & ☆ 1958 Central Rd. (Lockesburg) fws.gov/refuge/pond_creek

TWO RIVERS MUSEUM

Includes exhibits and artifacts of Southwest Arkansas and a horse-drawn funeral wagon. & **5 E. Main St.**

facebook.com/tworiversmuseum

BISMARCK

DEGRAY LAKE

This 13,800-acre lake provides an outlet for water sports and fishing. State park, privately operated resort and Corps of Engineers campgrounds. & Off AR 7, northwest of Arkadelphia

DEGRAY LAKE RESORT STATE PARK

Arkansas's only resort park. & * 2027 State Park Entrance Rd. - degray.com

BRADLEY

CONWAY CEMETERY STATE PARK

The state's first governor, James Sevier Conway, is buried here. & **AR 160** arkansasstateparks.com/conwaycemetery

CADDO VALLEY

CADDO VALLEY CITY PARK Shaded playground area and paved walking trail. 137 Malvern Rd.

LOWER LAKE RECREATION AREA DEGRAY LAKE

Playground and covered pavilion area; fishing and river access for tubing, kayak and canoes; 18-hole disc golf.

CAMDEN

CAMDEN RIVERFRONT

Development on the Ouachita River that i ncludes river walk and more. & & explorecamden.com/city

CARNES PARK & SPLASH PAD

City park featuring pool, walking trail, baseball and softball fields, tennis courts and playground. Carnes Park Drive explorecamden.com/city/play

THE ELLIOTT MEEK NUNNALLY HOME

Home was conscripted in 1864 by Brigadier General Friedrich Salomon during the occupation of Camden by General Fredrick Steele in the Red River Campaign. **761 W. Washington St.**

FORT SOUTHERLAND PARK

Formerly known as Fort Diamond, Fort Southerland, along with nearby Fort Lookout, was part of the fortifications started by Confederate troops and improved by Federal soldiers during the 1864 occupation of Camden. explorecamden.com/city/play

IRVA CLARK PARK

Named after Irva Allen Clark, a graduate of Meharry Medical College in Nashville, Tennessee, in 1914.

explorecamden.com/city/play

MCCOLLUM-CHIDESTER HOUSE

Built in 1847, the house served as a Civil War outpost for Union General Frederick Steele during the Red River Campaign. 926 Washington St. ouachitacountyhistoricalsociety.org

NATIVE DOG BREWING

South Arkansas's first craft brewery. 125 Madison Avenue nativedogbrewing.com

OAKLAND CEMETERY

Restored historic cemetery is the final resting place of 231 Confederate soldiers, Rev. Porter Clay (brother of orator Henry Clay) and other prominent south Arkansas pioneers. Adams Ave. and Maul Rd.

POISON SPRINGS BATTLEGROUND STATE PARK

Part of the Red River Campaign; park includes a trail, picnic area and outdoor exhibits about the battlefield.

10 miles west of Camden on AR 76 arkansasstateparks.com/parks/poisonsprings-battleground-state-park

SOUTHWEST

SANDY BEACH PARK

Boat ramp and trailer parking, overlook, pavilions, picnic tables, barbecue grills and playground. & & explorecamden.com/city/play

THE TRACE BICYCLE AND PEDESTRIAN TRAIL

2-mile rail-to-trail dotted with pocket parks, outdoor exercise equipment, playgrounds and mass daffodil plantings. explorecamden.com/city/play

VISITORS CENTER AND MUSEUM

Restored 1913 train depot houses railroad and Civil War memorabilia and exhibits on local products. 870-836-6426 • 314 S. Adams Ave.

WHITE HOUSE CAFE

Opened in 1907, oldest continually operating restaurant in the state of Arkansas. 870-836-2255 • 323 S. Adams Ave.

WHITE OAK LAKE STATE PARK

Boat rental, marina, visitor center, campground, trails, pavilion and playground. & & 563 AR 387 (Bluff City) arkansasstateparks.com/whiteoaklake

COLUMBUS

RICK EVANS GRANDVIEW PRAIRIE CONSERVATION EDUCATION CENTER AND WILDLIFE MANAGEMENT AREA

Nation's largest contiguous tract of blackland prairie in public ownership. 1685 CR 35 N. - agfc.com

DE QUEEN

DOWNTOWN DE QUEEN

Designated a Commercial Historic District and on the National Register of Historic Places. **315 W. Stillwell Ave. • cityofdequeen.com**

SEVIER COUNTY MUSEUM

Museum featuring items relating to the county's history. & 717 Walter J. Leeper Dr. facebook.com/SevierCountyMuseum

EL DORADO

ARKANSAS WELCOME CENTER

Open 9 a.m. to 5 p.m., seven days a week (except certain holidays) and summer hours extended by one hour. U.S. 167, 3315 Junction City Hwy.

arkansas.com

EL DORADO-UNION COUNTY RECREATION COMPLEX

Softball and baseball facilities, two large pavilions, playground area and RV hookups. 2409 Champagnolle Rd.

ENTERTAINMENT DISTRICT

An open container zone is permitted on the weekends and certain holidays in the entertainment district, which includes a nine-block area that comprises the downtown core of El Dorado and includes the Murphy Arts District. Alcoholic beverages must be purchased from businesses within the district that are licensed to sell alcohol.

GALLERY OF HISTORY

This museum highlights the history of Union County. **412 East Faulkner** soarkhistory.com/goh-home.php

MUNICIPAL AUDITORIUM

The city's largest venue for live music and performances. **870-881-4878 - 100 W. 8th St.**

MURPHY ARTS DISTRICT

State-of-the art music, entertainment and restaurant complex. **101 E. Locust St. - eldomad.com**

NEWTON HOUSE MUSEUM

Beautiful two-story circa-1849 home open for tours. & **510 N. Jackson Ave.** soarkhistory.com

OIL HERITAGE PARK

Pays homage to El Dorado's boomtown history. 101 E. Cedar St.


SOUTH ARKANSAS ARBORETUM

12-acre wooded site adjacent to former El Dorado High School. 상 생 1506 Mt. Holly Rd. arkansasstateparks.com/ southarkansasarboretum

SOUTH ARKANSAS ARTS CENTER

Visual arts galleries, ballet studio, classrooms for art education and 207-seat auditorium, home to live productions. & **110 E. 5th St. • saac-arts.org**





Artistic talent has boomed throughout El Dorado for decades; from the South Arkansas Arts Center to our symphony orchestra and now the Murphy Arts District. Award-winning festivals, delectable food selections and live music help to define our love

of the arts. Now, the secret is out; USA TODAY recently named us the Best Small Town Cultural Scene. Come see what you have been missing!



SOUTHWEST

SOUTH ARKANSAS SYMPHONY

Longest-standing symphony in the state. 200 N. Jefferson, B1 southarkansassymphony.org

UNION SQUARE DISTRICT

Area contains a significant collection of 1920s and 1930s architecture (courthouse, churches and commercial buildings) made necessary and financed by the oil boom that began in 1921. 111 W. Main St. • mainstreeteldorado.org

FORDYCE

CHARLOTTE STREET HISTORIC DISTRICT

A collection of Charles Thompson homes on the National Register. Charlotte St.

DALLAS COUNTY MUSEUM

Exhibits on items that reflect local history. Across the street is the Dallas County Sports Hall of Fame and the Hall of Honor, which showcases the athletic heroes of Fordyce, including native son Paul "Bear" Bryant. & 211 N. Main St.

DOWNTOWN HISTORIC DISTRICT

Restored F&P steam locomotive #101 and more. 221 Main St.

MARKS' MILLS BATTLEGROUND STATE PARK

Features interpretive exhibits; part of the 1864 Civil War Red River Campaign. 🗄 🏶 AR 8 at AR 97

arkansasstateparks.com/marksmills

MARKS' MILLS CEMETERY

Honors 1864 Civil War battle and has displays, nature and hiking trails. AR 95

TRI-COUNTY LAKE

First Game and Fish Commission lake (280 acres) in Arkansas. aafc.com

FOUKE

MONSTER MART Convenience store features gifts, displays and information on the Fouke Monster and its representation in "The Legend of Boggy Creek" films. 104 Hwy. 71 foukemonstermart.com

GLENWOOD

ALBERT PIKE RECREATION AREA

Day use only. Natural pool in Little Missouri River; swimming, fishing, picnic sites, hiking trails and more.

BILLY'S HOUSE OF GUITARS Museum and store.

201 E. Broadway St.

CADDO RIVER

Beginning in southwestern Montgomery County, this scenic river flows across the Ouachitas until it broadens into DeGray Lake.

GLENWOOD COUNTRY CLUB

One of the gems of the Arkansas Golf Trail, offering golfing, lodging and a grill with full bar. & 584 U.S. 70 E. glenwoodcountryclub.com

Landing Recreation Area and other recreation areas around the lake shore.

LITTLE MISSOURI FALLS

LAKE GREESON

Day-use area that has cascading waterfalls, picnic area and hiking trail. 🕭 Off AR 8, NW of Glenwood

This 7,000-acre lake is near Glenwood and

attractions such as Daisy State Park, Kirby

HOPE

HOPE VISITORS CENTER AND MUSEUM

Located in a restored 1912 railroad depot and includes railroad memorabilia. historic area photographs and exhibits about former President Bill Clinton and former Arkansas Governor Mike Huckabee, who are both Hope natives. & 100 E. Division St.

KLIPSCH MUSEUM OF AUDIO HISTORY

Klipsch is currently one of the leading loudspeaker companies in the nation. The museum tells the story of the company and Paul Klipsch (1904-2002), a Hope resident, audio pioneer and founder of the company. 136 Hempstead 278 klipschmuseum.org

PRESIDENT WILLIAM JEFFERSON CLINTON BIRTHPLACE HOME NATIONAL HISTORIC SITE

Restored home where Bill Clinton spent much of his childhood, 1946-1956, with his grandparents and widowed mother. 117 S. Hervey and 2nd Sts. nps.gov/wicl

BW Best Western. **Hotels & Resorts**

WINNERS CIRCLE • HOT SPRINGS

- Complimentary hot breakfast bar
 Pillow-top mattresses
 Guest laundry
- Refrigerator, microwave, coffee maker, hairdryer, safe, iron & ironing board
- Free FAST wireless high-speed internet Crystal-clear outdoor pool
- On-site fitness center, bike wash station and dog park
- Best location in the Oaklawn Entertainment District, walk directly across the street to Oaklawn Racing and Casino
- Minutes from Northwoods Mountain Bike Trail System, Garvan Woodland Gardens, Bank OZK Arena, Hot Springs Convention Center, Historic Bathhouse Row and Majestic Park

LOCATED IN THE OAKLAWN ENTERTAINMENT DISTRICT





EL DORADO ENTERTAINMENT AWAITS!


LEFT TO RIGHT:

MAD Amphitheater Oil Heritage Park Murphy Arts District (all found in Downtown El Dorado) Named one of the Great American Main Street cities by the National Trust for Historic Preservation and awarded the 2021 Best Small Town Cultural Scene by USA TODAY, El Dorado is Arkansas's premier destination.

Shop and eat local at the nationally recognized historic downtown with more than 50 boutiques, shops and restaurants. Attend festivals and star-studded concerts at one of the multiple entertainment venues. Take in a performance in the Murphy Arts District, visit the South Arkansas Arts Center and tour one of the local museums.

And for outdoor enthusiasts, explore the town's 11 parks. Enjoy the seasonal flora of The Natural State at the South Arkansas Arboretum. Or hit the greens at Mystic Creek Golf Club, named the #1 course to play in Arkansas by Golfweek. Then at night, stay at a new lodging property and unwind into style and comfort.

GoElDorado.com or (870) 863-6113 () @ElDoradoInsider



SOUTHWEST

HOT SPRINGS

4D ADVENTURE

This amazing 4D simulation will leave you enthralled. **256 Central Ave.** 4dadventurehotsprings.com

ADVENTUREWORKS HOT SPRINGS

Zipline and ropes adventure park. 1700 Shady Grove Rd. adventureworks.com

ALL THINGS ARKANSAS

Featuring products from, made in and relating to Arkansas. 610-C Central Ave. allthingsarkansas.com

ANITA LYNN HISTORIC TOURS

Two hours of sights, sounds and stories of yesteryear; professional guide service along Bathhouse Row and Hot Springs National Park; 24-hour advance reservations and minimum four people required. **501-624-5912**

ARKANSAS ALLIGATOR FARM

AND PETTING ZOO See alligators from six inches to 10 feet in length. & 847 Whittington Ave. - alligatorfarmzoo.com

ARKANSAS BLARNEY STONE

7,000-pound chunk of Arkansas sandstone. The site of the kissing contest known as Romancing the Stone, part of the World's Shortest St. Patrick's Day Parade. **134 Convention Blvd. - shorteststpats.com**

ARKANSAS WALK OF FAME

See plaques commemorating such famous Arkansans as former President Bill Clinton and baseball legend Brooks Robinson. & 629 Central Ave.

hotsprings.org/places/activities/ arkansas-walk-of-fame/

ARLINGTON RESORT HOTEL & SPA

Largest hotel in Arkansas; offers thermal bathing experience. & 239 Central Ave. • arlingtonhotel.com

BATHHOUSE ROW

National Historic Landmark District with structures dating to the late 1800s; eight bathhouses make up the row, including the Buckstaff Bathhouse, which has operated continuously since 1912. & Hot Springs National Park, 101 Reserve St.

nps.gov/hosp/learn/historyculture/ bathhouse-row-today.htm

BATHHOUSE ROW EMPORIUM

The official book store and gift shop for Hot Springs National Park. 515 Central Ave. hotsprings.org/places/activities/lamarbathhouse-bathhouse-row-emporium

BELLE OF HOT SPRINGS

Riverboat cruises and private parties on Lake Hamilton. 5200 Central Ave. belleriverboat.com

BIG AXE BATTLEGROUND

Axe throwing. 500 Ouachita Ave. bigaxebattlegrounds.com

BIKE TOURS AND RENTALS

- Hot Springs Bicycle Touring Company 436 Broadway St.
- Parkside Cycle
- 719 Whittington Ave. • Spa City Cycling
- 873 Park Ave.

BUCKSTAFF BATHHOUSE

This continuously operating bathing facility on historic Bathhouse Row offers traditional thermal mineral baths, Swedish massage and other services.

509 Central Ave. - buckstaffbaths.com

CAPTAIN JACK'S LAKE CRUISES

Guided boat tours of Lake Hamilton. 501-547-2743 • 4810 Central Ave. captainjackslakecruises.com

CEDAR GLADES PARK

Biking and hiking trails, climbing wall, disc golf course, R/C air field and more. & & 461 Wildcat Rd. hotsprings.org/places/activities/ cedar-glades-park-garland-county

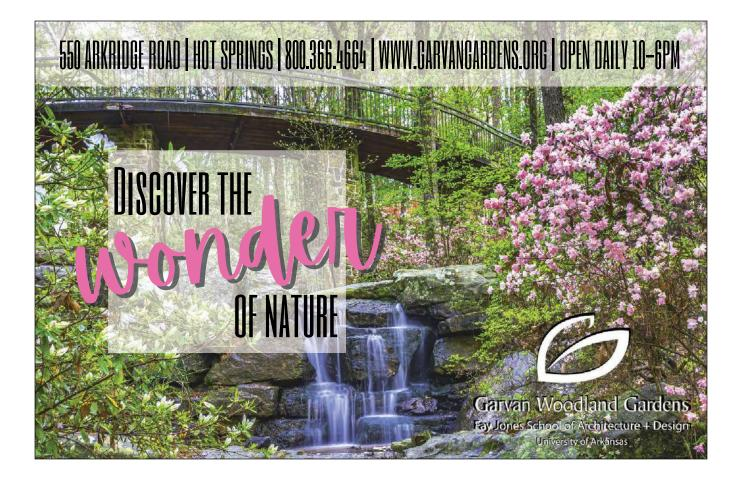
CENTRAL BOWLING LANES

Black light bowling; 24 high-quality lanes provide fun family entertainment. **3917 Central Ave.**

CLINTON TOUR

Self-guided tour; visit the sites in Hot Springs related to former President Bill Clinton: his boyhood home, high school and more. A hand-carved sign honoring Clinton is located in the Hill Wheatley Plaza on Central Avenue in downtown Hot Springs. **1800-SPA-CITY**





Serving up the BEST MEXICAN FOOD in Central Arkansas year after year!



Little Rock, 3024 Cantrell Rd. Benton, 17401 1-30 South Hot Springs, 3836 Central Ave.

LAHAMEX.COM

SOUTHWEST

CRYSTAL RIDGE DISTILLERY

Handcrafted spirits. 455 Broadway - crystalridgedistillery.com

DIAMONDHEAD GOLF CLUB

This semi-private golf course features 18 holes and is a par-72 PGA golf course. 245 Independence Dr. diamondheadgolfandcc.com

DRYDEN POTTERY

Largest showroom of handmade pottery in the state. **341 Whittington Ave.** drydenpottery.com

ESCAPE ROOMS

Escape rooms located in downtown Hot Springs offer a whole new way to have fun. hotsprings.org

FORDYCE BATHHOUSE MUSEUM & HOT SPRINGS NATIONAL PARK VISITOR CENTER

Restored Fordyce Bathhouse serves as a visitor center for Hot Springs National Park and museum for the thermal bathing industry. & 369 Central Ave. • nps.gov/hosp/learn/ historyculture/fordyce-bathhouse.htm

FOX PASS POTTERY

Offers one-of-a-kind items and a range of functional pieces; observe studio work; browse showroom. 379 Fox Pass Cut Off - foxpasspottery.com

FUNTRACKERS FAMILY PARK

Ride go-karts on a pro-style track. 2614 Albert Pike Rd. funtrackersfamilypark.com

THE GALAXY CONNECTION

Walk-through museum featuring Star Wars scenes and a large vintage Star Wars toy collection. This is a private museum; book tours in advance. 536 Ouachita Ave. thegalaxyconnection.com

THE GANGSTER MUSEUM OF AMERICA

Guided tours of the museum allow you to re-live the first half of the 20th century in Hot Springs, when the rich, famous and notorious came to the city. 510 Central Ave. - tgmoa.com

GARVAN WOODLAND GARDENS

University of Arkansas's 210-acre botanical garden located on Lake Hamilton. 550 Arkridge Rd. - garvangardens.org

GRAND PROMENADE

Runs parallel with Central Ave. behind Bathhouse Row. Walk is a quarter of a mile to a half mile through Hot Springs National Park. nps.gov/places/grand-promenade.htm

GULPHA GORGE CAMPGROUND

Features campsites, primitive or with hookups; only campground in Hot Springs National Park. & 305 Gorge Rd. - nps.gov/hosp/planyourvisit/ campground.htm

HAUNTED TOURS

Walking tour of downtown Hot Springs that highlights the haunted history of the city. 430 Central Ave. hotspringshauntedtours.com

HOT SPRINGS CONVENTION CENTER

Conventions, concerts, sports and cultural events. 134 Convention Blvd. - hotsprings.org

HOT SPRINGS COUNTRY CLUB 36-hole golf course. 101 Country Club Dr. hotspringscc.com

HOT SPRINGS CREEK GREENWAY TRAIL Trail for pedestrians and cyclists. citvhs.net/224/trails

HOT SPRINGS FAMILY FUN PARK

Go-karts, youth karts, indoor bumper cars, rope and zipline course and arcade. 3500 Central Ave. - seehotsprings.com

HOT SPRINGS FARMERS AND ARTISANS MARKET

Seasonal farmers market. 121 Orange St. hotspringsfarmersmarket.com

HOT SPRINGS GALLERY WALK

Downtown galleries open late with music and refreshments first Friday of each month. hotsprings.org/pages/art

HOT SPRINGS HISTORIC BASEBALL TRAIL

Historical markers denoting where American baseball legends trained and

played across the city. hotspringsbaseballtrail.com

HOT SPRINGS HISTORIC DISTRICT Restored buildings dating from late 1800s and early 1900s now house art galleries, coffee houses, restaurants and shops. Central Ave. (Prospect Ave. to Park Ave.) hotsprings.org

HOT SPRINGS KOA MINI GOLF

18-hole adventure course with 10 ADA-accessible holes. 838 McClendon Rd. hotspringskoa.com

HOT SPRINGS MOUNTAIN TOWER

A 216-foot observation tower atop Hot Springs Mountain offering spectacular views of Hot Springs National Park and the Ouachita Mountains. & **401 Hot Springs Mountain Dr.**

hotspringstower.com

HOT SPRINGS NATIONAL PARK

Park has a campground, promenade, thermal spring cascade and mountain vistas along scenic drives and hiking trails.

Central Avenue - nps.gov/hosp

HOT SPRINGS OFF-ROAD PARK

Wooded 1,254-acre park with mapped trails of varying difficulty for 4WD vehicles, buggies, ATVs and motorcycles. **2100 Millcreek Rd.** hotspringsoffroadpark.com

HOT SPRINGS TREEHOUSES

Escape into a canopy of trees! Watch wildlife, soak in a hot tub or grill something special while surrounded by views of the Ouachita Mountains all from your own private place in the sky. 148 Jubilee Trail HotSpringsTreehouses.com

HOT SPRINGS TROLLEY TOURS

Historical tours of Hot Springs; private parties; pick-up and drop-off at your hotel. hotspringstrolley.com

HOT SPRINGS VISITORS CENTER

Offers information for Hot Springs National Park and the Diamond Lakes Region. & 501-321-2277 • 629 Central Ave. hotsprings.org/pages/visitors-center

HOTEL HALE

Located on historic Bathhouse Row in Hot Springs National Park. Former bathhouse repurposed as a nine-room boutique hotel. 341 Central Ave. - hotelhale.com

JOSEPHINE TUSSAUD WAX AND GAMBLING MUSEUM

More than 100 wax figures including former President and Mrs. Clinton. 250 Central Ave. • seehotsprings.com

LA HACIENDA MEXICAN RESTAURANT

A lively atmosphere and fresh ingredients have made this family-owned hangout a local favorite for authentic Mexican food and margaritas. 3836 Central Ave. - lahamex.com

LAKE CATHERINE

A 1.940-acre lake known for its excellent bass and crappie fishing. Off AR 171 south of Hot Springs

LAKE CATHERINE STATE PARK Covers more than 2,100 acres in the Trap Mountain region of the state: campsites. cabins. picnicking. fishing, rental boats, a marina, trails, interpretive programs and horseback riding. & * 1200 Catherine Park Rd. arkansasstateparks.com/lakecatherine

LAKE HAMILTON

One of the most popular lakes in the state; condominiums, resorts, motels, restaurants and private homes cover much of its shoreline. & Off AR 7

LAKE OUACHITA

The largest man-made lake in the state (40,000 acres); excellent fishing and beautiful scenery; privately owned resorts, a state park and Corps of Engineers campgrounds are located on the lake's shores. Off Hwy. 270 E.

LAKE OUACHITA STATE PARK

See listing under Mountain Pine.

LOW KEY ARTS

Arts organization producing Arkansas Shorts -A Night of Short Film; host of Valley of the Vapors Music Festival and Hot Water Hills Music & Arts Festival; KUHS 102.5 Community Radio. lowkevarts.org

MAGIC SPRINGS THEME AND WATER PARK

Theme park attractions and landscaped water park includes a wave pool. & 1701 E. Grand Ave. - magicsprings.com

MAJESTIC PARK

The birthplace of Major League Baseball spring training, this stunning ballpark has been transformed into a showpiece complex that will host tournaments, youth baseball programs and events from around the county. **109 W Belding St - majesticpark.org**

MAXINE'S LIVE

Named for Maxine Temple Jones, the Brothel Queen of Hot Springs from 1945-1952; now a restaurant, bar and live music venue. 700 Central Ave. • maxineslive.com

THE MAXWELL BLADE

THEATRE OF MAGIC Evening of magic fun and comedy suitable for all ages. & **817 Central Ave.** maxwellblade.com

MID-AMERICA SCIENCE MUSEUM

Arkansas's largest hands-on science center; a Smithsonian Institute Affiliate; wide range of activities and home to world's most powerful conical Tesla Coil (recognized by the Guinness Book of World Records). 500 Mid-America Blvd. midamericamuseum.org

MOSAIC MADNESS

Do-it-yourself walk-in studio. 501-321-1110 • 1125 Malvern Ave.

What do Babe Ruth, Al Capone and Tony Bennett have in common?

(They all played in Hot Springs, Arkansas!)










EXPERIENCE THE HISTORY OF AMERICA'S FIRST RESORT 510 Central Ave. | Hot Springs National Park (501) 318-1717 • tgmoa.com





106 Lookout Point | 501-525-5666 Matel6.com/en/motels.ar.hot-springs. 8891.html?ncr=true

SOUTHWEST

MOUNTAIN VALLEY SPRING COMPANY

Home of the famous Mountain Valley Spring Water. **150 Central Ave.** mountainvalleyspring.com

MURALS

Artistic murals can be found all around Hot Springs. **hotsprings.org**

NATIONAL PARK DUCK TOURS

Amphibious vehicles known as "ducks" take visitors on tours of the city and Lake Hamilton. **418 Central Ave. - rideaduck.com**

NORTHWOODS TRAIL SYSTEM Bike trails for all skill levels.

northwoodstrails.org

OAKLAWN RACING CASINO RESORT

One of Arkansas's top tourist destinations; offers world-class Thoroughbred racing and casino gaming along with a newly opened hotel, spa and event center. & 2705 Central Ave. oaklawn.com

OUACHITA NATIONAL FOREST

Established in 1907, this is the south's oldest and one of the largest (1.8 million acres) national forests.

Office headquarters at 100 Reserve St.

PARADISE COVE MARINA

Rentals include pontoon boats, tubes and skis. 1300 Airport Rd.

PIRATE'S COVE ADVENTURE GOLF

Two challenging 18-hole miniature golf courses with caves, pirate ship, foot bridges and lots of water. 4612 Central Ave. piratescove.com

POCKET COMMUNITY THEATRE

Nonprofit community theatre group stages productions each year in 200-seat theatre. & **170 Ravine St. pockettheatre.com**

QUAPAW BATHS AND SPA

Spanish Colonial Revival bathhouse on Bathhouse Row renovated and reopened as a family-oriented spa featuring large-capacity pools with fountains and whirlpools. & **413 Central Ave. quapawbaths.com**

QUARTZ CRYSTAL MINES/ ROCK SHOPS

Hot Springs area mines allow visitors to dig for quartz crystals for a fee. Numerous area rock shops sell quartz and a wide variety of other rocks and minerals.

RILEY ART GLASS STUDIO

Two brothers own and operate Riley Art Glass Studio using age-old glass blowing techniques. Live demonstrations; studio open to the public. **710 W. Grand Ave. rileyartglass.com**

SLINGSHOT SPA CITY CAR RENTALS Rent a Roadster. 501-762-0011

slingshotspacity.com

STEINHAUS KELLER

A true German Rathskeller with an old-world grotto feel including a lush, pet-friendly biergarten, Bavarian food and wide German/ Euro bier selection. 801 Central Ave. steinhauskeller.com

SUPERIOR BATHHOUSE BREWERY

Microbrewery and restaurant located in the restored Superior Bathhouse on Bathhouse Row. Holds title as first brewery to be located inside a national park. **329 Central Ave.** superiorbathhouse.com

T-REX GO-KARTS/

LASER TAG/ROPES COURSE Go-kart track, laser tag and ropes course on corner of West Grand and Central avenues. 1115 Central Ave. • seehotsprings.com

T-REX JURASSIC GOLF

Indoor miniature golf. 501-520-1242 • 1115 Central Ave.

TINY TOWN

Fascinating miniature village. 374 Whittington Ave. tinytowntrains.com

VALLEY STREET SKATE PARK

5,000-square-foot skate park with rails, ramps and half pipes. **411 Valley St.**

THE WINERY OF HOT SPRINGS

Winery store offering a selection of Arkansas wines, as well as juices, jellies, home decor and more. Also owns Bathhouse Row Winery at 220 Central Ave. **1503 Central Ave. hotspringswinery.com**





DEDICATED TO CUSTOMER SERVICE

Come relax and reconnect on secluded Lake Greeson. Our family is waiting to take care of yours.

- Log-Sided Lake-View Cottages with Hot Tubs and Fireplaces
- Full-Service Marina
- Party Barge, Jet Ski and Water Toy Rentals
- Pet Friendly



SELF CREEK LODGE & MARINA

Tri-Pennant Family of Resorts



(870) 398-5000 selfcreek@outlook.com SelfCreek.com () C

JESSIEVILLE

RON COLEMAN MINING

Dig your own crystals and enjoy a zipline across the mine. **b** 155 Crystal Ridge Ln. colemanguartz.com

KIRBY

BEAR CREEK CYCLE TRAIL

This trail, open to dirt bikes and ATVs, passes through Daisy State Park and two Corps of Engineers recreation sites on Lake Greeson. Off U.S. 70 - arkansasstateparks.com/daisy

DAISY STATE PARK

Located on the shore of beautiful Lake Greeson. & *** 103 E. Park Rd.** arkansasstateparks.com/daisy

SELF CREEK LODGE & MARINA

Casual luxury in lakeside cabins with a large marina store and dining area, boat storage and rentals including party barges and ski boats. **4192 U.S. 70 W. • selfcreek.com**

MAGNOLIA

CECIL TRAYLOR WILSON GARDEN

Located in the heart of downtown at the corner of Washington and Union streets.

COLUMBIA COUNTY COURTHOUSE

Domed, blond-brick building built in 1905 from a Renaissance Revival-style design by W.W. Hall. 1 Court Square

HARVEY C. COUCH HISTORICAL FOUR-ROOM SCHOOL HOUSE

Also known as the Calhoun Community School; oldest remaining four-room schoolhouse in Arkansas. **2385 Columbia Rd. 11 E.**

HISTORIC DOWNTOWN MAGNOLIA SQUARE

Home of the Magnolia Blossom Festival and World Championship Steak Cook-off in May. 211 W. Main St.

LAKE COLUMBIA

3,000-acre reservoir; fishing, water sports, full-service campsites and boat ramps available. **1260 Columbia Rd. 53, Waldo**

SOUTHERN ARKANSAS UNIVERSITY BRINSON FINE ARTS BUILDING

Award-winning building with active art gallery of works by national and international artists, faculty and students.

100 E. University St. web.saumag.edu

SQUARE PARK

Park and music venue on the Historic Downtown Magnolia Square. Home of the Albemarle Stage. **117 N. Jefferson**

MALVERN

DOWNTOWN MALVERN HISTORIC DISTRICT

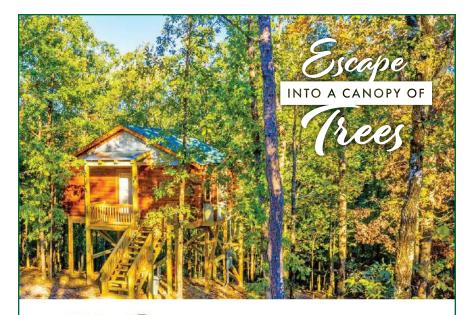
Boutiques, custom-dyed yarn shop, resale shops, vintage market and more. **Main Street**

HOT SPRING COUNTY MUSEUM/ THE BOYLE HOUSE Artifacts and memorabilia relating to local history.

302 E. 3rd St.

MALVERN CITY PARK

Baseball and softball fields, tennis courts and pavilions and Bank OZK Stage, a performance stage made of brick. **501-332-3638 1393 Martin Luther King Blvd.**





Watch wildlife, soak in a hot tub or grill something special for dinner surrounded by incredible views of the Ouachita Mountains — all from your own private place in the sky. Our treehouses are located only minutes away from Hot Springs National Park and the Northwoods Bike Trail.

- Plan Your Escape Today! -

Book your getaway at HotSpringsTreehouses.com

MALVERN COUNTRY CLUB

18-hole regulation-length golf course. 473 Clubhouse Ln. malverncc.com

MALVERN/HSC BOYS & GIRLS CLUB

Softball complex, soccer fields and basketball courts. 1840 W. Moline St.

OUACHITA RIVER WHITEWATER PARK

Training grounds of Olympic kayakers and river rescue teams. Boat ramp, walking trail, restrooms and pavilion available. **904 Riverview Dr.**

RITZ THEATRE

Once the second-longest-running movie theatre in the state, the Ritz Theatre is now deeded to Arkansas State University Three Rivers. A restoration project has begun to restore the Ritz for use as a multi-purpose academic and entertainment venue. **213 S. Main St.**

ROCKPORT UNITED

METHODIST CHURCH Established in 1809, the church claims the title of the "Oldest Church West of the Mississippi." 1779 Lodge St.

MCNEIL

LOGOLY STATE PARK

Arkansas's first environmental education state park. & @ 2370 Columbia Rd. 47 arkansasstateparks.com/logoly

MENA

COSSATOT RIVER

Scenic river begins in the Ouachita Mountains southeast of Mena and flows south for about 26 miles to Gillham Lake; at limited times, it offers the state's most challenging whitewater. **1980 U.S. 278**

JANSSEN PARK

This 10-acre community park is host to an 1851 log cabin rumored to have been used as a hideout by the notorious Jesse James and was also used as a hospital, post office and city hall during its lifetime. & Off 7th Street visitmena.com

MCMILLAN PARK

Swimming pool, large covered pavilion, picnic areas and the University of Arkansas Rich Mountain baseball and softball fields. **1205 Vivian St.** visitmena.com

MENA ART GALLERY

The Mena Art Gallery is the center of Mena's Art District. 607 Mena St. menaartgallery.org

MENA DEPOT MUSEUM

AND VISITOR CENTER Visitor information, local history museum and art gallery featuring works of local artists in restored train depot. & 524 Sherwood Ave. visitmena.com

SOUTHWEST

OUACHITA LITTLE THEATRE

Watch talent come to life through compelling characters, costumes and sets. 610 Mena St. ouachitalittletheatre.org

OUACHITA NATIONAL RECREATION TRAIL

Stretches for 223 miles across the Ouachita National Forest from near Talihina, Oklahoma, to Pinnacle Mountain State Park near Little Rock. Longest trail in the Ouachita National Forest; portions of the trail have been named an EPIC route by IMBA (International Mountain Bicycling Association).

QUEEN WILHELMINA STATE PARK

Located atop Rich Mountain along the Talimena National Scenic Byway. & & 3877 AR 88 W. queenwilhelmina.com

TALIMENA NATIONAL SCENIC BYWAY

Beginning at Mena, this 54-mile scenic byway stretches across the crests of the forested Ouachita Mountains to Talihina, Oklahoma. **AR 88**

arkansas.com/mena/motoring/ talimena-scenic-byway

TAPLEY PARK

Features baseball, softball and soccer fields and more. **U.S. 71 N. - visitmena.com**

WOLF PEN GAP

System of loop trails at varied levels of difficulty in the Ouachita National Forest intended for all-terrain vehicles and dirt bikes. **479-394-2382**

MOUNT IDA

CRYSTAL MINES/GEM, MINERAL AND ROCK SHOPS

Dotted all along the highway in and around Mount Ida, home of the World Championship Quartz Crystal Dig. &

arkansas.com/mount-ida

HERITAGE HOUSE MUSEUM OF MONTGOMERY COUNTY

Exhibits with artifacts related to county history; quartz crystal and minerals exhibit. & **819 Luzerne St. - hhmmc.org**

LAKE OUACHITA VISTA TRAIL (LOVIT)

Great for hiking and mountain biking. Contains some 45 miles of hiking and mountain biking trails along the shores of Lake Ouachita, running through private resorts and public campgrounds. Listed as an EPIC ride by IMBA (International Mountain Bicycling Association). Off U.S. 270 W. Iakeouachitavistatrail.org

MONTGOMERY COUNTY

FRONT PORCH STAGE Free performances of bluegrass, gospel, country and other music on various Saturdays, May - October. Courthouse Lawn in downtown Mount Ida frontporchstage.org

MOUNTAIN HARBOR RESORT & SPA

Destination resort offers full rental fleet, marina and store, lake cabins, motel rooms, condos, dining, horseback riding, swimming pools and luxury spa. 994 Mountain Harbor Rd. mountainharborresort.com

OUACHITA ARTISTS GALLERY AND STUDIO

Art guild, gallery and studio promoting the arts in the community and featuring a changing array of fine art and finely crafted items from local artists. **135 S. West St. • ouachitaartists.org**

OUACHITA NATIONAL

RECREATION TRAIL See listing under Mena.

WOMBLE TRAIL

Great for hiking and mountain biking. Listed as an EPIC ride by IMBA (International Mountain Bicycling Association). 35 miles point to point with 8-mile loop at northeastern terminus. mtbproject.com/trail/5415823/ womble-trail-imba-epic

MOUNTAIN PINE

LAKE OUACHITA STATE PARK Located on the eastern end of Lake Ouachita and surrounded by Ouachita National Forest. Boating, fishing, scuba diving and swimming an could be the 40.000 core location by the sufference of the 100 core of the 100 core of the 100 core of the sufference of the 100 core of the 1

and surrounded by Ouachita National Forest. Boating, fishing, scuba diving and swimming are popular on the 40,000-acre lake with numerous islands and pristine shorelines. & * 5451 Mountain Pine Rd.

arkansasstateparks.com/lakeouachita



MURFREESBORO

CRATER OF DIAMONDS STATE PARK

North America's only diamond-bearing site open to the public where you can prospect for and keep the gems you find. 🕹 🏶 209 State Park Rd. craterofdiamondsstatepark.com

KA-DO-HA INDIAN VILLAGE

Features include an on-site museum with Caddo artifacts and a Trading Post gift shop. & 281 Kadoha Rd. - caddotc.com

LAKE GREESON

7,260-acre Corps of Engineers impoundment known for its bass, striped bass and crappie fishing. Several Corps recreation areas, a state park and private resorts are located around the lake & AR 27 N.

NASHVILLE

1912 E.A. WILLIAMS CHAPEL AND MUSEUM

This museum is located in a historic 1912 Presbyterian Church. The building is on the National Register of Historic Places and inside you can learn about the history of Howard County. The museum is run by the Howard County Historical Society, which also runs the Old City Hall, the Old Fire Station and the Continental Trailways Bus Station. 118 S. 2nd St.

NASHVILLE CITY PARK

Sports and recreation complex and park. 1301 W. Johnson St. nashar.org/city-park

NORMAN

CADDO INDIAN MEMORIAL AND RIVER WALK

Historic Caddo Indian burial ground with walking trail and wildflower garden along the Caddo River. AR 8 E.

PINE RIDGE

LUM AND ABNER MUSEUM AND JOT 'EM DOWN STORE

Features memorabilia relating to the popular 1930s-40s radio team, Lum and Abner, and local history. 4562 AR 88 - lum-n-abner.com

PRESCOTT

NEVADA COUNTY DEPOT MUSEUM

Restored 1911 railroad depot contains exhibits on Civil War, agriculture, railroads, county history and Native American artifacts. & 403 W. 1st St. depotmuseum.org

PRESCOTT RACEWAY PARK 1/8-mile drag racing track.

5121 AR 53 • prescottraceway.net

RISON

PIONEER VILLAGE

Historical buildings on display at the old country fairgrounds; the old church and historic houses are used as a venue for weddings, receptions and more. 200 Yaney Dr.

SHERIDAN

B-17 MEMORIAL PARK

The memorial site honors the nine airmen whose Boeing B-17F Flying Fortress crashed in Sheridan in 1943 and is located at the crash site of the World War II bomber. 1836 Grant 51

facebook.com/B17memorialparksheridan

GRANT COUNTY MUSEUM/ HERITAGE VILLAGE

Exhibits on local history and most extensive WWII vehicle collection in the nation. Depression-era cafe and other restored buildings, including a one-room schoolhouse and post office. 521 W. Shackleford St. grantcountymuseumar.com


JENKINS' FERRY

BATTLEGROUND STATE PARK Interprets the last major Arkansas battle in the Camden Expedition of the Red River Campaign. & * 13 miles south of Sheridan on AR 46 arkansasstateparks.com/jenkinsferry

SMACKOVER

ARKANSAS MUSEUM

OF NATURAL RESOURCES Tells the story of Arkansas's natural resources with particular attention to the oil and brine industries and 1920s oil boom. 🗄 🏶 4087 Smackover Hwy. arkansasstateparks.com/ museumofnaturalresources



SOUTHWEST

TEXARKANA

1894 CITY MARKET & ART GALLERY

Beautifully restored historic building with local and regional art for sale. Location of the Second Saturday Market Days held every month. 105 Olive St., corner of Front and Olive streets 1894citymarket.com

ACE OF CLUBS HOUSE

Museum built in 1885 in the shape of a playing card "club suite." & 420 Pine St. texarkanamuseums.org

ARKANSAS MUNICIPAL AUDITORIUM

Check out the site that was host to Elvis Presley, Johnny Cash and Jerry Lee Lewis. 216 Walnut St.

ARKANSAS WELCOME CENTERS

Open 9 a.m. to 5 p.m., seven days a week (except for some holidays), and summer hours extended by one hour. 10000 I-30 E. 12555 N. State Line Ave. arkansas.com

BOBBY FERGUSON PARK

Texarkana's premier city park. 50th St.

DISCOVERY PLACE

Hands-on science and history exhibits for children 215 Pine St. texarkanamuseums.org

ENTERTAINMENT DISTRICT

A 14-block zone downtown where adults can consume adult beverages out-of-doors in approved containers. Drinks must be purchased from establishments within the entertainment district

FOUR STATES AUTO MUSEUM

Displays vehicles representing more than 100 years of auto manufacturing, along with auto-related items. 217 Laurel St. fourstatesautomuseum.org

FOUR STATES **ENTERTAINMENT CENTER**

Arena that features a variety of events each year. & 3700 E. 50th St. fourstatesfair.com

GATEWAY FARMERS MARKET

Local farmers market. E. 9th St. and Jefferson Ave.

HISTORIC PEROT THEATRE

Ornate, fully restored 1924 Saenger/Paramount Theater hosts top national/international performing artists, touring Broadway shows and special events. & 221 Main St. • trahc.org

HOLIDAY SPRINGS WATER PARK

Offers a lazy river, wave pool, 42-foot-high mega play structure for kids and several water slides. 5501 Crossroads Pkwy. holidayspringswaterpark.com

JEFFURSON DOG PARK

Enjoy some off-the-leash time with your furry friend. *** 1520 E. 12th St.**

KIDTOPIA PARK This community-built, multi-purpose playground was designed by kids for kids. 201 Oak St.

KOREA AND VIETNAM VETERANS AND FIREFIGHTERS MEMORIALS

Triangle Plaza located downtown at the corner of State Line Ave. and 7th St. 665 N. Stateline Ave.

MILLER COUNTY MEMORIAL

World War II memorial to soldiers of Miller County. 400 Laurel St.

MONUMENT PLAZA

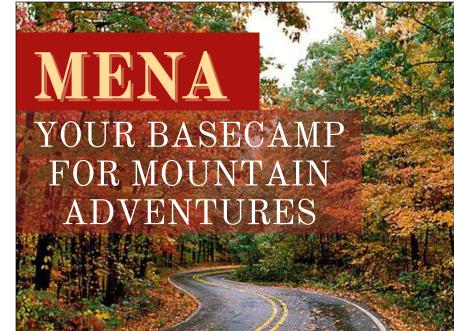
Tributes to World Wars I and II heroes. West side of Federal Courthouse/Post Office 500 N. State Line Ave. texarkana.org

MURALS

Murals can be found across the city. mainstreettexarkana.org

MUSEUM OF REGIONAL HISTORY

Exhibits include Caddo Indian artifacts and piano of native son Scott Joplin. 🕭 219 N. State Line Ave.







Mena Advertising & Promotion Commission visitmena.com | 479.394.8355

PHOTOGRAPHER'S ISLAND

Pose with one foot in Arkansas, the other in Texas. & **500 N. Stateline Ave.**

P.J. AHERN HOUSE

The Ahern house was designed in the Classical Revival style by the Burdsal Company based on a floor plan designed by Mr. and Mrs. Ahern. **403 Laurel St. texarkanamuseums.org**

SCOTT JOPLIN MURAL

Depicts life of Texarkana's Ragtime great and Pulitzer Prize winner Scott Joplin. **3rd and Main streets**

STATE LINE POST OFFICE

AND FEDERAL BUILDING Only U.S. post office that sits in two states. 500 N. Stateline Ave.

TEXARKANA REGIONAL ARTS CENTER

National/regional touring exhibits, lectures and classes for all ages; social and civic events. & **321 W. 4th St. • trahc.org**

TEXARKANA SYMPHONY ORCHESTRA Performing in the Perot Theatre. 421 Hickory St. texarkanasymphony.org

WASHINGTON

HISTORIC WASHINGTON STATE PARK

A 19th-century restoration village preserves Arkansas's Confederate capital from 1863-1865 and the state's largest collection of antebellum homes open to the public. Williams' Tavern Restaurant on site. & * 103 Franklin St. historicwashingtonstatepark.com

JAMES BLACK SCHOOL OF BLADESMITHING AND HISTORIC TRADES

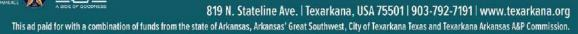
Promotes the art of bladesmithing. Students study this craft and more. This is a program of the University of Arkansas Hope-Texarkana. Historic Washington State Park 601 Lawrence St. uaht.edu/bladesmithing

WICKES

COSSATOT RIVER STATE PARK-NATURAL AREA

Extends for 12 miles along the wild and scenic Cossatot River and offers some of the state's most challenging whitewater. & & 1980 U.S. 278 W. arkansasstateparks.com/cossatotriver





arkansas.com 151



ALMA

ALMA AQUATIC PARK

Offers slides, diving boards, large swim area, covered wading pool and water play area. Adjacent park has picnic area, playground, disc golf and tennis courts. **731 City Park Rd. - almaarkansas.gov**

ALMA PERFORMING ARTS CENTER

"Bringing the Arts Alive" in the River Valley, booking top-name artists and theatrical performances. & **103 E. Main St. - almapac.org**

103 E. Main St. • aimapac.o

POPEYE STATUE

Bronze statue of everyone's favorite sailor man located in Popeye Park surrounded by fountains. Fayetteville Ave. • almachamber.com

ALTUS

ALTUS AREA COAL MINER'S MEMORIAL

Five monuments engraved with more than 2,500 names of area coal miners, with special homage given to those killed in mining accidents. & # 479-468-4191 Altus City Park, Franklin St.

ALTUS HERITAGE HOUSE MUSEUM

Original German-American State Bank, circa 1800s, with early coal mining equipment and local history. **479-468-1310 106 N. Franklin St.**

CHATEAU AUX ARC VINEYARDS AND WINERY

Opened in 2001 and includes wine tasting room. Fifth winery to open in Arkansas since Prohibition, and the first and only winery in Arkansas to be owned and operated by a woman. At that time, Audrey House was the youngest winery owner in the world. 100% Arkansas-grown vintages. Picturesque retreat for those looking to reconnect with the world of splendor around them over a glass of international-award-winning Arkansas wine. **8045 Champagne Dr. - chateauauxarc.com**

MOUNT BETHEL WINERY

Historic cellar showcases the more than 100-year-old tradition of wine-making, bottling and tasting, plus tours and gift shop. 5014 Mount Bethel Rd. - mountbethel.com

POST WINERY

Fifth-generation, family owned and operated vineyard and winery offering tours, wine and juice tastings, grape-related gift shop, retail sales and visitor center. **1700 St. Mary's Mtn. Rd. postwinery.com**

ST. MARY'S CATHOLIC CHURCH

Listed on the National Register of Historic Places, this 1902 Roman Basilica-style church is known for its paintings and ornate goldleaf work. 5118 St. Marys Ln. • stmarysaltus.org

BEAVER

HISTORIC BEAVER BRIDGE

A rare example of a suspension bridge in Arkansas. Built in 1943, it is still in use today. & **AR 187.**

BELLA VISTA

BELLA VISTA HISTORICAL MUSEUM

Museum features Bella Vista's history from the summer resort days of 1915-1952 through the present. It is a beautiful city of 26,000 residents. 1885 Bella Vista Way (U.S. 71) bellavistamuseum.org

MILDRED B. COOPER MEMORIAL CHAPEL

Designed by famed Arkansas architect E. Fay Jones, this awe-inspiring structure built of steel, glass and wood accentuates its natural environment, creating an ideal place for a wedding or quiet meditation. &

504 Memorial Dr. - cooperchapel.com

VETERANS WALL OF HONOR

Historic timeline on bronze plaques chronicling significant military events; 4,500+ granite tablets display hand-carved names of veterans around fountain in the center of monument. **103 Veterans Way**

BENTONVILLE

21C MUSEUM HOTEL

Boutique hotel with 104 rooms, contemporary art museum and cultural civic center is also home to The Hive restaurant led by award-winning chef Matthew McClure. & 200 NE "A" St. 21cmuseumhotels.com/bentonville

8TH STREET MARKET

Community-focused food hub with farmers market, food truck park, merchants such as Bike Rack Brewing Co., Markham & Fitz, Hillfolk, Cocoon Yoga Lab and YeYo's Mexican Grill, located at Brightwater: A Center for the Study of Food. 801 SE 8th St. 8stmarket.com

ARKANSAS WELCOME CENTER

Offers free Westrock coffee and Wi-Fi. Open 9 a.m. to 5 p.m., seven days a week. Summer hours extended by one hour. Closed New Year's Day, Easter, Thanksgiving Day, Christmas Day and a half-day Christmas Eve. **479-855-3111 + U.S. 71 N.**

arkansas.com/arkansas-welcome-centers

BENTONVILLE BREWING CO.

New large tasting room with extended outdoor seating and children's play area; onsite restaurant and food trucks; core brews and specialty beers available in bars and restaurants throughout NWA. **479-903-7330 - 901 SW 14th St. bentonvillebrewing.com**

BRIGHTWATER: A CENTER FOR THE STUDY OF FOOD

World-class food learning and cultural center offering academic and career training in the culinary arts, food systems, traditional and artisanal food crafts and entrepreneurial development. 801 SE 8th St. brightwater.org

CLIMB BENTONVILLE

Premiere yoga, fitness and rock climbing facility with more than 16,000 square feet of boulder, lead, top rope and kids climbing areas and more than 25 auto belays. Also offers classes, group events and memberships.

801 SW 14th St. = theclimbgyms.com

COMPTON GARDENS

Offers exhibits about the life of Dr. Neil Compton, a conservationist who was instrumental in the preservation of the Buffalo National River; unique rental space for conferences, workshops, retreats, intimate weddings and private events. **312 N. Main St. - peelcompton.org**

CRYSTAL BRIDGES MUSEUM OF AMERICAN ART

Museum's permanent collection spans five centuries of American art along with temporary exhibitions in a building nestled on 120 acres of Ozark landscape with amenities including a restaurant, museum store, library, 5 miles of trails and a Frank Lloyd Wright house preserved and relocated to the grounds. & **600 Museum Way - crystalbridges.org**

THE MOMENTARY

A new contemporary art space satellite to Crystal Bridges Museum of American Art. Situated along the Razorback Regional Greenway near 8th Street Market, a decommissioned 63,000-square-foot cheese factory was transformed into a multidisciplinary space for visual and performing arts, culinary experiences, festivals, artists-in-residence and more. The mission of the Momentary is to champion contemporary art's role in everyday life. **479-367-7500 - 507 SE E St. themomentary.org**

MUSEUM OF NATIVE AMERICAN HISTORY

Visitors are greeted by a woolly mammoth skeleton, then exhibit rooms that span five different periods arranged in chronological order of Indian history from all of the Americas with free admission and audio wands for self-guided tours. Virtual tours and events now available. & **202 SW "O" St. • monah.us**

PEEL MANSION MUSEUM AND HERITAGE GARDENS

AND HENTINGE GANDENS locoic Italianate Victorian mansion, built in 1875 by Col. Samuel West Peel as a symbol of his love for his wife, contains formal Victorian gardens, relocated pre-Civil War Andy Lynch log cabin and museum store. Available for tours and corporate events. **400 S. Walton Blvd.** peelcompton.org

QUIVER ARCHERY RANGE

A 70-meter outdoor range with 20 archery lanes. Professional staff provide individual instruction. Archery lanes available for hour session reservations as well as annual memberships for individuals and families. Rentals available for local archery clubs, private parties, events and retreats. **1701 SW F St. - peelcompton.org**

SCOTT FAMILY AMAZEUM

A 50,000-square-foot family discovery center and learning laboratory featuring interactive and engaging science, technology, engineering, art and math activities including a tinkering studio, tree-inspired climbing canopy, indoor water area, full-size semi-truck and an acre of outdoor space. **1009 Museum Way - amazeum.org**

SLAUGHTER PEN BIKE PARK

More than 40 miles of single-track designed by two of the premier trail builders in the country: IMBA and Progressive Trail Design. **203 NE 3rd St. • oztrailsnwa.com**

URBAN FOREST AXE HOUSE

World Axe Throwing League-trained instructors take you step by step through the technique of throwing an axe, then help guide you through many different games and challenges. **1706 SE Walton Boulevard Ste. 12 urbanforestaxe.house/bentonville**

THE WALMART MUSEUM

A free, family-friendly museum including interactive exhibit galleries telling the story of Sam Walton's humble origins and the growth of Walmart to become the world's #1 retailer. Museum includes a working dime store and a 50s-style soda fountain. &

105 N. Main St. • walmartmuseum.com

BERRYVILLE

CARROLL COUNTY HERITAGE CENTER

Artifacts from Carroll County housed in the 1880 brick courthouse which has three stories of history, plus striking twin towers. See the actual courtroom used until 1975 and a genealogy library. **403 Public Square • berryville.com/** carroll-county-heritage-museum

COSMIC CAVERN

Guided, 1.25-hour tour of unique cave formations and two bottomless lakes plus gemstone mining and wild cave tours. **6386 AR 21 N.** cosmiccavern.com

MEMORY LANE MUSEUM

Memorabilia from early 1900s to 1960s, including signs, gas pumps, glassware, toys, automotive and amusing items. & 645 AR 62. memorylaneberryville.com

SAUNDERS MUSEUM

Extensive collection of firearms, including antique and unusual pieces. Also knives, Victorian clothing, accessories, textiles and furniture. **113 E. Madison Ave.**

berryville.com/saunders-museum

BOONEVILLE

ARKANSAS TUBERCULOSIS SANATORIUM MUSEUM

Opened in 1910 as a tuberculosis treatment facility, the building has excellent examples of Art Deco, Colonial Revival and Craftsman architecture, and the museum displays photos, artifacts, patient and staff memorabilia. **479-675-2666 • 256 Carey Rd.**

BLUE MOUNTAIN LAKE

A favorite spot for fishing, swimming and water-skiing with five Corps of Engineers recreation areas and an overlook. 479-947-2372 + 10152 Outlet Park Rd.

BLUE MOUNTAIN WILDLIFE DEMONSTRATION AREA

Located on the west end of Blue Mountain Lake, the area offers a world-class bird dog field trial area with facilities open to the public for dog training, plus trails for hiking, bird watching and riding. * 479-947-2372 10152 Outlet Park Rd.

JACK CREEK RECREATION AREA

Offers campsites, scenic swimming hole, group pavilion, hiking and picnicking. & * 479-675-3233 - Jack Creek Rd.

JOHN PAUL MCCONNELL EXHIBIT

Honoring John Paul McConnell, U.S. Air Force Chief of Staff from 1965 to 1969 who was called "The Airman's General." Located in the public library.

479-675-2735 • 419 N. Kennedy

KNOPPERS FORD RECREATION AREA

Offers natural pool, fishing, camping and equestrian, multi-use and hiking trails. **479-675-3233 - Off AR 116**

BOXLEY

BUFFALO NATIONAL RIVER

The nation's first national river meanders through the Ozarks for almost 135 miles and offers towering limestone bluffs, easy water and whitewater rapids, historic homesteads, canoe/kayak outfitters, campsites, hiking and horseback riding trails, and cabin rentals. **870-439-2502** - nps.gov/buff

CENTERVILLE

CENTERVILLE DRAGWAY

Experience some of Arkansas's best drag racing action. **10329 Dragstrip Ln.** centervilledragway.com

CENTERVILLE SUPER SPEEDWAY

"The Outlaw Track of The South" features racing modified stocks, street and hobby stocks, and factory stocks on a .25-mile oval clay track from mid-March to late October. **10151 Speedway Ln. facebook.com/centervillesuperspeedway**

CHARLESTON

BELLE MUSEUM AND CHAPEL

Devoted to the history of Charleston and Franklin County through artifacts and family history in a chapel built in 1920 that still serves a church. **479-965-2269 • Main Street aboutcharleston.net**

A town of beauty, art & culture in Northwest Arkansas

Plan your next trip today!

visitbentonville.com 479.271.9153

Follow us to learn more.





NATIONAL COMMEMORATIVE SITE

Located in front of Charleston Middle School the monument honors the Public School District of Charleston as the first public school to integrate in the South. 125 W. Main St.

aboutcharleston.com

CLARKSVILLE

HORSEHEAD LAKE RECREATION AREA This 98-acre lake offers swimming, campground, picnicking and bathhouse. * 479-754-2864 • Off AR 164

JOHNSON COUNTY HISTORIC SITES

Brochure available at chamber office for 18 structures listed on the National Register of Historic Places. 101 N. Johnson clarksvillejocochamber.com

JOHNSON COUNTY HISTORICAL

SOCIETY HERITAGE CENTER Genealogy records are available, and historical artifacts are on display. 131 W. Main St. johnsoncountyhistory.org

LAKE LUDWIG

Offers swimming, boating, picnicking, fishing and water-skiing; wheelchair accessible. 5 & 479-754-2864 - CR 3451/CR 77

NITE LITE OUTDOORS

Outdoor catalog showroom featuring hunting, fishing and camping supplies with an expanded big-game exhibit.

218 Massengale Road huntsmart.com

OZARK HIGHLANDS NATIONAL RECREATION TRAIL

Hiking trail roams across the highlands of the Ozark National Forest for 270 miles, from Lake Fort Smith State Park to Tyler Bend and across the Sylamore Ranger District, with more than 34 miles of this trail traversing northern Johnson County, intersecting with the Ozark Highlands. National Scenic Byway (AR 21) at Ozone ozarkhighlandstrail.com

PLEASANT HILL SHOOTING RANGE

Two ranges: rifle range is 100 yards long and pistol range is 50 yards long; visitors need to bring their own targets. 479-754-2864 - AR 21 N.

SPADRA WATERFRONT MARINA

Offers boat storage and repair, RV sites with full hookups, fishing boat and pedal boat rentals, live bait and fishing tackle, guided fishing trips, picnic area, beautiful views and children's playground. 700 Marina Dr. - facebook.com/

spadrawaterfrontmarina

UNIVERSITY OF THE OZARKS WALTON FINE ARTS CENTER

Hosts university theatrical productions as well as nationally known performers and speakers through the Walton Arts and Ideas Series. The Stephens Gallery is home to glass and ivory-carving collections, as well as monthly art exhibitions.

415 N. College - ozarks.edu

WOLF PEN RECREATION AREA

Located on the scenic Mulberry River with primitive camping, picnic facilities, canoe launch and fishing; open year-round. * 479-754-2864 • Off AR 215

DARDANELLE

COUNCIL OAK

Massive 400- to 500-year-old white oak tree where Gov. Robert Crittenden and Black Fox of the Cherokee Nation signed the April 1820 Treaty giving land south of the Arkansas River to the Arkansas Territory; a Millennium Landmark Tree of Arkansas. 🗄 🄹

479-229-3328 . N. Front St.

DARDANELLE ROCK

Legendary rock formation rises near the Arkansas River bank; used as a lookout point by Native Americans and later by Confederate soldiers. 479-229-3328 . N. Front St.

HISTORIC MURAL

A 1937 Works Project Administration project depicting life in rural Arkansas located at Dardanelle Post Office. **103 N. Front St.** uca.edu/postofficemurals/dardanelle

HOLLA BEND NATIONAL WILDLIFE REFUGE

Located along the Arkansas River, the refuge protects more than 7,000 acres of bottomland hardwoods and wetlands, providing habitat for wintering waterfowl, bald and golden eagles, and migratory song birds. Wildlife driving tour with information panels offered. & *

10448 Holla Bend Rd. - fws.gov/hollabend

MOUNT NEBO STATE PARK

Civilian Conservation Corps-built mountaintop park with cabins, tennis courts, pool, campground, visitor center, hang gliding area, group pavilions, trails and historic Cornwell House. Reservations: 479-229-3655 16728 W. AR 155 arkansasstateparks.com/mountnebo

DOVER

DREWRY FARM AND ORCHARDS Peaches (June-August), certified honey and honey bees, hives, pumpkins, non-GMO seasonal produce and quality hay available. 479-857-0869 • 267 Vaughns Cir.

ILLINOIS BAYOU RIVER

A popular canoeing and fishing river; the only bayou in the country featuring Class II/III whitewater.

LONG POOL RECREATION AREA

Large natural pool on Big Piney Creek with picturesque bluffs, fishing, hiking, swimming, camping and whitewater canoeing. 479-284-3150 • Off Scenic Byway 7 N.

ELM SPRINGS

KYYA

Home of Arkansas Craft Chocolate. Kyya is a bean-to-bar manufacturer of chocolate bars, gourmet chocolate spreads, single origin syrups, bonbons and cocoa powder. Manufacturing and retail shop. 278 N. Elm St. - kyyachocolate.com

STEELE STEVENS HERITAGE PARK

This free, living history park is now home to reenactments and a variety of events, plus see the springs, the minnow farm and enjoy the picnic areas. 106 Water Ave. nwalandtrust.org/steele-stevens

EUREKA SPRINGS

1886 CRESCENT HOTEL AND SPA

Landmark hotel from the Gilded Age with 72 historic guest rooms, Crystal Dining Room, New Moon Spa & Salon, concierge and bellman service, swimming pool, hot tub and acres of manicured gardens. 75 Prospect Ave. - crescent-hotel.com

AVIATION CADET WORLD

Highlights cadet history from 1917-1968 with hands-on experiences, gift shop, plus static displays such as F-105F/G, F-100F, Marine Corps F-5, T-33 jet trainer and the only T-29 flying classroom, T-34 primary trainer and F-16 Simulator. & ✿ 1 CR 2073 (Onyx Cave Rd.) aviationcadet.org

BASIN PARK HOTEL

Ranging from relaxation in Spa 1905, to cocktails in Jack Rabbett's Whisky Bar, music at the Balcony Bar and Restaurant, or thrilling ghost tours, Basin Park has it all in the center of Eureka Springs. 12 Spring St - basinpark.com

BELLE OF THE OZARKS/ BEAVER LAKE CRUISES

Twelve-mile cruise on Beaver Lake with informative narration of lake history and attractions, including Beaver Dam, a bald eagle's nest and more than a dozen points of interest. Eagle watch cruises in October. 🕹 🏶 4024 Mundell Rd. - estc.net/belle

BLUE SPRING HERITAGE CENTER

Historic Blue Spring, a stop on the Trail of Tears, pours 38 million gallons of water each day into its trout-stocked lagoon and serves as a premier wedding location; also has historic film, garden paths and Bluff Shelter. 1537 CR 219 bluespringheritage.com

CARNEGIE PUBLIC LIBRARY

Funded by philanthropist Andrew Carnegie and built in 1912, this public library listed on the National Register of Historic Places is a classical Revival-style building constructed of locally quarried stone. 🕹 🏶 194 Spring St. - eurekalibrary.org

CORNERSTONE BANK/HISTORIC BANK OF EUREKA SPRINGS MUSEUM

Working bank chartered on May 4, 1912, houses the Bank of Eureka Springs Museum, containing most of its original furniture and fixtures, brass teller cages, pot-bellied stove, candlestick telephones and many other turn-of-the-20th-century items. 70 S. Main St. - cs.bank

CRESCENT HOTEL GHOST TOUR

Nightly tours of one of America's most haunted hotels, the 1886 Crescent Hotel and Spa, featured on numerous national television programs for its paranormal activities. Tickets must be purchased in advance at reserveeureka.com. 75 Prospect Ave.

americasmosthauntedhotel.com

EUREKA SPRINGS AND

NORTH ARKANSAS RAILWAY Train excursion and dining car rides with lunch and dinner served aboard Eurekan Dining Car. Visit historic depot, snack bar and gift shop. 299 N. Main St. - esnarailway.com

EUREKA SPRINGS


DOWNTOWN HISTORIC DISTRICT On National Register of Historic Places, district contains Victorian homes, historic hotels, spas, springs, outdoor fun, world-class restaurants, stunning architecture, unforgettable B&Bs, unique wedding locales and more than 100 locally owned shops *

479-253-7333 eurekasprings.org

EUREKA SPRINGS GALLERY ASSOCIATION

Consists of more than 30 art galleries representing more than 1,000 local, regional, national and international artists and fine craftspeople. 1 Basin Spring Ave.

artofeurekasprings.com




Cosmic Cavern

- 2 Lakes
- Rock Shop
- Wild Tours Available

6386 Highway 21 N Berryville, AR 72616

870.749.2298

CosmicCavern.com info@cosmiccavern.com



EUREKA SPRINGS HISTORICAL MUSEUM

See relics from Eureka Springs' historic past, including documents, clothing, mementos, photographs, furniture, research and genealogy files. **95 S. Main St.**

eurekaspringshistoricalmuseum.org

EUREKA SPRINGS TROLLEY SYSTEM

AND VISITOR WELCOME CENTER Styled after colorful, turn-of-the-century counterparts, the trolley is a fun way to travel around the city. 137-A W. Van Buren (U.S. 62 W.)

eurekatrolley.org

FRISCO SPORTING CLUB

Play cornhole, horseshoes, giant chess or checkers, Jenga, bocce ball (located at the swimming pool) or hatchet throwing, or test your skill at the Daisy Red Ryder Shooting Range. Relax on the Frisco swings or around the fire with some smores. Open daily. Located behind the Crescent Hotel. **75 Prospect Ave. - crescent-hotel.com**

THE GREAT PASSION PLAY

Portrayed by a dramatic cast and live animals, this drama depicts the last week of Christ's life on Earth, performed May-October. Also visit Christ of the Ozarks statue, Holy Land Tour, Sacred Arts Museum, world-renowned Bible Museum, buffet restaurant, mountain bike trails and gift shops on the grounds.

935 Passion Play Rd. - greatpassionplay.org

INTRIGUE THEATER

Performed in the historic Gavioli building, a 19th-century paranormal performance by illusionist Sean-Paul and medium Juliane with special guests from the "other side." Now in its 10th season. The duo has been seen on national TV shows like "Penn & Teller Fool Us," "Masters of Illusion" and "America's Got Talent." They have also performed at the Magic Castle in Hollywood. **80 Mountain St. • intriguetheater.com**

KEELS CREEK WINERY

Produces a wide selection of wines from Keels Creek Vineyards and other Arkansasgrown grapes with tasting room located in a Spanish-style building shared with art gallery of regional artists. & **3185 E. Van Buren** keelscreek.com

LAKE LEATHERWOOD PARK

MYRTIE MAE'S CAFE

Located within the Inn of the Ozarks, Myrtie Mae's provides a family-style atmosphere with views of the beautiful Ozark Valley. Come in for daily specials, homemade desserts and our famous Ozark Fried Chicken. **207 W. Van Buren** mvrtiemaes.com

ONYX CAVE

Radio-guided tours of underground rooms and unique formations. Ramp access to cave and gift shop. Plus, take a photo in front of the amethyst angel wings and try out the new axe throwing room. **338 Onyx Cave Ln. onyxcaveeurekasprings.com**

OPERA IN THE OZARKS AT INSPIRATION POINT

Presents three fully staged operas during its summer opera festival and features outstanding young artists from across the U.S. & 16311 U.S. 62 W. opera.org

OZARK MOUNTAIN ZIPLINES

Soar through the air from up to 200+ feet high, with cable lengths of up to 1,800 feet long over beautiful Ozark hardwood trees and limestone cliffs for two hours of fun. **208 W. Van Buren ziplineeurekasprings.com**

PIVOT ROCK AND NATURAL BRIDGE

Unusual geological formations deep in the forest; nature trails. **479-253-8860 Pivot Rock Rd. off U.S. 62 W.**

QUIGLEY'S CASTLE

The Ozarks' strangest dwelling with two-story tropical plants, birds and fish living naturally indoors, plus butterfly, rock and arrowhead collections beyond imagination. On National Register of Historic Places. Open March through November. **274 Quigley Castle Rd. - quigleyscastle.com**

SPIRITS OF THE BASIN TOUR

Tour the roof down to the hidden limestone cave and hear tales of legendary ghosts of the 1905 Basin Park Hotel ... including a special "spirits" taste at the end. Tickets available in hotel lobby and online at reserveeureka.com. **12 Spring St. • spiritsofthebasin.com**

ST. ELIZABETH'S CATHOLIC CHURCH

Enter through the bell tower to see this historic 1904 church. Listed in "Ripley's Believe It or Not." **479-253-2222 30 Crescent Dr.**





Explore the interactive experiences in science, technology, engineering, art, and math at the Scott Family Amazeum. It's your destination for a family play-cation.



I-49 Exit 88 E Central Ave. | 1009 Museum Way | Bentonville, AR | 479-696-9280 | amazeum.org 🛛 🕑 💕 🚯 D



Inn of the Ozarks 207 W. Van Buren Eureka Springs, AR 72632 Reservations: 877.835.0509 InnoftheOzarks.com

Wherever Life Takes You, Best Western is There.® Each Best Western[®] branded hotel is independently owned and operated





The only thing more impressive than the view is the value.

Eureka Springs' only full-service resort is also one of the best values in town. Visit our website **InnoftheOzarks.com** to preview all the amenities we have to offer, such as great dining, scenic views and entertainment on-site.



SUP OUTFITTERS

Stand-up paddle-boarding resource for Northwest Arkansas focusing on exploring Beaver Lake with certified SUP instructor, rentals, lessons, ECO Tours, sales and SUP yoga. **479-244-7380** sup-outfitters.com

THORNCROWN CHAPEL

Designed by noted Fayetteville architect E. Fay Jones, this non-denominational chapel soars skyward from an Ozarks woodland with extensive use of glass, making nature an integral part of the structure. & **12968 U.S. 62 W. • thorncrown.com**

TURPENTINE CREEK WILDLIFE REFUGE

Go wild for wildlife! In the Ozark Mountains on 459 acres and home to a variety of exotic and native animals, this nonprofit, ethical animal tourism destination offers educational daily tours, as well as an Africa in the Ozarks experience in some of the wildest lodging accommodations in the state. & 239 Turpentine Creek Ln. turpentinecreek.org

TURTLE BACK RIDGE

Family fun amusement park with go-karts, putt putt golf, batting cages and arcade games. **3173 E. Van Buren - turtlebackpark.com**

FAYETTEVILLE

ARKADIA RETROCADE

\$5 cash admission at the door, then all retro arcade games are free to play. **1478 N. College Ave.** facebook.com/arkadiaretrocade

ARKANSAS AIR AND MILITARY MUSEUM

History of Arkansas aviation through original artifacts and memorabilia along with displays ranging from the golden age of aviation to the jet age and include airplanes and helicopters, all housed in a vast, wood hangar that was former headquarters for one of the United States' many aviator training posts during WWII. **4290 S. School Ave.**

arkansasairandmilitary.com

ART VENTURES

Contemporary galleries for adults and children that showcase regional art and host national and international exhibitions. Exhibitions change frequently; opening night receptions coordinated with downtown Fayetteville's First Thursday art walk. **20 S. Hill Ave. artventures-nwa.org**

ARTS LIVE THEATRE

Children's theatre offering programs and education for youth, including acting, set design, vocal and improv classes for ages 5-18, as well as main stage productions. 818 N. Sang Ave. • artslivetheatre.com

BOSTON MOUNTAIN BREWING

Craft brewers who focus on cultivating the spirit of enjoyment within a diverse community. 121 W. Township St. facebook.com/bostonmountainbrewing

BOTANICAL GARDEN OF THE OZARKS

Features 6.5 acres with 12 themed gardens, including the region's only butterfly house, wedding and event facilities, educational programs and trailhead for multi-use trail around Lake Fayetteville.

4703 N. Crossover Rd. - bgozarks.org

COLUMBUS HOUSE BREWERY

A three-barrel brew house located just off the Razorback Regional Greenway. Call for tours. **701 W. North St. - columbushousebrewery.com**

CRISIS BREWING COMPANY

A local, small-batch microbrewery named for the owner's midlife crisis. 210 South Archibald Yell Blvd. crisisbrew.com

DOWNTOWN FAYETTEVILLE

Downtown district features entertainment hub of Dickson Street, historic square and University of Arkansas campus. Offers seasonal farmers market, outdoor music, arts, crafts and gallery shows, popular plays and concerts at Walton Arts Center, unique shopping opportunities, renowned restaurants and bars and Outdoor Refreshment Area. **21 S. Block Ave.** experiencefayetteville.com

FAYETTEVILLE ALE TRAIL

Self-guided beer tour to experience the awardwinning craft beer culture of the region with ale trail passport that can be stamped at each of the 10-plus breweries to receive commemorative bottle opener. **fayettevillealetrail.com**

FOSSIL COVE BREWING CO.

Visit tasting room or take a brewery tour. Popular offerings are the La Brea Brown and Paleo Ale. **1946 N. Birch Ave. fossilcovebrewing.com**

GULF COAST AXE HOUSE


Whether you are looking to have a unique date night, birthday party, bachelor/bachelorette party, team outing, corporate event or just a fun time out with friends, the team at the Gulf Coast Axe House will make sure you have a fun and unique experience throwing axes.3049 N. College Ave. gulfcoastaxehouse.com



YOUR TRAIL TO ADVENTURE RUNS THROUGH FAYETTEVILLE.

EFAYETTEVILLE

Plan Your Getaway at ExperienceFayetteville.com



a nonprofit arts organization usingart.org · 479.643.3185



using art to create a better world

© EPE, Inc. Reg U.S. Pat. & TM Off.


Chaffee Crossing Experience It Today!

Chaffee Crossing is a community on the rise where people can live, work, play, and explore every day of the year. Come experience all we have to offer and enjoy a place that has indoor and outdoor fun for everyone!



Historic District • Museums • Golf • Pickleball Amphitheater • Fishing Lakes • Outdoor Activities Cycling • Trails • Autocross • Nature Center and more!

f 0 in (479) 452-4554 • ChaffeeCrossing.com



HEADQUARTERS HOUSE MUSEUM AND GARDEN

Both Union and Confederate troops used this 1853 home as headquarters during the Civil War. Guided tours available; admission charged. Group tours and living history presentations by appointment. **118 E. Dickson St.** headquartershouse.org

KYYA

Home of Arkansas Craft Chocolate. Kyya is a bean-to-bar manufacturer of chocolate bars, gourmet chocolate spreads, single origin syrups, bonbons and cocoa powder. Enjoy drinks, artisan milkshakes and a retail shop. 160 E. Joyce, Suite 101 - kyyachocolate.com

MODERN MISSION

Uses latest laser tag equipment for indoor and outdoor battlefields for two teams to battle in four objective-based missions. Walk-in players welcome. Reservations needed for birthdays, groups or corporate events.

3484 E. Joyce Blvd. - modernmission.com

MOUNT SEQUOYAH RECREATION CENTER Features 32 private acres and multi-faceted space with lodging, dining, event, meeting and recreation space for the community and visitors.

150 N. Skyline Dr. - mountsequoyah.org

NATIONAL CEMETERY

One of 12 national cemeteries established by President Abraham Lincoln for remains of Union soldiers killed in the region. Also visit Confederate Cemetery at Rock St. and Willow St. 479-444-5051 • 700 Government Ave.

NORTHWEST ARKANSAS MALL

This premiere shopping center destination is home to 100 specialty stores, in addition to a food court, Dillard's and JCPenney department stores. 4201 N. Shiloh Dr.

northwestarkansasmall.com

OZARK CORN MAZE

Six-acre cornfield labyrinth offers seasonal fall family fun with two mazes, petting zoo, pumpkin patch, corn cannons, cow train ride and concessions. 2991 Dead Horse Mountain Rd.

ozarkcornmaze.com

SASSAFRAS SPRINGS VINEYARD AND WINERY

Enjoy exceptional wines inside the beautiful tasting room, under the covered patio next to the fireplace or on one of the many oversized decks. Wedding and event space also available. 6461 E. Guy Terry Rd.

sassafrasspringsvineyard.com

SKYDIVE FAYETTEVILLE

Experience beautiful views of Arkansas while traveling at 120 mph. 4500 S. School Ave. fayettefall.com

SYMPHONY OF NORTHWEST ARKANSAS (SONA)

Professional orchestra under the direction of Maestro Paul Haas, SoNA presents classical and pop concerts at Walton Arts Center and NWA area venues. & 217 E. Dickson St., Ste. 106 sonamusic.org

TERRA STUDIOS

A free wonderland of art and home to the world-famous Bluebird of Happiness®. Delight in the whimsical art park, buy unique gifts in the gallery of 100+ regional artists, enjoy a snack, play giant games, be creative in a mini-class or meditate at the labyrinth. 12103 Hazel Valley Rd. - usingart.org

THEATRESQUARED

Northwest Arkansas's only year-round professional theatre. 50,000-square-foot home unites two state-of-the-art theaters, dedicated rehearsal space, offices, education and community space, on-site workshops for scenery, props and costumes, eight dedicated guest artist apartments, outdoor terraces at three levels and an open-allday cafe/bar in the city's entertainment district. 477 W. Spring St. • theatre2.org

UNIVERSITY OF ARKANSAS

See Old Main, E. Fay Jones-designed Fulbright Peace Fountain and the former women's dormitory that is now an on-campus hotel and restaurant Inn at Carnall Hall and Ella's Restaurant. Other sites: Faulkner Performing Arts Center; Anne Kittrell Gallery, Arkansas Union; Fred and Marv Smith Exhibition Gallery, Vol Walker Hall; Mullins Library: Senior Walk, sidewalks inscribed with the names of graduates since 1876; Chi Omega Greek Theatre built in 1930 and Edward Durell Stone's Fine Arts Center built in 1950.

Along Arkansas & Maple streets - uark.edu

UNIVERSITY OF ARKANSAS SPORTS MUSEUMS

Visit the Tommy Boyer Hall of Champions Museum and Razorback Women's Sports Museum, both in Bud Walton Arena. Razorback Rd. - uark.edu

WALTON ARTS CENTER

Performing arts powerhouse, presenting major Broadway tours and hosting music, dance and theatre from around the world. & 495 W. Dickson St. • waltonartscenter.org

WEST MOUNTAIN BREWING COMPANY

On the historic downtown square, enjoy pizza and a wide selection of top-notch beers, or take a growler home with you. 479-442-9090 - 21 W. Mountain St.

FORT SMITH

ARKANSAS RIVER VALLEY NATURE CENTER

Interactive exhibits and educational programs showcase the nature, environment, history and unique features of the surrounding area. Multi-faceted and accessible for mobility impaired. Offers walking trail with interpretive signs. 8300 Wells Lake Rd. rivervalleynaturecenter.com

BASS REEVES STATUE

Located in Pendergraft Park downtown, this 25-foot work of art honors the illustrious lawman, believed to be the first Black U.S. deputy marshal west of the Mississippi. 479-783-8888 • 200 Garrison Ave.

BELLE GROVE HISTORIC DISTRICT

A 22-block area of restored homes and buildings showcasing Romanesque Revival, Queen Anne, Eastlake Victorian Renaissance, Gothic Revival and Neo-Classical. Four buildings available for tours. Downtown fortsmith.org/belle-grove-historic-district

BEN GEREN REGIONAL PARK

Includes a golf course, softball and soccer fields, tennis courts, fitness course with circuit stations, paved bike trail, backwoods hiking/biking trails, children's playgrounds, picnic pavilions, disc golf course, mini-golf, go-karts, event centers and aquatic park. **479-646-2444 - 7200 S. Zero St.**

BEN GEREN REGIONAL PARK MOUNTAIN BIKE TRAIL SYSTEM

Recognized as one of 11 premier bike trails in Arkansas, this system has a paved, ADAaccessible trail for the first mile, more than 5 miles of paved trails with ongoing expansion, plus more than 12 miles of rugged terrain for mountain bikers and hiking. **7200 S. Zero St.** sebastiancountyar.gov/parks-rec

BONNEVILLE HOUSE

An 1860s Victorian Renaissance home with period antiques named for Brig. Gen. Benjamin Bonneville, legendary Oregon Trail explorer and former Fort Smith commander. Perfect for weddings, receptions, anniversaries, birthdays, showers, business meetings, dinner parties and other private events. 318 N. 7th St.

thebonnevillehouse.com

CHAFFEE BARBERSHOP MUSEUM

Restored WWII army barbershop where thousands of U.S. soldiers received their signature G.I. buzz cuts, including Elvis Presley, when reporting for duty in 1958. Period memorabilia and photographs document Presley's cut. **479-434-6774** 7313 Terry St. - chaffeecrossing.com

CHAFFEE CROSSING

A 7,000-acre development that was formerly part of Fort Chaffee, a 1940's U.S. Army training camp, today is thriving with amenities that include Deer Trails Golf Course, Janet Huckabee River Valley Nature Center, McClure Amphitheatre, hiking, biking, walking and running trails; pickleball courts, fishing lakes, restaurants and shopping & * 479-454-4554 = 7020 Taylor Ave. chaffeecrossing.com

CHAFFEE CROSSING HISTORIC DISTRICT

An exciting, rejuvenated WWII-era neighborhood that now includes an Entertainment District, a brewery, a winery, museums, entertainment venues and other amenities. Airbnbs coming soon. 479-452-4554 • 7313 Terry St. chaffeehistoricdistrict.com

CITY PARKS

Variety of services offered at Creekmore, Carol Ann Cross, Fort Smith, Martin Luther King Jr., Tilles Parks and Kelley Ballfields, including miniature golf, softball, tennis, playgrounds, paddleboats, picnic grounds, skate park, sprayground, swimming, fishing, baseball, disc golf, basketball, volleyball and trails. 40-acre dog park and several neighborhood parks also available. 3301 S. "M" St. - fortsmithparks.com

CIVIL AXE THROWING

Similar to throwing darts, but with axes, the experience is designed with fun and safety and is a great way to celebrate a special occasion, organize a team-building event or simply have a fun time with family and friends. 1121 Garrison Ave. • civilaxethrowing.com

CLAYTON HOUSE

Classic Revival Victorian museum home that belonged to the prosecuting attorney under Judge Isaac C. Parker available for tours, weddings and private gatherings with its stately parlors and expansive grounds. 514 N. 6th St. - claytonhouse.org

CREEKMORE EXPRESS

Train rides plus mini steam engine. 3301 S. "M" St. - fortsmithparks.com

DARBY HOUSE TOUR HOME

General William O. Darby – founder of the famed Darby's Rangers that fought in Italy during WWII and evolved into the modern day Army Rangers grew up in this modest home, which now serves as a heritage museum that contains personal military memorabilia of General Darby and other WWII memorabilia, as well as tributes to Darby and artifacts from Cisterna, Italy, Fort Smith's sister city. 479-782-3388 • 311 General Darby St.

DARBY LEGACY MONUMENT

A 12-foot bronze statue of WWII General William Darby on his 1942 Harley-Davidson motorcycle located in Cisterna Park. 479-784-2368 10th St. & Garrison Ave.



VISIT **OPERA.ORG** FOR TICKETS & SCHEDULE INFORMATION 16311 Highway 62 West / Eureka Springs, AR / (479) 253-8595



DOWNTOWN FORT SMITH

In addition to The Unexpected art installations, downtown maintains its historical context while providing live entertainment, cultural restaurants and a unique shopping experience with open public access to the Arkansas River, four museums, an amazing trail along the riverbank, artwork and more. **646downtown.com** aodowntownfs.ora

FORT SMITH LITTLE THEATRE

Live theatrical performances at Arkansas's oldest continuously operating community theatre since 1947

401 N. 6th St. . fsit.org

FORT SMITH MUSEUM OF HISTORY

See exhibits of the rich Fort Smith area history, including an old-fashioned drug store and working soda fountain. Located in the former Atkinson-Williams Warehouse and listed on the National Register of Historic Places. Gift shop. & 320 Rogers Ave. - fortsmithmuseum.org

FORT SMITH NATIONAL HISTORIC SITE

Visit remains of two frontier forts, the Federal Court for the Western District of Arkansas, Federal Judge Isaac C. Parker's courtroom, re-created 1886 gallows and "Hell on the Border" jail. See exhibits on the army at Fort Smith (1817 to 1871), Trail of Tears and the federal court, including deputy marshals and outlaws. & * 301 Parker Ave. = nps.gov/fosm

FORT SMITH REGIONAL ART MUSEUM

The state-of-the art, 16,000-square-foot facility offers traveling exhibitions, permanent collection works, classes for children and adults, workshops, opening receptions, galas, wine tastings, films, concerts, lectures, facility rentals and a museum shop. &

1601 Rogers Ave. - fsram.org

FORT SMITH RIVER PARK

Complex fronting the Arkansas River features an amphitheater, events building and a pavilion. Facility can be used for family gatherings, festivals or concerts. 5301 Riverfront Dr. fortsmithparks.com

FORT SMITH SYMPHONY

The oldest orchestra in the state performs several concerts each season. 5111 Rogers Ave. fortsmithsymphony.org

FORT SMITH TROLLEY MUSEUM

Ride a .75-mile route from historic Garrison Avenue and the Bass Reeves Statue to the National Cemetery on a 1926 Fort Smith Light and Traction Co. Birney Safety streetcar. Also on display: the Frisco 4003 Steam locomotive, Hot Springs Street Railway 50 and other railroad and transportation memorabilia. Library and erabine outlide archive available. 100 S. 4th St. - fstm.org

GREG SMITH RIVERFRONT TRAIL

This illuminated trail system is 6.3 miles of paved trails and reaches from the downtown Riverpark Complex along the Arkansas River banks north and east to Fort Smith Park. 479-784-1006 fortsmithparks.com

MASSARD PRAIRIE CIVIL WAR BATTLEFIELD PARK

Commemorates an 1864 Civil War battle and includes four preserved sites: the Parade Ground, Kitchen or Mess area and the camps of Companies "B" and "D." 479-784-2368 Red Pine Dr. and Morgan's Way

MCCLURE AMPHITHEATRE

This restored 1953 U.S. Army amphitheater located in Chaffee Crossing provides breathtaking views of Ben Geren Regional Park and south Fort Smith. Adjacent to multi-use trails and the HUB Entertainment District. Available for weddings, parties and events.

7201 Massard Rd. - chaffeecrossing.com

MISS LAURA'S PLAYERS

Enjoy the town's frontier past with "The Medicine Show on Hanging Day," a comedy skit presented for groups by price for groups by prior arrangement. 800-637-1477 = 2 N. B St.

MISS LAURA'S VISITOR CENTER

A restored turn-of-the-century brothel that is now the city's visitor center. Family-friendly guided tours available. 2 N. B St. • fortsmith.org

MUSEUM OF CHAFFEE HISTORY

Located next to the Chaffee Barbershop Museum, this museum houses the largest collection of artifacts, photos and documents that chronicle the impact of the Fort Chaffee military training facility on Fort Smith and the state of Arkansas. 7313 Terry St.

chaffeehistoricdistrict.com

NATIONAL CEMETERY

Established in 1818 as part of the original post, cemetery includes interments dating from 1812, graves of Judge Parker and General Darby and is one of two National Cemeteries in the South where both Union and Confederate soldiers are buried. 479-783-5345 522 Garland Ave. and S. 6th St.

OAK CEMETERY

Earliest tombstone is that of Captain Gookin, who died in 1842. Dozens of U.S. Deputy Marshals are buried here, as well as many of the men tried and sentenced by Judge Parker. "Tales of the Crypt" living history event held annually in late April. 479-784-2375 • 1401 S. Greenwood Ave.

THE PARK AT WEST END

Retro amusement park includes a 1937 Ferris wheel, hand-painted Italian carousel, outdoor pavilion with penny arcade of games, calliope circus wagon, 1957 Pullman dining car restaurant and 1962 English double-decker bus concession stand.

15 N. 2nd St. - fortsmithparks.com

PARROT ISLAND WATER PARK

Located at Ben Geren Regional Park, the water park features a wave pool, large children's play pool, basketball goals, a 500-foot lazy river with sprays and waterfalls, gazebos to rent for parties, four slides, programming, concessions, events and more. **7300 Zero St.** parrotislandwaterpark.com

RIVERFRONT BIKE & SKATE PARK

Newly opened Riverfront Bike & Skate Park features the very latest in both biking and skating recreation for all ages. 121 Riverfront Dr. fortsmithparks.com

SPARTAN ADVENTURE PARK

Have a blast in the giant trampoline park, ninja course, zipline course, climbing wall, virtual reality simulators and more. Party packages available. 7601 Rogers Ave.

spartanadventurepark.com

SPRINGHILL PARK MOUNTAIN BIKE TRAIL

Located in Barling, the trail is a 10-mile route with three loops, lots of twists and winds like a spider web. **479-452-4598** 1700 Lock and Dam Rd.

TEMPLE LIVE

In a building constructed in 1928, the facility provides a historically unique atmosphere for meetings, gathering, dining and theatrical/music events of every type. Features various-size function rooms along with the ornate and intimate 1,100-capacity theater.

211 N. 11th St. - templelive.com

THE UNEXPECTED

More than 30 large murals can be seen downtown as a result of The Unexpected, a week-long event produced by 64.6 Downtown that infuses art in accessible settings for a cultural experience showcasing internationally acclaimed and local artists. unexpectedfs.com

UNITED STATES MARSHALS MUSEUM

The new United States Marshals Museum is available for private events. The building is complete, but the museum is still raising money to complete the exhibits and indoor experience. 479-709-3766 • usmmuseum.org

VIETNAM VETERANS MUSEUM

Museum is a tribute to those who served in the Vietnam War, with collections donated by local Vietnam veterans as well as static displays. Open by appointment only. 12112 Redwood Dr.

chaffeecrossing.com

WESTERN ARKANSAS BALLET

Performances, classes and workshops throughout the year & **479-785-0152** 4701 Grand Ave. - waballet.org

GARFIFI D

VENTRIS TRAILS END RESORT

Log cabin resort with restaurant, conference center, boat docks, playground, nice beaches and annual Independence Day fireworks show over Beaver Lake. 9484 Simrell Dr. beaverlakeresorts.com

GENTRY

WILD WILDERNESS

DRIVE-THROUGH SAFARI Visit a 400-acre safari, home to a variety of exotic animals that live in the natural environment of an Arkansas landscape. **20923 Safari Rd.**

wildwildernessdrivethroughsafari.com

GREENWOOD

BELL PARK

Walking trails, rock promenade, disc golf, playgrounds, covered picnic areas and 6,000-square-foot pavilion featuring 10 full-glass garage doors that can be raised for an open-air atmosphere like an amphitheater. 479-996-2742 - Bell Park Rd.

COAL MINER'S MEMORIAL

See a bronze statue of a coal miner, an authentic coal car and two granite walls displaying names of Sebastian County miners. & & Southeast of Town Square greenwoodarkansas.com

DEVIL'S BACKBONE CIVIL WAR BATTLEFIELD

Scene of Sept. 1, 1863, battle between Confederates heading for Waldron pursuing Union cavalry troops. Not accessible to the public. Looks much the same as it did in 1863. 479-996-5511 • U.S. 71 NW

GREENWOOD VETERANS' MEMORIAL

Granite stones commemorating veterans who have served or are now serving in the U.S. Armed Forces. 479-996-2742 Town Square


The highest quality knives available... online, in print, or in person.





Browse & Shop Online AT agrussell.com

For a free catalog: 479-878-1644, Dept #GT22 © Copyright 2022 A.G. Russell Knives



RIDE IN NATURE'S PARADISE

Ad paid for with a combination of state and Ozark Mountain Region funds.



OLD JAIL MUSEUM

The 1892 Sebastian County Jail now serves as a county museum and historical archive. 🕹 🏶 South of Town Square greenwoodarkansas.com

OLD ROCK GYM

Listed on the National Register of Historic Places, the 1938-1939 native sandstone structure is used for community events and as a working classroom. 479-996-4142 • 300 E. Gary St.

PERFORMING ARTS CENTER

This 1,300-seat auditorium features concerts, recitals and musical productions 479-366-6410 = 515 E. Gary St.

VINEYARD CABIN

Circa-1848 cabin used as a residence and school until 1850 is open for special occasions. & South side of Town Square greenwoodarkansas.com

HARRISON

1929 HOTEL SEVILLE

Full-service historic lodging located in downtown area with Spanish-themed architecture. In-house restaurant and bar, along with covered parking that is popular with motorcycle riders. 302 N. Main St. = 1929hotelseville.com

ARKANSAS WELCOME CENTER

Offers free Westrock coffee and Wi-Fi. Open 9 a.m. to 5 p.m., seven days a week. Summer hours extended by one hour. Closed New Year's Day, Easter, Thanksgiving Day, Christmas Day and a half-day on Christmas Eve.

870-741-3343 . U.S. 65 N.

Arkansas.com/arkansas-welcome-centers

BOONE COUNTY HERITAGE MUSEUM

See railroad artifacts, Mountain Meadows Massacre collection, genealogy and biographical records. Civil War memorabilia. medical and war room exhibits and records. business and industrial exhibit and more.124 S. Cherry St. facebook.com/boonecountyheritagemuseum

LYRIC THEATER

Built in 1929 for the "talkies," the Lyric, located on the historic downtown square, has been lovingly restored by the Ozark Arts Council and hosts live theatrical productions, concerts, education programs and movies. 113 W. Rush Ave.

thelyricharrison.org

MYSTIC CAVERNS

Experience a once-in-a-lifetime adventure through two of Arkansas's most spectacular caves, Mystic Caverns and Crystal Dome Caverns. Rock museum, gem mining and gift shop available. 341 Caverns Dr. - mysticcaverns.com

OAK LEAF GALLERY AND GIFT SHOP

Owned and operated by the Ozark Arts Council on the historic downtown square next to the Lyric Theater. Visit the gift shop. 115 W. Rush Ave. - ozarkartscouncil.org

HOLIDAY ISLAND

HOLIDAY ISLAND

CAMPGROUND AND RV PARK Quiet, secluded environment with full hookups, 30 and 50 amp service. Walk to lake or short drive to golf courses and marina. 21 N. Star Loop - holidayisland.us

HOLIDAY ISLAND GOLF COURSES

Championship course features unique driving range and 18 holes of scenic beauty from atop the ridges of the Ozarks. Also available is a challenging par 30 nine-hole course. **1 Country Club Dr. - holidayisland.us/golf**

HOLIDAY ISLAND MARINA

Full-service marina offers free boat launch. slip rentals; boat, kayak and PWC rentals; fuel. food. beer, bait and tackle, and picnic tables. 124 Woodsdale Dr. - himarinafun.com

HUNTSVILLE

WITHROW SPRINGS STATE PARK

Offers camping, canoes, shuttle service for park canoe rentals, swimming, baseball, softball, tennis and picnic facilities; river fishing for catfish, bream and bass; visitor center and gift shop. & Reservations: 877-879-2741

33424 AR Spur 23

arkansasstateparks.com/withrowsprings

JASPER

BRADLEY HOUSE MUSEUM

Former home of Dr. W.A. Bradley, a Victorianera house now operated by the Newton County Historical Society as a museum to collect, preserve and promote historical and genealogical material relating to Newton County and the surrounding area. & 403 W. Clark St.

CLIFF HOUSE INN AND RESTAURANT

Five-unit inn, three cabins and a restaurant overlook the Grand Canyon of the Ozarks on the Scenic 7 Byway. Home cooking features the restaurant's signature pie. HCR 31. Box 85 cliffhouseinnar.com



HILARY JONES WILDLIFE MUSEUM AND ELK INFORMATION CENTER

Exhibits, video presentations, printed information about elk and other wildlife in Northwest Arkansas, plus river maps, gift shop, loaner fishing poles and tackle available. 601 Court St. E. arkansaselkcenter.com

HORSESHOE CANYON BANCH

A full-service guest ranch with log cabins, great meals and varied activities for all ages near the beautiful Buffalo National River offering all-inclusive family vacations, corporate retreats, team building, horseback riding, rock climbing, swimming, canoeing, archery, skeet shooting, barn games and a 2,300-foot, 50-mph zipline called Iron Horse. HC 70. Box 261

horseshoecanvonduderanch.com

YEAGER JUNCTION QUICK STOP

Located in the heart of Jasper, Arkansas, right next to the Little Buffalo River, gas station and convenience store offers ethanol-free gasoline, fried chicken, saltwater taffy, tobacco, firewood, souvenirs and more.

301 Court St. - jasperarkansas.com

LAVACA

MILITARY ROAD MUSEUM

Filled with hundreds of articles of interest to the area along the old Military Road and the Trail of Tears in the northeastern corner of Sebastian County. 303 E. Main St. militaryroadmuseum.webs.com

LINCOLN

ARKANSAS COUNTRY DOCTOR MUSEUM Exhibits and history of country doctors from all over the state, three of whom were local. 🗄 🏶 109 N. Starr Ave. - drmuseum.net

MAGAZINE

EVANS MUSEUM

See Civil War, Desert Storm, Germany, Japanese and World War II memorabilia, as well as dolls, Indian artifacts, toys, primitives and porcelain. 479-963-3987 • 6335 N. AR 109

MANSFIELD

CHOCOVILLE CABIN

Circa-1825 log cabin served as a trading post for French traders and Choctaw Indians, then used as a post office in 1852. 479-928-5552

MOUNTAINBURG

ARTIST POINT

Features breathtaking view from its observation deck. Telescopes available. Gift shop. Hiking trail access. **19924 U.S. 71 Scenic Byway**

LAKE FORT SMITH STATE PARK

Located on west side of 1.400-acre reservoir. park serves as western-most trailhead for the Ozark Highlands Trail. Facilities include campsites, housekeeping cabins, group lodges with kitchenettes and dining hall, picnic sites, a pavilion, swimming pool, trails and visitor center featuring exhibits and patio with wood-burning fireplace and view of the lake. Marina with boat rentals. Reservations: 877-879-2741 15458 Shepherd Springs Rd.

arkansasstateparks.com/lakefortsmith

MULBERRY

MULBERRY RIVER

Designated a National Wild and Scenic River in 1992, this 70-mile river, rated Class II-IV during the spring for canoeing and kayaking, is one of the state's wildest rivers. 479-964-7236

SHORES LAKE RECREATION AREA

A 82-acre Ozark National Forest lake with swimming, fishing, hiking and picnicking. Fully accessible site with access to Ozark Highlands Trail. **479-667-2191 - AR 215 N.**

WHITE ROCK MOUNTAIN RECREATION AREA

Located in Ozark National Forest north of Shores Lake. Features rugged scenery, cabins, lodge, camping, nature trail, picnic area and restrooms. 479-369-4128 - 217 Bowles Gap Rd. whiterockmountain.com

OARK

HISTORIC OARK GENERAL STORE AND CAFE

Oldest continuous-operation general store in Arkansas has transitioned from mainly groceries to a full-service restaurant, while keeping convenience items and gasoline. **117 CR 5241 - oarkgeneralstore.com**

OLA

NIMROD LAKE

Located on the Fourche LaFave River, this is a crappie hot spot. Corps of Engineers recreation areas offer campsites, boat ramps and picnic sites. **479-272-4324** • Off Scenic 7 Byway S.

OZARK

AUX ARC PARK

Featuring 88 well-maintained, tree-shaded RV and tent sites with a playground, picnic shelters, boat launching ramp, convenience facilities and gorgeous views of downtown Ozark across the Arkansas River and the night-lit river bridge. 877-444-6777 • 1314 Aux Arc Park Rd.

DEER MOUNTAIN EVENTS

A 3,300-acre premier, privately owned and operated venue for overnight cabin rentals, wildlife tours, corporate events, reunions and customizable day trips for fishing, skeet and tran shooting.

trap shooting. 479-667-2288 = 7717 Contran Rd. deermountainevents.com

HISTORIC DOWNTOWN DISTRICT

Six nationally recognized historic buildings concentrated near and around the Courthouse Square; most constructed from locally quarried stone, including the circa-1910 First United Methodist Church, recently restored inside and out. & **300 W. Commercial St. mainstreetozark.com**

OZARK AREA DEPOT MUSEUM

Museum is housed in a 1911 Missouri-Pacific/ Union Pacific depot listed on the National Register of Historic Places and includes exhibits of Ozark's early years and various railroad memorabilia. **479-667-5015 - 103 E. River St.**

OZARK BRIDGE

Spanning the Arkansas River as Scenic AR 23, the structure is listed as one of the 16 most beautiful long-span bridges in the U.S. by the American Institute of Steel Construction. 800-951-2525 • AR 23 and Commercial St.

OZARK HIGHLANDS NATIONAL RECREATION TRAIL

Trail roams across the Ozark National Forest, 270 miles in all, from Lake Fort Smith State Park to Tyler Bend of Buffalo National River, and across the Sylamore Ranger District. Current trail conditions, maps and advisories available on website. *** ozarkhighlandstrail.com**

OZARK LAKE

Lake was formed by the Ozark Jeta Taylor Lock and Dam in 1969 on the Arkansas River. Year-round fishing, picnic and camping amenities, RV park, boat ramps, hiking trails, playground equipment and overlook pavilion. **479-968-5008**

REED MOUNTAIN PARK, DAM OVERLOOK AND RIVER BLUFF NATURE TRAIL

River Bluff Nature Trail is a .875-mile trail beginning atop a high bluff and winding down to the base. Playground, bathroom facilities, picnic pavilion, tables and grills available. **479-968-5008 = 800-951-2525**

PARIS

ARKANSAS HISTORIC WINE MUSEUM

Museum showcases history of the Arkansas wine-making industry and includes a wine press, fermentation tanks, barrels and storage tanks, bottling and labels. This is the only wine museum in the United States dedicated to preserving the wine history of a state. **101 N. Carbon City Rd.** cowiewinecellars.com

COVE LAKE RECREATION AREA

This 160-acre scenic lake in the shadow of Mount Magazine features swimming, hiking, camping, fishing, picnicking, boat launch ramp, boat rental and food service Memorial Day through Labor Day. 479-963-6421 • AR 309

COWIE WINE CELLARS AND VINEYARDS

Small, family-owned winery features tours, tastings, award-winning wines, bed and breakfast inn, large church bells, family chapel and Arkansas Historic Wine Museum. **101 N. Carbon City Rd. cowiewinecellars.com**

You can see it all WHERE THE "PEAKS" ARE TALL!



501-354-9743 arvtripeaks@outlook.com





This advertisement was paid for with a combination of state funds and private regional association funds.

LOGAN COUNTY COAL MINERS MEMORIAL AND MUSEUM

Memorial honors the 3,000 miners who worked in Logan County between 1880 and 1955 with history and exhibits, including working blacksmith shop. & 479-963-6463 • 804 S. Elm St.

LOGAN COUNTY MUSEUM

Museum is housed in the old jail where the last legally sanctioned hanging in the state took place in 1914. It is listed on the National Register of Historic Places. & **479-963-3936 - 202 N. Vine St.**

LONESOME D HORSECAMP AND RV PARK

Forty-seven modern campsites with water, electricity, horse corrals for horse owners, primitive camping, cabins, bathhouse, camp farrier, store and horse trails that explore Huckleberry Mountain and Mount Magazine. **776 Cravens Ln.**

MOUNT MAGAZINE STATE PARK

Highest peak in the state at 2,753 feet provides commanding views, primitive camping, RV hookups, rappelling, hang gliding, hiking trails, visitor center, 13 cabins, 60-room lodge with restaurant and conference center, indoor swimming pool, exercise room and gift shop. & & Reservations: 877-879-2741 16878 AR 309 S.

arkansasstateparks.com

SHOAL BAY AND PARIS CITY LAKE

Local favorites for fishing, camping and water recreation.

SORGHUM HOLLOW HORSE CAMP

Fifteen family camping sites with outdoor shower, official trailhead for the 35-mile Huckleberry Mountain Horse Trail. No water or electricity available. **479-964-7200 Sorghum Hollow Road off AR 22**

PEA RIDGE

PEA RIDGE NATIONAL MILITARY PARK

One of the best-preserved Civil War battlefields in the nation and site of one of the largest battles fought west of the Mississippi River. Park offers a self-guided driving tour, orientation film, museum, bookstore and hiking, biking and horse trails. & * 15930 E. U.S. 62 • nps.gov/peri

PELSOR

HAW CREEK FALLS RECREATION AREA

Small mountain stream with picturesque falls, rocks and bluffs. Fishing and nine campsites available. Accessible trail leads to Haw Creek Falls, near Big Piney Creek trailhead. & # 479-284-3150 - AR 123

PEDESTAL ROCKS SCENIC AREA

Pedestal Rocks Trail leads to the formations that give the area its name. Kings Bluff Trail features a large, flat bluff-top with a waterfall. **Off AR 16, 6 miles south of Pelsor**

PONCA

BUFFALO RIVER CANOPY TOUR

Guided zipline canopy tours consist of nine zips and last 2.5 hours with elevation ranges from 40 to 60 feet. Reservations required; group discount and private group tours available. **AR 43 • buffaloriver.com**

PONCA ELK EDUCATION CENTER

Offers education about Arkansas's elk population, interactive exhibit room, gift shop, native wildflower gardens, picnic tables and visitor information. AR 43 - agfc.com/en/explore-outdoors/ nature-and-education-centers/peec

POTTSVILLE

POTTS INN MUSEUM

See a well-preserved stagecoach station on the Butterfield Overland Mail Route, antebellum home with period furnishings, log structures, gazebo, hat and clothing collections from 1870 on, antique farm equipment, historic photos and "dress-up" trunk area for children. **15 2nd St.**

pottsinnmuseum.com

PRAIRIE GROVE

PRAIRIE GROVE BATTLEFIELD STATE PARK

One of America's most intact Civil War battlefields, this State Park protects and interprets the site of the Battle of Prairie Grove on Dec. 7, 1862. Features 1-mile Battlefield Trail and 5-mile driving tour. Museum, exhibits, tours and programs available. Arkansas's largest battle re-enactment takes place biennially on even-numbered years the first weekend of December. & *** 506 E. Douglas St. arkansasstateparks.com/prairiegrovebattlefield**

ROGERS

A.G. RUSSELL KNIVES, INC.

Offering the finest quality knives and accessories worldwide for more than 50 years in a retail store just off I-49. **& 2900 S. 26th St. - agrussell.com**

ARKANSAS PUBLIC THEATRE AT THE VICTORY

Nonprofit organization produces plays, musicals and special events throughout the year at the downtown historic Victory Theater. **116 S. 2nd St. • arkansaspublictheatre.org**

DAISY AIRGUN MUSEUM

Displays of airguns from the 1600s to present. Gift shop available. **202 W. Walnut St.** daisymuseum.com

DEFY ROGERS HIGHRISE EXTREME AIR SPORTS

Trampoline park open for walk-ins and parties. 4699 S. Dixieland Rd. - defy.com/locations/ defy-rogers

FAST LANE ENTERTAINMENT

Enjoy bowling, arcade games, laser tag, bumper cars, play structure, indoor roller coaster, laser maze and atomic rush. Your family destination for food, fun, games and relaxation. **1117 N. Dixieland Rd. • fastlanebowl.com**

GOLF MOUNTAIN

Thirty-six miniature golf holes of various links with numerous dips, bumps and inclines. Advanced multi-textured grass surfaces and plenty of water hazards. **1115 N. Dixieland Rd. golf-mountain.net**

HAWK MOTH BREWERY AND BEER PARLOR

Crafts old-world beer styles that have a modern American twist with a heavy focus on barrel aging and blending. **710 N. 2nd St.** hawkmothbrewing.com

HISTORIC DOWNTOWN ROGERS

District features boutiques, salons and spas, a variety of antique stores and upscale markets, art galleries, museum, theater, architecture, live music, a bike and skateboard shop, local bakeries, diners, pizzerias, cafes, coffee houses, clubs, restaurants and eateries.

113 N. 4th St. - godowntownrogers.com

HOBBS STATE PARK - CONSERVATION AREA

This 12,054-acre natural park with limited development features visitor center with interactive exhibits, wildlife viewing area and educational activities. Park has diverse, 52-mile trail system with hiking, ADA accessibility, mountain biking trails, horseback riding trails, five primitive campsites and public shooting range. **20201 E. AR 12 - arkansastateparks.com/** hobbstateparkconservationarea

LAKE ATALANTA

A reservoir along Prairie Creek surrounded by the second-oldest park in Rogers and features a playground, picnic area and walking trail. visitrogersarkansas.com

OZARK AXE HOUSE

Learn a new skill, join an axe throwing league, participate in a competitive tournament or just have a good time with family, friends and co-workers. **718 N. 2nd St., Ste. 102** ozarkaxehouse.com

OZARK BEER CO.

Brewery with nearly all of the equipment made in the U.S.; tasting room open seven days a week. **109 N. Arkansas St. ozarkbeercompany.com**

PINNACLE HILLS PROMENADE

Premium retailers and restaurants, including White House/Black Market, Sephora, Pottery Barn, Williams Sonoma, Athleta, Dillard's, JCPenney and many more, plus Malco 12-Screen Theatre. 2203 Promenade Blvd. pinnaclehillspromenade.com

PLEASANT CROSSING

More than one million square feet of lifestyle center shopping, office space, dining and entertainment. & 479-790-1858 • 4397 Pleasant Crossing Dr.

ROGERS HISTORICAL MUSEUM

Newly renovated. Offers hands-on exhibits for all ages so families can have fun and learn together. **313 S. 2nd St. - rogershistoricalmuseum.org**

THE SHOPPES AT PINNACLE HILLS

Mixed-use office, condominium and specialty store complex. Retailers and restaurants include: Carrabbas Italian Grill, Bonefish Grill, Blakeman's Fine Jewelry and more. & 5430 Pinnacle Point Dr.

TOPGOLF

Offers 70+ climate-controlled hitting bays, full-service restaurant and bars, more than 200 HDTVs, rooftop terrace with fire pit, private event spaces and meeting rooms. **3919 S. J.B. Hunt Dr.**

topgolf.com/us/rogers-arkansas

WALMART AMP

A premier outdoor concert venue, the AMP has presented headlining concerts for the past 13 years, including rock, country and pop. & 5079 W. Northgate Rd. - walmartamp.com

WAR EAGLE CAVERN ON BEAVER LAKE

Contains unusual domes, rimstone dams, underground stream and waterfalls for view on one-hour guided tours. Also enjoy gemstone panning, Lost in the Woods Maze, unique shopping, picnic and play areas. & & 479-789-2909 = 21494 Cavern Rd. wareaglecavern.com

WAR EAGLE MILL/WAR EAGLE BRIDGE

Original mill opened in 1832. Currently a working water-powered grist mill, restaurant and gift shop. 11022 War Eagle Rd. • wareaglemill.com

RUSSELLVILLE

ARKANSAS RIVER VALLEY ARTS CENTER

Features visual arts displays by well-known and local artists, a variety of classes, on-site gift shop, occasional theatre performances and concerts. **1001 E. B St. • rivervalleyartscenter.org**

ARKANSAS RIVER VISITOR CENTER

"Renaissance of a River" interpretive exhibits chronicle the river's development from when American Indians were the only inhabitants in the area through present time. **479-968-5008 1598 Lock and Dam Rd.**

RUSSELLVILLE #I PRUSSELLVILLE

COUNTER-CLOCKWISE FROM TOP LEFT:

Balloons Over Russellville Stouts Point, Petit Jean State Park Mount Nebo State Park Lake Dardanelle

HILL

Head to Russellville for endless outdoor adventures, including canoeing, kayaking, fishing, hiking and experiencing mountain biking and gravel trails like no other. Conquer the 25-mile trail system at Mount Nebo. Shred the Ouita Coal Company Trail along the Illinois Bayou section of Lake Dardanelle. Or check out the new gravel trails in town and become a real "gravel grinder."

For an unforgettable day trip, head to Mount Magazine, Mount Nebo or Petit Jean State Park for spectacular views and mesmerizing hikes. Enjoy Lake Dardanelle State Park for the best largemouth bass fishing in Arkansas or go on a bald eagle boat tour! Check out the Bona Dea Trails & Sanctuary where 186 acres of wetlands and low woods house a variety of wildlife and trails. Go kayaking and canoeing at Big Piney Creek. Take out the speedboat for thrills on the Arkansas River. Whatever you chose to do, you're sure to have an unforgettable time in Russellville.

DiscoverRussellville.org or 479-967-1762



KUSSEI

ARKANSAS TECH UNIVERSITY MUSEUM

Visit exhibits on 1909 establishment of 2nd District Agricultural High School, its growth to Arkansas Tech University and the stories of the people who make up that history. 1502 N. El Paso St. atu.edu/museum

BONA DEA TRAILS AND SANCTUARY

Features 186 acres of wetlands and wooded lowlands that provide the perfect habitat for 200 species of birds. Winding through the sanctuary are 5.5 miles of trails; Rabbit Run and Prairie Creek Trails have 18 exercise stations. 501-968-5008

AR 326 off Scenic 7 Byway

HISTORIC MISSOURI-PACIFIC DEPOT

Built in 1916, this rehabilitated train station is listed on the National Register of Historic Places and features railroad memorabilia. The facility is available for rent for a variety of public and private events. & **320 W. C St.** russellvillearkansas.org

LAKE DARDANELLE STATE PARK

Two separate locations on this 34,000-acre lake; facilities include campground, swim beach, barrier-free playground, state-of-the-art fishing tournament weigh-in pavilion and lakeside visitor center with four aquariums focusing on local waterways and interpretive exhibits. 🕹 🏶 Reservations: 877-879-2741 100 State Park Dr. arkansasstateparks.com/lakedardanelle

OLD POST MOUNTAIN BIKE TRAIL

On the U.S. Department of the Interior National Recreation Trails registry, this rolling contour singletrack is full of twists and turns for all skill levels. 1598 Lock and Dam Rd.

PJ'S CORNER

Provides a wide variety of fine estate jewelry, custom artwork and unique antiques, including a large variety of items from the 1850s through the 1950s. 903 W. Main St.

facebook.com/pj.cornerrsvl

SILOAM SPRINGS

ARKANSAS WELCOME CENTER

Offers free Westrock coffee and Wi-Fi. Open 9 a.m. to 5 p.m., seven days a week. Summer hours extended by one hour. Closed New Year's Day, Easter, Thanksgiving Day, Christmas Day and a half-day on Christmas Eve. 479-524-4445 • U.S. 412 W. arkansas.com/arkansas-welcome-centers

HISTORIC DOWNTOWN

Entire downtown area of Siloam Springs is a nationally registered historic district containing three parks, a walking trail, graceful Sager Creek, retail and antique shops, restaurants, apartment living, a museum and public art. 🕁 🏖 479-524-4556 - mainstreetsiloam.org

IVORY BILL BREWING CO.

Craft brewery and taproom housed in a 1930s Pontiac dealership 516 E. Main St. - theivorybill.com

JOHN BROWN UNIVERSITY

Founded in 1919, JBU is a leading private, Christian university that provides a top-ranked academic, spiritual and professional foundation for worldimpacting careers and has the log cabin home of first pioneer settler Simon Sager on campus. 🗄 🏶 2000 W. University St. - jbu.edu

SILOAM SPRINGS CENTER FOR THE ARTS

Offers visual/audio performance, theatrical production and educational opportunities. 479-200-4678 • 201 N. College St. ssartcenter.org

SILOAM SPRINGS KAYAK PARK On the scenic Illinois River, this family-friendly, alcohol-free park is enjoyed by skilled kayakers, as well as beginners. Rapids are approximately 700 feet. Class II and III difficulty. Features ADA-designed riverbank, climbing boulder, picnic area, accessible walking trails and rain garden. 19253 Fisher Ford Rd. siloamspringskayakpark.com

SILOAM SPRINGS MUSEUM

Permanent and rotating exhibits highlight Indian culture, pioneer life, medicine and other facets of the city's history plus educational programs and extensive photograph and document archives. 112 N. Maxwell St. siloamspringsmuseum.com

TWIN SPRINGS PARK, CITY PARK AND BOB HENRY PARK


Beautiful parks along Sager Creek in downtown Siloam Springs. Enjoy walking trails, tennis courts, sand volleyball courts, playgrounds, educational gardens, historic pavilions and a skate park. 206 E. Main St., 212 W. University St. and 500 W. Benton St. (respectively) siloamsprings.com

Travel the Boston Mountains on vintage train cars from the 1920s-50s. Ride from Van Buren to Winslow January-November. departing at 11 a.m. Or leave from Northwest Arkansas in Springdale, and enjoy a layover in historic downtown Van Buren for lunch and shopping. Catch the magical Holiday Express Pajama Train in December.

> **Group Discounts Private Charters Sunset Dinner Tours Gift Certificates for** all Occasions

For reservations and special charters, call 479-725-4017 or 1-800-687-8600.

Visit AMTrainRides.com Like us on 😱



SILOAM SPRINGS Small town charm Great outdoor adventure

FROM TOP LEFT:

Downtown Siloam Springs Pure Joy Ice Cream Siloam Springs Kayak Park City Lake Park





Discover something new and different while exploring Northwest Arkansas and head to Siloam Springs. Known for its natural beauty, this small town has a lot to offer from outdoor adventures to charming city experiences.

Stroll through the quaint downtown, a nationally registered historic district, with high-quality shops from boutiques to antiques and local restaurants from coffee shops to fine dining. Drop into the Kayak Park on the scenic Illinois River for Class I rapids. Run or bike to City Lake Park for trail running, hiking, mountain biking, Frisbee golf, bird watching, fishing and a bike park with skills course and pump track. Walk along Sager Creek that flows through the town with parks, fountains, foot bridges and gazebos along the way. Enjoy Siloam Springs as your basecamp while exploring all the wonders that Northwest Arkansas has to offer.

SiloamSprings.com WhySiloam.com DiscoverSiloamSprings.com @CityofSiloamSprings Ø @siloamsprings



SPRINGDALE

THE APOLLO ON EMMA

Historical movie theater renovated in 2017, now a premier event venue. Book corporate parties, luncheons, wedding receptions, wedding ceremonies or private parties. **308 W. Emma Ave.** facebook.com/theapolloonemma

ARKANSAS & MISSOURI RAILROAD

Scenic excursion train through the foothills of the Ozark Boston Mountains departs in Springdale and Van Buren. **306 E. Emma Ave. amrailroad.com**

ARTS ONE PRESENTS

Drama, musicals, gallery showings, classes and cultural events in 425-seat theatre. & 214 S. Main St. • artsonepresents.org

BLACK APPLE CROSSING

Black Apple Crossing is the state's first cidery and produces naturally gluten-free hard apple cider with no added sulfites or other preservatives. **321 E. Emma Ave.**

blackapplehardcider.com

CORE BREWING AND DISTILLING COMPANY

Broad variety of year-round and seasonal beers. Brewery tours available by appointment by contacting events@corebeer.com. & & 2470 Lowell Rd. - coreofarkansas.com

INN AT THE MILL

Historic landmark with conveniences of a world-class hotel and ambience of a country inn. Four-star property with countless amenities. **3906 Johnson Mill Blvd.** • innatthemill.com

THE JONES CENTER

The region's premier recreation center features Northwest Arkansas's only indoor ice-skating rink, two indoor swimming pools with fun slide, gymnasium, fitness center, birthday party rooms, classroom space, conference center, chapel/ multi-purpose auditorium, food court, pump track and more. Fitness classes, sports leagues and family-oriented events held throughout the year. & 922 E. Emma Ave. • thejonescenter.net

NORTHWEST ARKANSAS NATURALS

Minor League baseball team based at Arvest Ballpark in Springdale. The team is a member of the Texas League and serves as the Double-A affiliate for the Kansas City Royals. **3000 S. 56th St. - nwanaturals.com**

OZARK CENTER POINT PLACE

Thirty retail stores offering a wide range of products to serve your shopping needs. & 479-750-9100 - 5320 W. Sunset Ave.

OZARK HIGHLANDS NATURE CENTER

Sixty-one-acre complex with outdoor 3D archery range, a northern bobwhite education pavilion, walking and biking trails, a 25-acre native tallgrass prairie restoration project, native plant demonstration gardens, outdoor classrooms, indoor archery range, hands-on classes in one of three classrooms and state-of-the art exhibits featuring the wildlife and seasons of the Ozarks. Spur of Razorback Regional Greenway passes through the nature center site. **3400 N. 40th St. • agfc.com**

SADDLEBOCK BREWERY AND RESTAURANT

State-of-the-art, environmentally conscious brewery on farmland on the shores of the scenic White River committed to brewing fine, European-style beers with the best ingredients brewed with care in small batches. & & Restaurant: 18244 Habberton Rd. saddlebock.com

SHILOH MUSEUM OF OZARK HISTORY

Nestled in a park-like, wooded setting, the free museum offers exhibits, programs, special events, a research library, photos and collections about the Arkansas Ozarks. Museum store and historic buildings on site. & & 118 W. Johnson Ave. shilohmuseum.org

SUBIACO

COUNTRY MONKS BREWING

Founded in 2018, it currently offers three unique Benedictine style brews: Pale Ale, Abbey Amber and Stout. **405 N. Subiaco Ave. countrymonks.org**

SUBIACO ABBEY, SUBIACO ACADEMY AND COURY HOUSE RETREAT CENTER

Bestablished in 1878 as a Benedictine Monastery, it now also has a boys' college preparatory school. Self-guided walking tour brochure of the campus and gothic-style architecture available at Coury House Retreat Center. Guided group tours are available with prior notice.

405 N. Subiaco Ave. subi.org

Listed on the National Register of Historic Places

NORTHWEST ARKANSAS'S FAVORITE HOTEL

Come see what awaits you at the Inn at the Mill, where the past meets the present. Our countless amenities, historic feel and outstanding service are sure to please. We've recently renovated and produced 62 spacious guest rooms at this Ascend Collection hotel, including eight specialty suites.

3906 Johnson Mill Boulevard • (479) 443-1800



INN AT THE MILL JOHNSON, ARKANSAS InnAtTheMill.com

SULPHUR SPRINGS

OLD SPANISH TREASURE CAVE Guided tours of this cavern filled with fascinating legends of hidden treasure buried by Spanish Conquistadors. 14290 N. AR 59 spanish-treasure-cave.com

TONTITOWN

TONTITOWN HISTORICAL MUSEUM

Housed in former home of two of Tontitown's original settlers, the museum showcases photographs and artifacts of early Italian settlers. 251 Henri de Tonti Blvd. tontitown.com

TONTITOWN WINERY

Wines made on-site from locally grown Ranalli Farms grapes using old-fashioned recipes. Housed in the Taldo House built in 1917, it offers free wine tastings and live music on the patio. 335 N. Barrington Rd.

tontitownwinery.com

VAN BUREN

ALBERT PIKE SCHOOL

One-room building in which Albert Pike taught in 1832. Interpretive markers tell the story of the unique building. 800-332-5889 = 300 Main St.

ARKANSAS & MISSOURI RAILROAD Scenic excursion train through the foothills of the Ozark Boston Mountains to Winslow or Springdale. 813 Main St. amrailroad.com

ARTS ON MAIN

New 17,000 SF state-of-the-art facility supporting artistic creation and education through classes, exhibitions and public programs, as well as evening and weekend art programs and entertainment. 415 Main St. • artsonmainvb.com

CRAWFORD COUNTY COURTHOUSE

Listed on the National Register of Historic Places and believed to be the oldest active county courthouse west of the Mississippi, with original portion constructed in 1842. 220 S. 4th St.

crawford-county.org

KING OPERA HOUSE

Restored 1880s-opera house that once played host to famous performers Jenny Lind, William Jennings Bryan and 1940s musician/ entertainer Bob Burns. Events held throughout the year. 427 Main St.

vanburen.org/king-opera-house

OLD FRISCO DEPOT

Built in 1901, the restored depot serves as the Van Buren Visitors Center. It has an exhibit honoring native son Bob Burns, a radio and motion picture star of the 1930s and 1940s. and the River Valley Museum of Van Buren. 813 Main St. - vanburen.org

UNIVERSITY OF ARKANSAS - FORT SMITH DRENNEN-SCOTT HISTORICAL SITE

The original home of John Drennen and passed down through five generations of the same family is now a museum and "working laboratory" for university students as they interpret furnishings dating from the 1700s. Structure linked to the Trail of Tears, Underground Railroad and Civil War. 😓 🏖 479-262-2750 . 221 N. 3rd St.



VAN BUREN DOWNTOWN HISTORIC DISTRICT

Six blocks of art galleries, antique shops, restaurants and historical attractions located along a restored Victorian Main Street. 🗄 🏶 Main Street - oldtownvanburen.com

VAN BUREN/FORT SMITH ARKANSAS WELCOME CENTER

Offers free Westrock coffee and Wi-Fi. Open 9 a.m. to 5 p.m., seven days a week. Summer hours extended by one hour. Closed New Year's Day, Easter, Thanksgiving Day, Christmas Day and a half-day on Christmas Eve. 479-474-9512 . I-40 E.

arkansas.com/arkansas-welcome-centers

WALDRON

LAKE HINKLE

A 960-acre lake known for its diverse fishing opportunities like largemouth bass, crappie and catfish.

479-923-4235 . Off AR 248 W.

SCOTT COUNTY MUSEUM OF HISTORY

Large collection of Native-American artifacts found in the area. Local history exhibits. 🗄 🏶 184 S. Main St.

TRUMAN BAKER PARK

Features an eight-acre lake and pavilions. Off U.S. 71

WEST FORK

DEVIL'S DEN STATE PARK

About 2,500 unspoiled acres adjoining the Ozark National Forest between Winslow and West Fork offering hiking, backpacking, equestrian and mountain bike trails, RV and tent camping, crevice area, swimming pool, nature programs, cabins and interpretive programs. Reservations: 877-879-2741 479-761-3325 11333 W. AR 74 arkansasstateparks.com/devilsden

WIEDERKEHR VILLAGE

1880 WIEDERKEHR WINE CELLARS

Known for its Swiss heritage. Vineyard tours, free wine tasting cellar tours, gift shop, Weingarten Event Center and Wiederkehr Village Wine and Spirits store are all open year-round seven days a week. Wiederkehr Weinkeller Restaurant, housed in the original hand-dug 1880 wine cellar, features awardwinning continental cuisine and is on the National Register of Historic Places. 3324 Swiss Family Dr. wiederkehrwines.com

DIONYSUS WINE AND BREW

Locally owned and operated boutique winery with gift shop and tasting room, brewing supplies and Dionysus' own yurt lodging. 479-209-1234

9017 AR 186 • dionysuswinebrew.com

NEUMEIER WINERY

Winery is located high atop Saint Mary's Mountain and is best known for its uniquely dry muscadine wine. Free tours and tastings by appointment only. Custom pottery by master artisan formed and fired on-site.

479-209-1224 • 3406 AR 186

WINSINW

OZARK FOLKWAYS HERITAGE CENTER

Where the art of today meets the craft traditions of generations past. Music, food, fun and family reach across generations to bring people together. 🗄 🏶

22733 U.S. 71 N. - ozarkfolkways.org



NORTH GENTRAL

BATESVILLE

BATESVILLE COMMUNITY CENTER

Features basketball courts, track, catering kitchen, fitness room, meeting rooms, indoor and outdoor swimming pools, plus lazy river. & 1420 S. 20th St. - batesvilleparks.com

BATESVILLE HISTORIC DOWNTOWN

State's oldest existing city historic commercial district. & 870-793-2378 - Downtown area

BATESVILLE MOTOR SPEEDWAY

A 3/8-mile, dirt oval race track with races March-Sept. 5090 Heber Springs Rd. batesvillemotorspeedway.com

BETHEL AME CHURCH

Oldest religious structure in Batesville and the home of the first Black congregation in the town. 870-793-5590 . 889 Oak St.

JAMESTOWN CRAG

Only sport climbing crag in Northeast Arkansas; includes 100+ bolted climbing routes within a 40-acre area. 870-613-4662 Jamestown Loop

LYON COLLEGE

Founded in 1872 as Arkansas College, this liberal arts college hosts the annual Arkansas Scottish Festival in late April. & 870-307-7000 2300 Highland Rd. = Iyon.edu

LYON COLLEGE HOLLOWAY THEATRE

State-of-the-art facility for collegiate productions and study of the theatre arts in black-box seating for 175 in three-quarterround or proscenium theatre. & 2300 Highland Rd. = Iyon.edu

LYON COLLEGE KRESGE GALLERY

Hosts exhibits by artists and students. & 2300 Highland Dr. - Iyon.edu

MARK MARTIN MUSEUM

NASCAR 2017 Hall of Fame Inductee Mark Martin's cars and trophies are showcased here in a state-of-the-art museum in the town where the legend's racing career started. 1601 Batesville Blvd. markmartinmuseum.com

MELBA THEATER

Renovated theater on Main Street has singlescreen movie theater that seats around 400, plus features live events and private parties. 115 W. Main St. - melbatheater.org

OLD INDEPENDENCE REGIONAL MUSEUM

Award-winning exhibits feature the history of 12 counties, including early settlement, Native Americans, the Civil War and transportation within five galleries. Research library contains family files and early county records. They also offer a gift shop. & 380 S. 9th St. - oirm.org

BIG FLAT

GRAVITY BREWWORKS

Tours, tastings and beer garden available at this locally owned and operated nanobrewery offering small batch, hand-crafted beer. 11512 AR 14 E. gravitybrewworks.com

BULL SHOALS

BULL SHOALS CAVERNS Take guided tours of this 350-million-year-old

limestone cavern that's 59 degrees year-round. 1011 C.S. Woods Blvd. - bullshoalscaverns.com

MOUNTAIN VILLAGE 1890

Re-creation of an Ozark settlement from the 1800s with authentic structures and furnishings. 1011 C.S. Woods Blvd. • 1890village.com

CALICO ROCK

CALICO ROCK HISTORIC DISTRICT On National Register of Historic Places, 23 buildings and structures comprise East Calico Historic District. Walking tour along with solar street lights, quaint shops, restaurants and seasonal farmers market. Main Street = calicorock.us

CALICO ROCK MUSEUM AND VISITOR CENTER

Exhibits from pre-historic period to 1967 with important works culturally significant to Calico Rock and surrounding communities. & 105 Main St. - calicorockmuseum.com

TOM TOMLINSON ART AND SCIENCE CENTER

Important works of folk art, including paintings, sculpture and carvings historically and culturally significant to Calico Rock. Lower level of building dedicated to science. 103 Main St. calicorockmuseum.com

CHEROKEE VILLAGE

CHEROKEE VILLAGE

This 15.000-acre resort and retirement community offers natural beauty of an Ozark forest, two 18-hole golf courses, six swimming pools, a private beach, tennis courts, recreation centers, fitness center, senior center, horseshoe pits, two nature trails and seven lakes for boating or fishing 870-257-5522 - discovercherokeevillage.com

CLINTON

NATURAL BRIDGE

Sandstone rock formation between two buttresses 100 feet long plus two 1800s cabins, a period wagon and moonshine still. & *** 501-745-2357** 1120 Natural Bridge Rd.

SOUTH FORK NATURE CENTER

Offers about 2 miles of public nature trails at west end of Greers Ferry Lake. **962 Bachelor Rd.** southforknaturecenter.org

THREE RIVERS TRAILHEAD

Eight-foot high monolithic water sculpture created by Fayetteville artist Hank Kaminsky depicts elements of area history with images, dates and names. **AR 9 and Main St.**

VAN BUREN COUNTY HISTORICAL SOCIETY MUSEUM

Local and area exhibits along with extensive collection of family information and family group sheets, plus research material on Van Buren County and several surrounding counties. 🖢 🏶 501-745-4066 • 211 3rd St.

COTTER

COTTER RAINBOW BRIDGE

Rainbow-arched bridge built in 1930 over the White River. 870-435-2663 - U.S. 62B

HIS PLACE RESORT

Cabins and lodging with world-class trout fishing on the White River. Offers fishing guides, fly and tackle shop, and rentals of boats, canoes and kayaks. 89 Chamberlain Lane - hisplaceresort.net

RAINBOW DRIVE RESORT

Riverfront cabins and lodges host groups up to 80 people. On-site bait selection with boats, canoes and guide service. Camper cabins and camping available. 669 Rainbow Landing Dr. rainbowdriveresort.com

THE WHITE BIVER INN

All-inclusive luxury lodge in six-bedroom log home with home-cooked meals and river view. Orvis-endorsed fishing guides offer custom packages for trout. 924 County Rd. 174 thewhiteriverinn.com

FAIRFIELD BAY

ATV/UTV TRAILS

More than 90+ miles of trails. Traverse streams, rocks and woods. Trails range from easy to advanced. 501-884-6010 • visitfairfieldbay.com

FAIRFIELD BAY MARINA Offers casual and dinner cruises on Belle of the Bay, daily shuttle service to hike Sugarloaf Mountain island, rentals for ski boats, pontoons, fishing boats, jet skis and a full array of non-motorized water vessels. **4350 AR 330 S.** visitfairfieldbay.com/marina

FAIRFIELD BAY RECREATION CENTER

Eight USTA-certified tennis courts, pickleball, shuffleboard and more. Enjoy open picnic areas with picnic tables and grills, a playground for the kids and lots of shady areas. 501-884-6008 • 153 Chelsea Dr.

INDIAN ROCK HOUSE CAVE

Nestled under a hillside, this natural sandstone grotto was the home of prehistoric cave dwellers. 501-884-4899 - 337 Snead Dr.

LOG CABIN MUSEUM

An 1850s cabin, dismantled and reconstructed on its present site and furnished with items used in a home of the 1880s 335 Snead Dr. ffbchamber.com/things-to-do

NORTH CENTRAL ARKANSAS

ART GALLERY Ongoing exhibits include paintings in oil, watercolor, acrylic and mixed media by local and national artists. 110 Lost Creek Pkwy. - ncafae.org

NORTH CENTRAL ARKANSAS FOUNDATION FOR THE ARTS AND EDUCATION

Featuring professional talent, the foundation sponsors monthly musical concerts in Van Buren, Stone and Cleburne counties. 501-884-6288 - ncafae.org

WOODLAND MEAD MINIATURE GOLF AND DISC GOLF

Two challenging miniature golf courses. Tackle a spectacular water feature at the Harris Cup certified course, or place your bets on who is best at navigating through trees. Nine par-3 holes of disc golf meander through woods and cross a hiking trail, ending at the edge of Ed Leamon Park. 501-884-6008 - visitfairfieldbay.com

THINK TROUT... Think Stetson's!





TROUT FISHING White River • Beautiful Cabins • Large Pool Corporate & Large Groups/Meals • Open Year-Round • Winter Discounts

870-453-8066 • Stetsons-Resort.com

Located on the White River • Flippin, Arkansas

Ad paid for with a combination of state and Ozark Mountain Region funds.

NORTH CENTRAL

FLIPPIN

STETSON'S ON THE WHITE RIVER

Riverview cabins with bait and tackle shop, fishing guides, boat rentals, grills, wi-fi, seasonal riverside pool and optional home-cooked group meals 870-453-8066 = 906 Marion County 7002 stetsons-resort.com

WHITE RIVER TROUT CLUB

Newly remodeled fishing resort on the White River offering individual units, groups units, a meeting space and dining on site. whiterivertroutclub.com

GILBERT

GILBERT GENERAL STORE/

BUFFALO CAMPING & CANOEING Established in 1901, continues to function as a general store and is on National Register of Historic Places. Home to Buffalo Camping and Canoeing, a registered concessionaire on the Buffalo National River for canoes, kayaks, rafts and cabin rentals. 1 Frost St. • gilbertstore.com

GREERS FERRY

ECLECTIC ESTATES

Retail store features delightfully different, affordably unique and limited-edition finds from the most distinctive estates in the south and beyond. eclecticestates.com

TRACY'S ON THE LAKE

Hot spot for jewelry, clothing and local artworks; hair salon, painting parties, yoga and pilates. 501-691-4838 • 7905 Edgemont Rd.



HARDY

HARDY MAIN STREET DISTRICT

Variety of shops cater to visitors seeking antiques, oddities, art and much more in pre-WWI buildings along the beautiful Spring River. 870-856-3571

mainstreethardy.com

LOBERG PARK

Located along the Spring River one block off Hardy's historic Main Street; includes a scenic river walk, playgrounds and pavilions. & 870-856-3811 - Loberg Dr. and Spring St.

SPRING RIVER

Outfitters and launch facilities available along Mammoth Spring-Hardy stretch (17 miles). Crystal clear with long pools and whitewater falls. Scenery mostly hardwood forest with some rocky bluffs. **870-856-3210** Access is from U.S. 63

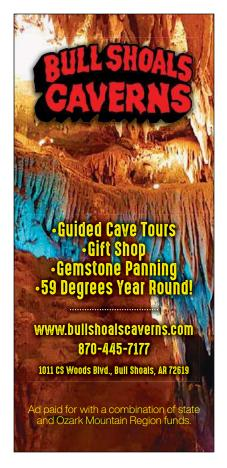
HEBER SPRINGS

BIG CREEK NATURAL AREA

Rugged 2.4 miles of trails and nature study; hunting and fishing; 200-foot bluffs and 3.5 miles of Big Creek. 501-324-9619 Off AR 110 near Wilburn

BRIDAL VEIL FALLS

Beautiful place to take in natural beauty at an elevation of 584 feet above sea level with hiking trail to see the falls. 501-362-4901 • Off AR 25



CLEBURNE COUNTY HISTORICAL SOCIETY

Museum and genealogy research library with a large collection of historical photos and artifacts, as well as other records. Located in the historic Old Post Office. 102 E. Main St. - cleburnehistory.info

COLLINS CREEK

(CATCH-AND-RELEASE AREA) Near the Greers Ferry Fish Hatchery, includes catch-and-release trout fishing area for youngsters (under age 16) plus hiking trail and nature-watching opportunities. 501-362-2416 • Off AR 25

GEM MOVIE THEATRE

Restored movie house showing current releases; 3-D capability. 117 W. Main St. - gemmovietheatre.com

GREERS FERRY LAKE

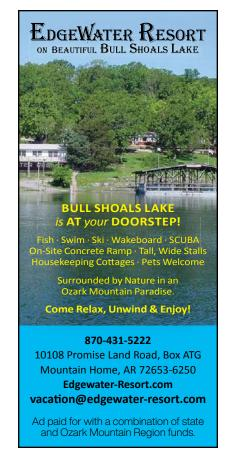
NATIONAL FISH HATCHERY Visitor center with aquarium and self-guided hatchery tours located just north of the dam off AR 25. 349 Hatchery Rd. fws.gov/greersferry

JEFF ANDERSON MEMORIAL TRAIL

Bicycle trail - NO motorized vehicles. Path winds through woods along shoreline of Greers Ferry Lake. Near Sandy Beach at the end of Front Street

JFK OVERLOOK PARK

A covered shelter provides year-round viewing of the Little Red River and is located near Greers Ferry Dam, dedicated by President Kennedy in 1963. 501-362-2416 • AR 25B N.



NORTH CENTRAL

JOSH PARK MEMORIAL TRAIL

Used by cross-country runners, joggers and bikers, it stretches a total of 6,485 feet with five shorter trails ranging from 550 feet to 886 feet. Off AR 25B N. by Greers Ferry Dam cleburnecountyar.com/hiking-and-trails

LITTLE RED RIVER

Numerous outfitters and resorts available on this premier-class trout stream where "Rip" Collins in 1992 landed a then-world-record 40-pound, 4-ounce brown. **501-362-9067**

MOSSY BLUFF DISC GOLF COURSE

Dedicated 18-hole course of 5,426 feet, winds up and down a mountainside with beautiful scenery. Located behind the William Carl Garner Visitor Center. **501-362-2416**

MOSSY BLUFF TRAIL AND BUCKEYE TRAIL

Mossy Bluff Trail is 16 miles round-trip and includes a stop at a scenic overlook. Buckeye Trail (660 feet) from the visitor center is paved and handicapped accessible. 501-362-2416

700 Heber Springs Rd. N.

At William Carl Garner Visitor Center cleburnecountyar.com/hiking-and-trails

PRIM ROCKS

Prim in northern Cleburne County is known for its proliferation of large, round sandstone boulders ranging in diameter from one to four feet; part of the Bloyd/Hale Formations of Morrowan age in the Pennsylvania System deposited some 300 million years ago. **501-362-2444**

SANDY BEACH ON GREERS FERRY LAKE

A 5-acre beach with more than 1,500 feet of shoreline, pavilion and sand volleyball court. **501-362-4901 - cityofhebersprings.com**

SHOPPING/ART GALLERIES

Stroll through antique stores, art galleries, gift and other shops starting around the Court Square surrounding historic Cleburne County Courthouse and continuing east and west of Main Street. Along AR 25B

SPRING PARK

Home to several mineral springs, skateboard park, playgrounds, picnic tables, basketball courts and amphitheater. 501-362-4901

N. Broadway and E. Main streets cityofhebersprings.com

SUGARLOAF MOUNTAIN

Stands high above the valley formed by the Little Red River with trail access off AR 110 E. just past the Heber Springs Folklore Society Building. 501-362-5858 Trailhead Road off AR 110

sugarloafheritagecouncil.org

SUGAR LOAF MOUNTAIN NATIONAL NATURE TRAIL

Located on an island in the middle of Greers Ferry Lake, this 1-mile trail takes hikers up the first designated National Scenic Trail in America for a panoramic view. Take the Sugar Loaf Shuttle from Fairfield Bay Marina, or venture on your own by boat, canoe or kayak. **501-884-6030**

SWAN SIGHTINGS ON MAGNESS LAKE

See Trumpeter swans at a bird sanctuary. Birds use Magness Lake as a Midwest wintering ground. They arrive mid-November and stay until early March. 501-362-2444 544 Hays Rd. • heber-springs.com

WILLIAM CARL GARNER VISITOR CENTER

Features 20-minute slide program about the Little Red River and its history, exhibit area, auditorium, children's touch table and replica of former world-record 40-pound, 4-ounce brown trout caught in the Little Red River. **501-362-9067 700 Heber Springs Rd. N.**

HORSESHOE BEND

CROWN LAKE

In the center of Horseshoe Bend, Crown Lake is a peaceful 645-acre reservoir that allows swimming, boating, diving and fishing, and includes a public pier.

LAKEVIEW

BULL SHOALS-WHITE RIVER STATE PARK

This 732-acre park lies both above and below massive Bull Shoals Dam with facilities stretching along the White River: camping (including Rent-an-RV), pavilions, marina/store, hiking/ mountain biking trails, interpretive programs, day-use park, picnic sites and James A. Gaston Visitor Center featuring state-of-the-art exhibits, aquariums, a gift shop, theater, barrier-free hiking trail and observation tower. & & Reservations: 870-445-3629

Off AR 178 - arkansasstateparks.com/ bullshoalswhiteriver

GASTON'S WHITE RIVER RESORT AND RESTAURANT

Modern cabins and villa with fine dining in riverside restaurant. Trout fishing, seasonal pool, tennis, hiking trails, lounge, gift shop and private air strip. **1777 River Rd. = gastons.com**

LESLIE

LESLIE

Known as "The Chocolate Roll Capital of the World" with 1920s-era charm, this peaceful village of less than 500 citizens boasts an active community theater, art gallery, museum, antique shops and the only "old-world" brick-oven bakery in the Ozarks, & U.S. 65 and AR 66 facebook.com/lesliearkansas

OZARK HERITAGE ARTS CENTER AND MUSEUM

Home of 400-seat Killebrew Theater, Heritage Museum and Art Gallery housed in historic stone building constructed by the WPA in 1938. Offers live music the second Saturday of each month. **410 Oak St. - facebook.com/ohacleslie**

SERENITY FARM BREAD

Watch artisan bakers load the massive wood-fired brick oven with hand-shaped loaves using ancient techniques perfected in Europe over the centuries to make naturally leavened bread. **423 Main St. • serenityfarmbread.us**

MAMMOTH SPRING

ARKANSAS WELCOME CENTER

Offers free Westrock coffee and Wi-Fi. Open 9 a.m. to 5 p.m., seven days a week. Summer hours extended by one hour. Closed New Year's Day, Easter, Thanksgiving Day, Christmas Day and a half-day Christmas Eve.

870-625-7364 • 17 U.S. 63 N. arkansas.com/arkansas-welcome-centers

MAMMOTH SPRING STATE PARK

Mammoth Spring flows at an average hourly rate of almost 10 million gallons of 58-degree water. Its pour-off creates the Spring River, a popular year-round canoe and fishing stream. Park includes an Arkansas Welcome Center, 1886 Railroad Depot Museum, nature trail, picnic sites, pavilion, playground and early hydroelectric power dam. **17 U.S. 63 N.**

arkansasstateparks.com/mammothspring

SOUTH FORK OF THE SPRING RIVER

Flowing nearly 19 miles through picturesque sections of the Ozark Mountains before meeting the Spring River, South Fork features Class I and II rapids and is a top stream for smallmouth bass.

MARSHALL

KENDA DRIVE-IN

Unique landmark operating since 1966, this old-style yet fully modern, all digital, first-run movie drive-in theater is open year-round; it even supplies car heaters in the winter. **107 Westwood Dr. - kendadrivein.com**

MOUNTAIN HOME

EDGEWATER RESORT & LODGE

Furnished housekeeping cottages with view of Bull Shoals Lake. Free stall included with cottage rental. Boat ramp, pontoon and bass boat rentals. **10108 Promise Land Rd.** edgewater-resort.com

MOUNTAIN HOME ENTERTAINMENT DISTRICT

Mountain Home was the first city in the state to establish an entertainment district in 2019. An open container zone is permitted between the hours of 4:30 p.m. and midnight daily within the boundaries of the district, which is centered on its downtown area.

QUARRY MARINA

Full-service boat dock beside Lake Norfork. Pontoon rentals and water sports equipment, swimwear, tackle and bait, Mercury motors and fishing guides available.

209 Quarry Park Point quarrymarina.com

RAPPS BARREN BREWING COMPANY

Taproom with several selections of premium crafted beer, plus non-alcoholic options of root beer and cream soda. 601 S. Baker St. rappsbarrenbrewing.com

RAPPS BARREN SETTLEMENT

Historic buildings in a village setting to illustrate Mountain Home's early days, located in Cooper City Park. **870-424-9311 - 1101 Spring St.**

MOUNTAIN VIEW

ARKANSAS CRAFT GUILD AND GALLERY

Gallery features traditional and contemporary art and fine crafts of juried guild members from across the state. Artisans Market in April and October, plus Christmas Showcase first weekend in December at the Arkansas State Fairgrounds in Little Rock. & **104 E. Main St. arkansascraftguild.org**

BLANCHARD SPRINGS CAVERNS

Take guided walks and wild cave tours of one of the few developed cave systems operated by U.S. Forest Service. Open all year. Visitor Center with gift shop, books, maps and educational material. Wi-Fi spots available on cave tour. & **Off AR 14 E. • recreation.gov/ticket/**

Off AR 14 E. • recreation.gov/ticket/ facility/233266

JIMMY DRIFTWOOD'S BARN


bolk, gospel, country and bluegrass performed by local performers and friends from around the country. Show times on Friday and Sunday. 19775 AR 5 N.

jimmydriftwoodmusicbarn.com

LOCO ROPES AT OZARK FOLK CENTER STATE PARK

State-of-the-art treetop adventure park experience with zipline and free fall. High-wire ropes course offers three different segments and more than 30 challenges. **1025A Park Ave. = locoropes.com**





Ad paid for with a combination of state and Ozark Mountain Region funds.



870.499.5388 • Hwy. 5 S, by Norfork Dam on Hwy. 177 • GPS: Lat: 32.260992 Long: -92.241819 Ad paid for with a combination of state and Ozark Mountain Region funds.

NORTH CENTRAL

MOUNTAIN VIEW TOURISM AND VISITOR CENTER

Comprehensive information on music and comedy shows, dancing, folk music, musical instrument workshops, craft shows, festivals and events, outdoor activities, restaurants, lodging and worship centers. 122 W. Main St.

mountainviewtourism.com

OZARK FOLK CENTER STATE PARK

Visit working craft artisans and folk musicians. Learn how iron is forged, soap is made, wool is woven and experience more than 20 crafts. Purchase handcrafted goods. Hear live string band music on the outdoor stage. Acoustic Southern Mountain music and special concerts offered as evening shows in the 1,000-seat theater. Also 60 duplex cabins, conference center, restaurant, visitor center, gift shop, youth programs and Heritage Herb Garden. 🕁 🍲 1032 Park Ave. ozarkfolkcenter.com

OZARK NATIONAL FOREST, SYLAMORE DISTRICT

Explore 130,000 acres of hardwood forests, spring-fed creeks, two adjoining rivers, limestone bluffs and grassy meadows; campsites at Gunner Pool, Barkshed and Blanchard Springs; hiking, mountain biking, horseback trails, creek swimming and fishing. 870-269-3228 Off AR 14 N.

& SUITES

CHOICE

Get vour

money's worth.

SYLAMORE CREEK TRAIL

A 14-mile Ozark National Forest trail named for the scenic, free-flowing stream it follows past waterfalls, natural springs, limestone bluffs and lush forest with three campgrounds along the trail route and extension that ties this trail into the Ozark Highlands National Recreation Trail 870-269-3228 . Off AR 14 N.

SYLLAMO MOUNTAIN BIKE TRAIL

Designated IMBA EPIC Ride located in the Sylamore District of the Ozark National Forest north of Mountain View; trail offers more than 50 miles for novice to advanced bikers; mostly single-track. Five interconnecting loops accessible from the trailhead on AR 5, plus three trailheads on Green Mountain Road. 870-269-3228 • Off AR 14 N.

URBAN FORGE

Artisan-led maker of highly crafted, hand-forged iron products for hearth, home and hospitality institutions all across the country. 201 W. Main St. - urbanforge.com

NORFORK

JACOB WOLF HOUSE HISTORIC SITE

Near the White River, the Jacob Wolf home was built in the early 1800s and is believed to be the oldest log structure in Arkansas. Tours available on request. AR 5 arkansaspreservation.com

NORFORK BREWING COMPANY

Beers are brewed with the finest local ingredients, organic and local where possible, and in every case using the best and freshest ingredients possible. Also offers wine, food and live music. 13980 AR 5 S. - nfbrew.com

QUALITY INN & SUITES

Mountain Home, AR 72653

1031 Highland Circle

Book your room

with us today at

ChoiceHotels.com/AR607

870.424.9000

It's **Quality**® Time.

- Free hot, fresh and healthy breakfast
- Free Wi-Fi
- Meeting space
- In-room refrigerator & microwave
- Fitness room



Ad paid for with a combination of state and Ozark Mountain Region funds.

NORFORK NATIONAL FISH HATCHERY

Learn how millions of trout are grown at the state's most productive trout facility. Children may fish at the hatchery's Dry Run Creek. 1414 AR 177 S. • fws.gov/norfork

PEEL

PEEL FERRY

Last public ferryboat operating in the state transports vehicles and passengers across a section of the big lake during daytime hours only. 870-436-5666 • Along AR 125, West Shore of Bull Shoals Lake

SALEM

OZARK MOUNTAIN MUSIC MAKERS Local and regional acts perform on Saturday nights. 870-895-3004 . U.S. 62/412 facebook.com/ozarkmountainmusicmakers

SHIRI FY

WALK RAILROAD HISTORY HIKING TRAIL One-mile pathway follows the old roadbed of the historic Missouri & North Arkansas Railway. Along AR 16

ST. JOE

BUFFALO RIVER OUTFITTERS

Buffalo River Outfitters is where you will find some of the best cabin rentals, apparel, river supplies and fun souvenirs to remember your trip. Give us a call or stop by! 870-439-2200 9664 N. Hwy. 65 buffaloriveroutfitters.com

HISTORIC ST. JOE DEPOT MUSEUM

Opened in 1902 and closed in 1946, the St. Joe Train Depot is now on the National Registry of Historic Buildings and contains a Civil War historic marker. U.S. 65 South stjoearkansas.org

TYLER BEND VISITOR CENTER -BUFFALO NATIONAL RIVER

Operated by the National Park Service, facility welcomes visitors with a museum exhibit, theater and bookstore. 170 Ranger Rd. - nps.gov/buff

YELLVILLE

BUFFALO RIVER FLOAT SERVICE

Canoe, kayak, tube and raft rentals and guide services on the Buffalo National River and Crooked Creek. Shuttle services include area campgrounds. 11637 Hwy. 14 S. buffaloriverfloatservice.com

CROOKED CREEK

Known for smallmouth bass fly fishing. 870-449-4676 • Off U.S. 62

RUSH HISTORIC DISTRICT -

BUFFALO NATIONAL RIVER Town of Rush was established in the 1880s after zinc mining started along the Buffalo River and is now a ghost town under the protection of the National Park Service with a trail and interpretive exhibits 870-449-4311 • Off AR 14 S.

WILD BILL'S OUTFITTER

Buffalo River and Crooked Creek rentals for canoes, kayaks, rafts and jon boats; guided fishing trips; mountain cabins and accommodations for two to 32 guests. 23 Hwy. 268 E. wildbillsoutfitter.com

1880 Wiederkehr Wine Cellars	. 171
1886 Crescent Hotel and Spa	
1894 City Market & Art Gallery	
1912 E.A. Williams Chapel and Museum	
1929 Hotel Seville	
21c Museum Hotel	.152
4D Adventure	.142
8th Street Market	.152
AC Hotel by Marriott	
Ace of Clubs House.	
Adventureworks Hot Springs	.142
A.G. Russell Knives, Inc	
Albert Pike Recreation Area	140
Albert Pike School.	. 171
All Things Arkansas	
Allen House, The	
Allman/Bevis Sports Complex	
Alma Aquatic Park	
Alma Performing Arts Center	
Altus Area Coal Miner's Memorial	.152
Altus Heritage House Museum	.152
Anita Lynn Historic Tours	
Apollo on Emma, The.	
Argenta Arts and Entertainment District	
Argenta Community Theater	.135
Argenta Drug Store	.135
Argenta Farmers Market	.135
Argenta Plaza	.135
Arkadelphia Aquatic Park.	
Arkadia Retrocade	
Arkansas & Missouri Railroad 17	
Arkansas Air and Military Museum	
Arkansas Alligator Farm and Petting Zoo	.142
Arkansas Blarnev Stone	.142
Arkansas Blarney Stone	.142 130
Arkansas Civil Rights Heritage Walk	130
Arkansas Civil Rights Heritage Walk Arkansas Country Doctor Museum	130 .164
Arkansas Civil Rights Heritage Walk Arkansas Country Doctor Museum Arkansas Craft Guild and Gallery	130 .164 . 174
Arkansas Civil Rights Heritage Walk Arkansas Country Doctor Museum Arkansas Craft Guild and Gallery Arkansas Entertainers Hall of Fame	130 .164 . 174
Arkansas Civil Rights Heritage Walk Arkansas Country Doctor Museum Arkansas Craft Guild and Gallery Arkansas Entertainers Hall of Fame Arkansas Game and Fish Foundation	130 .164 .174 .126
Arkansas Civil Rights Heritage Walk Arkansas Country Doctor Museum Arkansas Craft Guild and Gallery Arkansas Entertainers Hall of Fame Arkansas Game and Fish Foundation	130 .164 .174 .126
Arkansas Civil Rights Heritage Walk Arkansas Country Doctor Museum Arkansas Craft Guild and Gallery Arkansas Entertainers Hall of Fame Arkansas Game and Fish Foundation Shooting Sports Complex	130 .164 . 174 .126 .129
Arkansas Civil Rights Heritage Walk Arkansas Country Doctor Museum Arkansas Craft Guild and Gallery Arkansas Entertainers Hall of Fame Arkansas Game and Fish Foundation Shooting Sports Complex Arkansas Governor's Mansion	130 .164 .174 .126 .129 130
Arkansas Civil Rights Heritage Walk Arkansas Country Doctor Museum Arkansas Craft Guild and Gallery Arkansas Entertainers Hall of Fame Arkansas Game and Fish Foundation Shooting Sports Complex Arkansas Governor's Mansion Arkansas Historic Wine Museum	130 .164 .174 .126 .129 130
Arkansas Civil Rights Heritage Walk Arkansas Country Doctor Museum Arkansas Craft Guild and Gallery Arkansas Entertainers Hall of Fame Arkansas Game and Fish Foundation Shooting Sports Complex Arkansas Governor's Mansion Arkansas Historic Wine Museum Arkansas History Commission	130 .164 .174 .126 .129 130 .165
Arkansas Civil Rights Heritage Walk Arkansas Country Doctor Museum Arkansas Craft Guild and Gallery Arkansas Entertainers Hall of Fame Arkansas Game and Fish Foundation Shooting Sports Complex Arkansas Governor's Mansion Arkansas Historic Wine Museum Arkansas History Commission and State Archives	130 .164 .174 .126 .129 130 .165
Arkansas Civil Rights Heritage Walk Arkansas Country Doctor Museum Arkansas Craft Guild and Gallery Arkansas Entertainers Hall of Fame Arkansas Game and Fish Foundation Shooting Sports Complex Arkansas Governor's Mansion Arkansas Historic Wine Museum Arkansas History Commission	130 .164 .174 .126 .129 130 .165
Arkansas Civil Rights Heritage Walk Arkansas Country Doctor Museum Arkansas Craft Guild and Gallery Arkansas Entertainers Hall of Fame Arkansas Game and Fish Foundation Shooting Sports Complex Arkansas Governor's Mansion Arkansas Historic Wine Museum Arkansas History Commission and State Archives Arkansas Inland Maritime Museum Arkansas Municipal Auditorium	130 .164 .174 .126 .129 130 .165 130 .135 150
Arkansas Civil Rights Heritage Walk Arkansas Country Doctor Museum Arkansas Craft Guild and Gallery Arkansas Entertainers Hall of Fame Arkansas Game and Fish Foundation Shooting Sports Complex Arkansas Governor's Mansion Arkansas Historic Wine Museum Arkansas History Commission and State Archives Arkansas Inland Maritime Museum Arkansas Municipal Auditorium	130 .164 .174 .126 .129 130 .165 130 .135 150
Arkansas Civil Rights Heritage Walk Arkansas Country Doctor Museum Arkansas Craft Guild and Gallery Arkansas Entertainers Hall of Fame Arkansas Game and Fish Foundation Shooting Sports Complex Arkansas Governor's Mansion Arkansas Historic Wine Museum Arkansas History Commission and State Archives Arkansas Municipal Auditorium Arkansas Museum of Fine Arts	130 .164 .174 .126 .129 130 .165 130 .135 150 130
Arkansas Civil Rights Heritage Walk Arkansas Country Doctor Museum Arkansas Craft Guild and Gallery Arkansas Entertainers Hall of Fame Arkansas Entertainers Hall of Fame Arkansas Game and Fish Foundation Shooting Sports Complex Arkansas Governor's Mansion Arkansas Historic Wine Museum Arkansas History Commission and State Archives Arkansas Inland Maritime Museum Arkansas Museum of Fine Arts Arkansas Museum of Natural Resources	130 .164 .174 .126 .129 130 .165 130 .135 150 130 .149
Arkansas Civil Rights Heritage Walk Arkansas Country Doctor Museum Arkansas Craft Guild and Gallery Arkansas Entertainers Hall of Fame Arkansas Game and Fish Foundation Shooting Sports Complex Arkansas Governor's Mansion Arkansas Historic Wine Museum Arkansas History Commission and State Archives Arkansas Inland Maritime Museum Arkansas Municipal Auditorium Arkansas Museum of Fine Arts Arkansas Museum of Natural Resources Arkansas National Guard Museum	130 .164 .174 .126 .129 130 .165 130 .135 150 130 .149 .135
Arkansas Civil Rights Heritage Walk Arkansas Country Doctor Museum Arkansas Craft Guild and Gallery Arkansas Entertainers Hall of Fame Arkansas Game and Fish Foundation Shooting Sports Complex Arkansas Governor's Mansion Arkansas Historic Wine Museum Arkansas History Commission and State Archives Arkansas Inland Maritime Museum Arkansas Municipal Auditorium Arkansas Museum of Fine Arts Arkansas Museum of Natural Resources Arkansas National Guard Museum Arkansas Post Museum State Park	130 .164 .174 .126 .129 130 .165 130 .135 150 130 .149 .135 .123
Arkansas Civil Rights Heritage Walk Arkansas Country Doctor Museum Arkansas Craft Guild and Gallery Arkansas Entertainers Hall of Fame Arkansas Game and Fish Foundation Shooting Sports Complex Arkansas Governor's Mansion Arkansas Historic Wine Museum Arkansas History Commission and State Archives Arkansas Inland Maritime Museum Arkansas Muncipal Auditorium Arkansas Museum of Fine Arts Arkansas Museum of Natural Resources Arkansas National Guard Museum Arkansas Post Museum State Park Arkansas Post National Memorial	130 .164 .174 .126 .129 130 .165 130 .135 150 130 .149 .135 .123 .123
Arkansas Civil Rights Heritage Walk Arkansas Country Doctor Museum Arkansas Craft Guild and Gallery Arkansas Entertainers Hall of Fame Arkansas Game and Fish Foundation Shooting Sports Complex Arkansas Governor's Mansion Arkansas Historic Wine Museum Arkansas History Commission and State Archives Arkansas Inland Maritime Museum Arkansas Municipal Auditorium Arkansas Museum of Fine Arts Arkansas Museum of Natural Resources Arkansas National Guard Museum Arkansas Post Museum State Park Arkansas Post National Memorial Arkansas Public Theatre at the Victory	130 .164 .174 .126 .129 130 .165 130 .135 150 130 .135 .135 .123 .123 .123 166
Arkansas Civil Rights Heritage Walk Arkansas Country Doctor Museum Arkansas Craft Guild and Gallery Arkansas Entertainers Hall of Fame Arkansas Entertainers Hall of Fame Arkansas Game and Fish Foundation Shooting Sports Complex Arkansas Governor's Mansion Arkansas Historic Wine Museum Arkansas History Commission and State Archives Arkansas Municipal Auditorium Arkansas Museum of Fine Arts Arkansas Nuseum of Natural Resources Arkansas Post National Guard Museum Arkansas Post National Memorial Arkansas Post Matomal Memorial	130 .164 .174 .126 .129 130 .165 130 .135 130 .135 130 .149 .135 .123 .123 166 .126
Arkansas Civil Rights Heritage Walk Arkansas Country Doctor Museum Arkansas Craft Guild and Gallery Arkansas Entertainers Hall of Fame Arkansas Entertainers Hall of Fame Arkansas Game and Fish Foundation Shooting Sports Complex Arkansas Governor's Mansion Arkansas Historic Wine Museum Arkansas History Commission and State Archives Arkansas Municipal Auditorium Arkansas Museum of Fine Arts Arkansas Nuseum of Natural Resources Arkansas Post National Guard Museum Arkansas Post National Memorial Arkansas Post Matomal Memorial	130 .164 .174 .126 .129 130 .165 130 .135 130 .135 130 .149 .135 .123 .123 166 .126
Arkansas Civil Rights Heritage Walk Arkansas Country Doctor Museum Arkansas Craft Guild and Gallery Arkansas Entertainers Hall of Fame Arkansas Entertainers Hall of Fame Arkansas Game and Fish Foundation Shooting Sports Complex Arkansas Governor's Mansion Arkansas Historic Wine Museum Arkansas History Commission and State Archives Arkansas Municipal Auditorium Arkansas Museum of Fine Arts Arkansas Nuseum of Natural Resources Arkansas Post Nuseum State Park Arkansas Post National Memorial Arkansas Post National Memorial Arkansas Post National Memorial Arkansas Post National Memorial Arkansas Railroad Museum	130 .164 .174 .126 .129 130 .165 130 .135 150 130 .135 .123 .123 .123 166 .126 .135
Arkansas Civil Rights Heritage Walk Arkansas Country Doctor Museum Arkansas Craft Guild and Gallery Arkansas Entertainers Hall of Fame Arkansas Entertainers Hall of Fame Arkansas Game and Fish Foundation Shooting Sports Complex Arkansas Governor's Mansion Arkansas Historic Wine Museum Arkansas History Commission and State Archives Arkansas Muncipal Auditorium Arkansas Museum of Fine Arts Arkansas Nuseum of Natural Resources Arkansas Post Museum State Park Arkansas Post Museum Memorial Arkansas Ruincing Auditorium Arkansas Ruseum of Ine Arts Arkansas Respent National Guard Museum Arkansas Post Museum State Park Arkansas Republic Theatre at the Victory Arkansas Regional Innovation Hub Arkansas Repertory Theatre.	130 .164 .174 .126 .129 130 .165 130 .135 150 130 .135 .123 .123 .123 .123 .126 .126 .135 130
Arkansas Civil Rights Heritage Walk Arkansas Country Doctor Museum Arkansas Craft Guild and Gallery Arkansas Entertainers Hall of Fame Arkansas Entertainers Hall of Fame Arkansas Game and Fish Foundation Shooting Sports Complex. Arkansas Governor's Mansion Arkansas Historic Wine Museum Arkansas History Commission and State Archives. Arkansas Municipal Auditorium Arkansas Museum of Fine Arts Arkansas National Guard Museum Arkansas Post Museum State Park Arkansas Railroad Museum Arkansas Regional Innovation Hub Arkansas Regentory Theatre. Arkansas Regional Innovation Hub	130 .164 .174 .126 .129 130 .165 130 .135 .130 .135 .123 .123 .123 .123 .123 .123 .126 .135 .130 .135 .126
Arkansas Civil Rights Heritage Walk Arkansas Country Doctor Museum Arkansas Craft Guild and Gallery Arkansas Entertainers Hall of Fame Arkansas Entertainers Hall of Fame Arkansas Game and Fish Foundation Shooting Sports Complex. Arkansas Historic Wine Museum Arkansas Historic Wine Museum Arkansas History Commission and State Archives. Arkansas Muncipal Auditorium Arkansas Museum of Fine Arts Arkansas National Guard Museum Arkansas Post Museum State Park Arkansas Railroad Museum Arkansas Railroad Museum Arkansas Railroad State Archives Arkansas Museum of Integrating Auditorium Arkansas Museum of Natural Resources Arkansas Ruseum of Natural Resources Arkansas Post Museum State Park Arkansas Regional Innovation Hub Arkansas Regional Innovation Hub Arkansas Regional State Park Arkansas Reiver Arkansas Reiver Arkansas Railroad Museum	130 .164 .174 .126 .129 130 .165 130 .135 .130 .135 .123 .123 .123 .123 .123 .123 .123 .123
Arkansas Civil Rights Heritage Walk Arkansas Country Doctor Museum Arkansas Craft Guild and Gallery Arkansas Craft Guild and Gallery Arkansas Entertainers Hall of Fame Arkansas Entertainers Hall of Fame Arkansas Game and Fish Foundation Shooting Sports Complex. Arkansas Governor's Mansion Arkansas Historic Wine Museum Arkansas History Commission and State Archives. Arkansas Muncipal Auditorium Arkansas Museum of Fine Arts Arkansas National Guard Museum Arkansas Post Museum State Park Arkansas Regional Innovation Hub Arkansas Repertory Theatre. Arkansas River Arkansas River Arkansas River	130 .164 .174 .126 .129 130 .165 130 .135 .123 .123 .123 .123 .123 .123 .125 130 .135 .130 .135 .130 .135 .130
Arkansas Civil Rights Heritage Walk Arkansas Contry Doctor Museum Arkansas Craft Guild and Gallery Arkansas Craft Guild and Gallery Arkansas Entertainers Hall of Fame Arkansas Game and Fish Foundation Shooting Sports Complex Arkansas Governor's Mansion Arkansas Historic Wine Museum Arkansas History Commission and State Archives Arkansas Municipal Auditorium Arkansas Museum of Fine Arts Arkansas Post Museum Arkansas Post Museum State Park Arkansas Post Museum Arkansas Regional Innovation Hub Arkansas River Arkansas River Trail. Arkansas River Valley Arts Center	130 164 .174 .129 130 .165 130 .165 130 .135 130 .135 130 .149 .123 .123 .123 .123 .123 .123 .123 .126 .126 .126 .126 .126 .129 .130 .135 .130 .145 .126 .129 .130 .145 .129 .130 .145 .129 .130 .145 .129 .130 .145 .129 .135 .123 .126
Arkansas Civil Rights Heritage Walk Arkansas Country Doctor Museum Arkansas Craft Guild and Gallery Arkansas Craft Guild and Gallery Arkansas Entertainers Hall of Fame Arkansas Entertainers Hall of Fame Arkansas Game and Fish Foundation Shooting Sports Complex. Arkansas Governor's Mansion Arkansas Historic Wine Museum Arkansas History Commission and State Archives. Arkansas Muncipal Auditorium Arkansas Museum of Fine Arts Arkansas National Guard Museum Arkansas Post Museum State Park Arkansas Regional Innovation Hub Arkansas Repertory Theatre. Arkansas River Arkansas River Arkansas River	130 164 .174 .129 130 .165 130 .165 130 .135 130 .135 130 .149 .123 .123 .123 .123 .123 .123 .123 .126 .126 .126 .126 .126 .129 .130 .135 .130 .145 .126 .129 .130 .145 .129 .130 .145 .129 .130 .145 .129 .130 .145 .129 .135 .123 .126
Arkansas Civil Rights Heritage Walk Arkansas Contry Doctor Museum Arkansas Craft Guild and Gallery Arkansas Craft Guild and Gallery Arkansas Entertainers Hall of Fame Arkansas Game and Fish Foundation Shooting Sports Complex Arkansas Governor's Mansion Arkansas Historic Wine Museum Arkansas History Commission and State Archives Arkansas Municipal Auditorium Arkansas Museum of Fine Arts Arkansas Post Museum Arkansas Post Museum State Park Arkansas Post Museum Arkansas Regional Innovation Hub Arkansas River Arkansas River Trail. Arkansas River Valley Arts Center	130 .164 .174 .129 130 .165 130 .135 150 130 .135 150 130 .149 .135 150 130 .149 .123 166 .126 .123 166 .135 130 .135 166
Arkansas Civil Rights Heritage Walk Arkansas Contry Doctor Museum Arkansas Craft Guild and Gallery Arkansas Entertainers Hall of Fame Arkansas Governor's Mansion Arkansas Governor's Mansion Arkansas Historic Wine Museum Arkansas History Commission and State Archives Arkansas Municipal Auditorium Arkansas Museum of Fine Arts Arkansas Nuseum of Fine Arts Arkansas National Guard Museum Arkansas Post Nuseum State Park Arkansas Post National Memorial Arkansas Regional Innovation Hub Arkansas Regional Innovation Hub Arkansas River Arkansas River Valley Arts Center Arkansas River Valley Nature Center Arkansas River Valley Nature Center Arkansas River Valley Nature Center	130 .164 .174 .126 .129 130 .165 130 .135 150 130 .149 .135 .123 166 .123 166 .135 130 .123 166 .135 166 160 166 .128
Arkansas Civil Rights Heritage Walk Arkansas Country Doctor Museum Arkansas Craft Guild and Gallery Arkansas Entertainers Hall of Fame Arkansas Governor's Mansion Arkansas Governor's Mansion Arkansas Historic Wine Museum Arkansas History Commission and State Archives Arkansas Inland Maritime Museum Arkansas Museum of Fine Arts Arkansas Museum of Natural Resources Arkansas National Guard Museum Arkansas Post Museum State Park Arkansas Post National Memorial Arkansas Rogional Innovation Hub Arkansas Regional Innovation Hub Arkansas River Trail. Arkansas River Valley Arts Center Arkansas River Valley Nature Center Arkansas River Visitor Center	130 .164 .174 .126 .129 130 .165 130 .135 150 130 .149 .135 .123 .123 .123 .123 .123 .126 .135 .130 .135 .130 .135 .130 .135 .130 .135 .123 .123 .126 .135 .126 .128 .129 .130 .135 .123 .123 .123 .123 .125 .123 .125 .125 .123 .125 .125 .123 .125 .125 .123 .125 .125 .125 .125 .125 .123 .125 .125 .125 .125 .125 .123 .125 .126 .135 .126 .135 .126 .135 .126 .135 .126 .135 .126 .135 .126 .135 .126 .135 .126 .135 .126 .135 .126 .135 .126 .135 .126 .135 .126 .135 .126 .135 .126 .135 .128
Arkansas Civil Rights Heritage Walk Arkansas Country Doctor Museum Arkansas Craft Guild and Gallery Arkansas Entertainers Hall of Fame Arkansas Governor's Mansion Arkansas Historic Wine Museum Arkansas History Commission and State Archives Arkansas Inland Maritime Museum Arkansas Municipal Auditorium Arkansas Museum of Fine Arts Arkansas Nuseum of Natural Resources Arkansas National Guard Museum Arkansas Post Museum State Park Arkansas Post National Memorial Arkansas Regional Innovation Hub Arkansas Repertory Theatre Arkansas River 126, 128 Arkansas River Valley Nature Center Arkansas River Visitor Center Arkansas River Visitor Center Arkansas Shakespeare Theatre Arkansas River Visitor Center Arkansas State Capitol	130 .164 .174 .126 .129 130 .165 130 .135 150 130 .149 .135 .123 .123 .123 .123 .123 .126 .135 .130 .135 .130 .135 .130 .135 .130 .135 .123 .123 .126 .135 .126 .128 .129 .130 .135 .123 .123 .123 .123 .125 .123 .125 .125 .123 .125 .125 .123 .125 .125 .123 .125 .125 .125 .125 .125 .123 .125 .125 .125 .125 .125 .123 .125 .126 .135 .126 .135 .126 .135 .126 .135 .126 .135 .126 .135 .126 .135 .126 .135 .126 .135 .126 .135 .126 .135 .126 .135 .126 .135 .126 .135 .126 .135 .126 .135 .128
Arkansas Civil Rights Heritage Walk Arkansas Country Doctor Museum Arkansas Craft Guild and Gallery Arkansas Entertainers Hall of Fame Arkansas Governor's Mansion Arkansas Historic Wine Museum Arkansas History Commission and State Archives Arkansas Muncipal Auditorium Arkansas Museum of Fine Arts Arkansas Nuseum of Fine Arts Arkansas Nuseum of Natural Resources Arkansas Post Museum State Park Arkansas Regional Innovation Hub Arkansas Regional Innovation Hub Arkansas River Trail Arkansas River Valley Arts Center Arkansas River Valley Nature Center Arkansas Shakespeare Theatre Arkansas State Capitol	130 .164 .174 .126 .129 130 .165 130 .135 .123 .123 .123 .123 .123 .123 .123 .123
Arkansas Civil Rights Heritage Walk Arkansas Contry Doctor Museum Arkansas Craft Guild and Gallery Arkansas Craft Guild and Gallery Arkansas Craft Guild and Gallery Arkansas Contrainers Hall of Fame Arkansas Game and Fish Foundation Shooting Sports Complex Arkansas Governor's Mansion Arkansas Historic Wine Museum Arkansas History Commission and State Archives Arkansas Municipal Auditorium Arkansas Museum of Fine Arts Arkansas Nuseum of Natural Resources Arkansas Post Museum State Park Arkansas Post Museum Arkansas Regional Innovation Hub Arkansas River Arkansas River Trail. Arkansas River Valley Nature Center Arkansas River Valley Nature Center Arkansas State Capitol Arkansas State Capitol	130 .164 .174 .129 130 .165 130 .135 130 .135 .130 .149 .135 .123 .123 .126 .135 .130 .149 .123 .135 .130 .135 .130 .135 .130 .131 .132 .133 .130 .130 .130 .130
Arkansas Civil Rights Heritage Walk Arkansas Contry Doctor Museum Arkansas Craft Guild and Gallery Arkansas Entertainers Hall of Fame Arkansas Entertainers Hall of Fame Arkansas Game and Fish Foundation Shooting Sports Complex Arkansas Governor's Mansion Arkansas Historic Wine Museum Arkansas History Commission and State Archives Arkansas Municipal Auditorium Arkansas Museum of Fine Arts Arkansas Nuseum of Natural Resources Arkansas Post Museum State Park Arkansas Regional Innovation Hub Arkansas River Trail Arkansas River Trail Arkansas River Valley Arts Center Arkansas River Valley Nature Center Arkansas State Capitol Arkansas State Capitol Arkansas State University Museum	130 .164 .174 .129 130 .165 130 .135 150 130 .135 150 130 .149 .123 .123 .126 .123 .166 .135 130 .135 166 .166 .166 .166 .161 .130 .130 .130 .130 .130
Arkansas Civil Rights Heritage Walk Arkansas Contry Doctor Museum Arkansas Craft Guild and Gallery Arkansas Craft Guild and Gallery Arkansas Craft Guild and Gallery Arkansas Contrainers Hall of Fame Arkansas Game and Fish Foundation Shooting Sports Complex Arkansas Governor's Mansion Arkansas Historic Wine Museum Arkansas History Commission and State Archives Arkansas Municipal Auditorium Arkansas Museum of Fine Arts Arkansas Nuseum of Natural Resources Arkansas Post Museum State Park Arkansas Post Museum Arkansas Regional Innovation Hub Arkansas River Arkansas River Trail. Arkansas River Valley Nature Center Arkansas River Valley Nature Center Arkansas State Capitol Arkansas State Capitol	130 .164 .174 .129 130 .165 130 .135 150 130 .135 150 130 .149 .123 .123 .126 .123 .166 .135 130 .135 166 .166 .166 .166 .161 .130 .130 .130 .130 .130
Arkansas Civil Rights Heritage Walk Arkansas Contry Doctor Museum Arkansas Craft Guild and Gallery Arkansas Entertainers Hall of Fame Arkansas Entertainers Hall of Fame Arkansas Game and Fish Foundation Shooting Sports Complex Arkansas Governor's Mansion Arkansas Historic Wine Museum Arkansas History Commission and State Archives Arkansas Municipal Auditorium Arkansas Museum of Fine Arts Arkansas Nuseum of Natural Resources Arkansas Post Museum State Park Arkansas Regional Innovation Hub Arkansas River Trail Arkansas River Trail Arkansas River Valley Arts Center Arkansas River Valley Nature Center Arkansas State Capitol Arkansas State Capitol Arkansas State University Museum	130 .164 .174 .126 .129 130 .165 .130 .135 150 130 .149 .123 166 .126 .123 .166 .126 .130 .135 .166 .126 .130 .135 .166 .160 166 .128 130 .130 .130 .130 .130 .117 130 .117
Arkansas Civil Rights Heritage Walk Arkansas Contry Doctor Museum Arkansas Craft Guild and Gallery Arkansas Entertainers Hall of Fame Arkansas Entertainers Hall of Fame Arkansas Entertainers Hall of Fame Arkansas Game and Fish Foundation Shooting Sports Complex Arkansas Governor's Mansion Arkansas Historic Wine Museum Arkansas History Commission and State Archives Arkansas Municipal Auditorium Arkansas Museum of Fine Arts Arkansas Nuseum of Natural Resources Arkansas Post Museum Arkansas Post National Guard Museum Arkansas Regional Innovation Hub Arkansas Regional Innovation Hub Arkansas River Arkansas River Valley Arts Center Arkansas River Valley Nature Center Arkansas River Visitor Center Arkansas State Capitol Arkansas State Capitol Arkansas State University Museum	130 .164 .174 .126 .129 130 .165 .130 .135 150 130 .149 .123 166 .126 .123 .166 .126 .130 .135 .166 .126 .130 .135 .166 .160 166 .128 130 .130 .130 .130 .130 .117 130 .117
Arkansas Civil Rights Heritage Walk Arkansas Country Doctor Museum Arkansas Craft Guild and Gallery Arkansas Entertainers Hall of Fame Arkansas Entertainers Hall of Fame Arkansas Game and Fish Foundation Shooting Sports Complex. Arkansas Governor's Mansion Arkansas Historic Wine Museum Arkansas History Commission and State Archives. Arkansas Municipal Auditorium Arkansas Museum of Fine Arts Arkansas Nuseum of Fine Arts Arkansas National Guard Museum Arkansas Post Museum State Park Arkansas Regional Innovation Hub Arkansas River Trail. Arkansas River Yalley Arts Center Arkansas Siver Valley Nature Center Arkansas State Capitol Arkansas State Capitol Arkansas State Capitol Arkansas State University Museum Arkansas Tech University Museum	130 .164 .174 .126 .129 130 .165 130 .135 .150 .130 .149 .135 .123 .126 .135 .126 .135 .166 .160 .166 .160 .130 .168
Arkansas Civil Rights Heritage Walk Arkansas Country Doctor Museum Arkansas Craft Guild and Gallery Arkansas Entertainers Hall of Fame Arkansas Entertainers Hall of Fame Arkansas Game and Fish Foundation Shooting Sports Complex Arkansas Governor's Mansion Arkansas Historic Wine Museum Arkansas History Commission and State Archives Arkansas Municipal Auditorium Arkansas Museum of Fine Arts Arkansas Nuseum of Fine Arts Arkansas Post Museum State Park Arkansas Post Museum State Park Arkansas Regional Innovation Hub Arkansas River Arkansas Regional Innovation Hub Arkansas River Valley Nature Center Arkansas River Valley Nature Center Arkansas State Capitol	130 .164 .174 .126 .129 130 .165 130 .135 .150 .130 .149 .135 .123 .126 .135 .136 .130 .135 .166 .160 .166 .160 .130 .130 .130 .130 .130 .130 .130 .130 .130 .130 .130 .130 .153

Arkansas Welcome Centers	
Bentonville	
Blytheville	
Corning	
Little Rock.	
Mammoth Spring.	
Siloam Springs	
Texarkana	. 15U 171
Arlington Resort Hotel & Spa	
Art Group Gallery, The	
Art Ventures	
Artist Point	164
Arts and Science Center for	100
Southeast Arkansas.	
Arts Center of the Grand Prairie	
Arts on Main.	
Arts One Presents.	
Ashdown City Park	
ATV/UTV Trails, Fairfield Bay	
Augusta Historic Presbyterian Church	
Aviation Cadet World.	
B-17 Memorial Park	
Baker, The	
Bark Bar.	
Barks & Rec Dog Park	
Barry Thomas Fine Art & Studio	135
Deuteur Oellie europe en el Otete	
Barton Coliseum and State	
Fairgrounds Complex	. 130
Fairgrounds Complex	. 130 . 130
Fairgrounds Complex	. 130 . 130 154
Fairgrounds Complex Barton Rock and Roll Museum	. 130 . 130 154 . 130
Fairgrounds Complex. Barton Rock and Roll Museum Basin Park Hotel Bass Pro Shop Bass Reeves Statue	. 130 . 130 154 . 130 . 160
Fairgrounds Complex. Barton Rock and Roll Museum Basin Park Hotel Bass Pro Shop Bass Reeves Statue Batesville Community Center	. 130 . 130 154 . 130 . 160 172
Fairgrounds Complex. Barton Rock and Roll Museum Basin Park Hotel Bass Pro Shop Bass Reeves Statue Batesville Community Center Batesville Historic Downtown	. 130 . 130 154 . 130 . 160 172 172
Fairgrounds Complex. Barton Rock and Roll Museum Basin Park Hotel Bass Pro Shop Bass Reeves Statue Batesville Community Center Batesville Historic Downtown Batesville Motor Speedway	. 130 . 130 . 154 . 130 . 160 . 172 . 172 172
Fairgrounds Complex. Barton Rock and Roll Museum Basin Park Hotel Bass Pro Shop Bass Reeves Statue Batesville Community Center Batesville Historic Downtown Batesville Motor Speedway Bathhouse Row.	. 130 . 130 . 154 . 130 . 160 172 172 172 142
Fairgrounds Complex. Barton Rock and Roll Museum Basin Park Hotel Bass Pro Shop Bass Reeves Statue Batesville Community Center Batesville Historic Downtown Batesville Motor Speedway Bathhouse Row. Bathhouse Row Emporium.	. 130 . 130 . 154 . 130 . 160 172 172 172 142 142
Fairgrounds Complex. Barton Rock and Roll Museum Basin Park Hotel Bass Pro Shop Bass Reeves Statue Batesville Community Center Batesville Motor Speedway Bathhouse Row Bathhouse Row Emporium. Battery C Park.	. 130 . 130 . 154 . 130 . 160 . 172 . 172 . 172 . 172 . 142 . 142 . 123
Fairgrounds Complex. Barton Rock and Roll Museum Basin Park Hotel Bass Pro Shop Bass Reeves Statue Batesville Community Center Batesville Historic Downtown Batesville Motor Speedway Bathhouse Row. Battery C Park. Baum Gallery	. 130 . 130 . 154 . 130 . 160 . 172 . 172 . 172 . 142 . 142 . 123 . 128
Fairgrounds Complex. Barton Rock and Roll Museum Basin Park Hotel Bass Pro Shop Bass Reeves Statue. Batesville Community Center Batesville Historic Downtown Batesville Motor Speedway Bathhouse Row Battery C Park. Bauxite Historical Association Museum	. 130 . 130 . 154 . 130 . 160 . 172 . 172 . 172 . 172 . 142 . 142 . 123 . 128 . 128
Fairgrounds Complex. Barton Rock and Roll Museum Basin Park Hotel Bass Pro Shop Bass Reeves Statue Bass Reeves Statue Batesville Community Center Batesville Motor Speedway Bathhouse Row Bathhouse Row Emporium Battery C Park Bauxite Historical Association Museum Bayou Des Arc Wildlife Mgmt. Area	. 130 . 130 . 154 . 130 . 160 . 172 . 172 . 172 . 172 . 172 . 142 . 142 . 123 . 128 . 128 . 128
Fairgrounds Complex. Barton Rock and Roll Museum Basin Park Hotel Bass Pro Shop Bass Reeves Statue Batesville Community Center Batesville Motor Speedway Bathhouse Row Bathhouse Row Emporium. Battery C Park. Bauxite Historical Association Museum Bayou Des Arc Wildlife Mgmt. Area Bayou Meto Urban Canoe Trail	. 130 . 130 154 . 130 172 172 172 172 142 142 123 128 128 128 129
Fairgrounds Complex. Barton Rock and Roll Museum Basin Park Hotel Bass Pro Shop Bass Reeves Statue Batesville Community Center Batesville Historic Downtown Batesville Motor Speedway Bathhouse Row Battery C Park. Bauxite Historical Association Museum Bayou Des Arc Wildlife Mgmt. Area Bayou Meto Urban Canoe Trail Beacon of Peace and Hope	. 130 . 130 154 . 130 172 172 172 172 142 142 123 128 128 128 128 129 135
Fairgrounds Complex. Barton Rock and Roll Museum Basin Park Hotel Bass Pro Shop Bass Reeves Statue Batesville Community Center Batesville Historic Downtown Batesville Motor Speedway Batthhouse Row Battery C Park. Baum Gallery Bayou Des Arc Wildlife Mgmt. Area Bayou Meto Urban Canoe Trail Beacr Creek Cycle Trail	. 130 . 130 . 154 . 130 . 160 . 172 . 172 . 172 . 172 . 172 . 172 . 123 . 128 . 128 . 128 . 128 . 128 . 129 . 135 . 147
Fairgrounds Complex. Barton Rock and Roll Museum Basin Park Hotel Bass Pro Shop Bass Reeves Statue. Batesville Community Center Batesville Historic Downtown Batesville Motor Speedway Bathhouse Row Battery C Park. Baum Gallery Bayou Des Arc Wildlife Mgmt. Area Bayou Meto Urban Canoe Trail Beacn of Peace and Hope Beatles Park	. 130 . 130 . 154 . 130 . 160 . 172 . 172 . 172 . 172 . 172 . 123 . 128 . 128 . 128 . 128 . 128 . 129 . 135 . 147 . 122
Fairgrounds Complex. Barton Rock and Roll Museum Basin Park Hotel Bass Pro Shop Bass Reeves Statue Batesville Community Center Batesville Motor Speedway Bathhouse Row Batthrouse Row Emporium Battery C Park. Baum Gallery Bayou Des Arc Wildlife Mgmt. Area Bayou Meto Urban Canoe Trail Beacr Greek Cycle Trail Beatles Park.	. 130 . 130 154 . 154 . 160 172 172 172 172 142 123 128 128 128 128 128 129 135 147 122 128
Fairgrounds Complex. Barton Rock and Roll Museum Basin Park Hotel Bass Pro Shop Bass Reeves Statue Bass Reeves Statue Batesville Community Center Batesville Motor Speedway Bathhouse Row Bathhouse Row Emporium Battery C Park Bauxite Historical Association Museum Bayou Des Arc Wildlife Mgmt. Area Bayou Meto Urban Canoe Trail Beacon of Peace and Hope Beat Creek Cycle Trail Beatles Park Beatrefork Lake Park. Bell Park.	. 130 . 130 154 . 154 . 160 172 172 172 172 142 123 128 128 128 128 128 129 135 147 122 128
Fairgrounds Complex. Barton Rock and Roll Museum Basin Park Hotel Bass Pro Shop Bass Pro Shop Bass Reeves Statue Batesville Community Center Batesville Motor Speedway Bathhouse Row Bathhouse Row Emporium Battery C Park. Bauxite Historical Association Museum Bayou Des Arc Wildlife Mgmt. Area Bayou Meto Urban Canoe Trail Beaccreek Cycle Trail Beater Park Beater Park Beater Park Beater Park Beater Park	. 130 . 130 . 154 . 130 . 172 . 172 . 172 . 172 . 142 . 123 . 128 . 128 . 128 . 128 . 128 . 128 . 129 . 135 . 147 . 122 . 128 . 160
Fairgrounds Complex. Barton Rock and Roll Museum Basin Park Hotel Bass Pro Shop Bass Reeves Statue Batesville Community Center Batesville Historic Downtown Batesville Motor Speedway Batthouse Row Battery C Park. Bauxite Historical Association Museum Bayou Des Arc Wildlife Mgmt. Area Bayou Meto Urban Canoe Trail Beact Creek Cycle Trail Beater SPark Beatles Park Bell Slough Wildlife Management Area and Nature Trail	. 130 . 130 . 154 . 130 . 154 . 130 . 172 . 172 . 172 . 172 . 172 . 172 . 172 . 172 . 128 . 128 . 128 . 129 . 135 . 127 . 128 . 128 . 129 . 135 . 122 . 128 . 129 . 135 . 128 . 129 . 135 . 128 . 129 . 128 . 129 . 128 . 129 . 128 . 129 . 128 . 129 . 128 . 129 . 128 . 139 . 130 . 135 . 1355 . 1355 . 1355 . 13555. 135
Fairgrounds Complex. Barton Rock and Roll Museum Basin Park Hotel Bass Pro Shop Bass Reeves Statue Batesville Community Center Batesville Motor Speedway Bathhouse Row Battery C Park. Bauxite Historical Association Museum Bayou Des Arc Wildlife Mgmt. Area Bayou Meto Urban Canoe Trail Beater SPark. Beater Creek Cycle Trail Beater SPark. Beater Park. Beathe Park. Beal Vista Historical Association Museum	. 130 . 130 . 154 . 130 . 154 . 172 . 172 . 172 . 172 . 172 . 172 . 172 . 172 . 128 . 126 . 126
Fairgrounds Complex. Barton Rock and Roll Museum Basin Park Hotel Bass Pro Shop Bass Reeves Statue Batesville Community Center Batesville Historic Downtown Batesville Motor Speedway Batthouse Row Battery C Park. Baum Gallery Bayou Des Arc Wildlife Mgmt. Area Bayou Meto Urban Canoe Trail Beacon of Peace and Hope Beatles Park Beaverfork Lake Park. Bell Slough Wildlife Management Area and Nature Trail Bell Vista Historical Museum	. 130 . 130 . 154 . 154 . 160 . 172 . 172 . 142 . 123 . 128 . 128 . 128 . 128 . 128 . 128 . 129 . 135 . 147 . 122 . 142 . 142 . 123 . 142 . 128 . 129 . 135 . 128 . 129 . 135 . 129 . 134 . 129 . 135 . 129 . 130 . 154 . 142 . 128 . 129 . 135 . 128 . 128 . 129 . 130 . 128 . 128 . 128 . 128 . 128 . 128 . 130 . 128 . 128 . 128 . 128 . 135 . 128 . 128 . 135 . 128 . 128 . 129 . 135 . 127 . 142 . 128 . 128 . 135 . 135 . 128 . 135 . 128 . 135 . 128 . 135 . 142 . 128 . 128 . 128 . 128 . 128 . 128 . 128 . 128 . 128 . 129 . 135 . 142 . 128 . 142 . 128 . 128 . 128 . 142 . 128 . 128 . 128 . 147 . 152 . 154 . 155 . 156 . 156
Fairgrounds Complex. Barton Rock and Roll Museum Basin Park Hotel Bass Pro Shop Bass Reeves Statue. Batesville Community Center Batesville Historic Downtown Batesville Motor Speedway Batthhouse Row Battery C Park. Bauxite Historical Association Museum Bayou Des Arc Wildlife Mgmt. Area Bayou Meto Urban Canoe Trail Beacr Of Peace and Hope Beater Spark Beaver fork Lake Park. Bell Park Bell Slough Wildlife Management Area and Nature Trail Belle Grove Historical Museum	. 130 . 130 . 154 . 130 . 154 . 160 . 172 . 142 . 123 . 128 . 135 . 147 . 122 . 135 . 147 . 122 . 135 . 147 . 128 . 135 . 147 . 128 . 135 . 154 . 160 . 172 . 128 . 128 . 128 . 128 . 135 . 154 . 128 . 128 . 135 . 142 . 128 . 135 . 142 . 128 . 135 . 147 . 128 . 135 . 147 . 128 . 135 . 147 . 128 . 142 . 128 . 135 . 147 . 128 . 142 . 128 . 135 . 147 . 128 . 142 . 128 . 145 . 155 . 147 . 155 . 147 . 155 . 1555 . 1555 . 1555 . 15555555555
Fairgrounds Complex. Barton Rock and Roll Museum Basin Park Hotel Bass Pro Shop Bass Pro Shop Bass Reeves Statue Batesville Community Center Batesville Motor Speedway Bathhouse Row Batthouse Row Battery C Park. Bauxite Historical Association Museum Bayou Des Arc Wildlife Mgmt. Area Bayou Des Arc Wildlife Mgmt. Area Bayou Meto Urban Canoe Trail Beacon of Peace and Hope Beat Creek Cycle Trail Beates Park Beatles Park Bell Park Bell Slough Wildlife Management Area and Nature Trail Bell Vista Historical Museum Belle Grove Historic District Belle Grove Historic District Belle of Hot Springs	. 130 . 130 . 154 . 130 . 172 . 172 . 172 . 142 . 128 . 129 . 134 . 122 . 134 . 160 . 172 . 128 . 128 . 128 . 128 . 128 . 129 . 130 . 142 . 128 . 135 . 147 . 122 . 134 . 152 . 154
Fairgrounds Complex. Barton Rock and Roll Museum Basin Park Hotel Bass Pro Shop Bass Pro Shop Bass Reeves Statue Batesville Community Center Batesville Motor Speedway Bathhouse Row Batthhouse Row Emporium Battery C Park Bayou Des Arc Wildlife Mgmt. Area Bayou Des Arc Wildlife Mgmt. Area Bayou Meto Urban Canoe Trail Beacon of Peace and Hope Beart Creek Cycle Trail Bearterfork Lake Park. Bell Slough Wildlife Management Area and Nature Trail. Belle Grove Historical Museum Belle Grove Historical Belle Grove Historical Belle Grove Historical Belle Grove Historic District Belle of Hot Springs. Belle of Hot Springs. Belle of Ozarks/Beaver Lake Cruises	. 130 . 130 154 . 130 172 172 142 123 128 128 128 128 128 128 128 128 129 135 147 154
Fairgrounds Complex. Barton Rock and Roll Museum Basin Park Hotel Bass Pro Shop Bass Reeves Statue Batsville Community Center Batesville Community Center Batesville Motor Speedway Bathhouse Row Batthouse Row Emporium Battery C Park. Bauxite Historical Association Museum Bayou Des Arc Wildlife Mgmt. Area Bayou Des Arc Wildlife Mgmt. Area Bayou Meto Urban Canoe Trail Beacon of Peace and Hope Beat Creek Cycle Trail Beaverfork Lake Park. Bell Slough Wildlife Management Area and Nature Trail Bella Vista Historical Museum Belle Grove Historic District Belle Grove Historic District Belle Grove Historic Datrict Belle of Hot Springs. Belle of Hot Springs Belle of Ozarks/Beaver Lake Cruises Ben Geren Regional Park	. 130 . 130 154 . 130 172 172 142 123 128 128 128 128 128 128 128 128 129 135 147 154
Fairgrounds Complex. Barton Rock and Roll Museum Basin Park Hotel Bass Pro Shop Bass Reeves Statue Batsville Community Center Batesville Community Center Batesville Motor Speedway Bathhouse Row Bathhouse Row Emporium. Battery C Park. Bauxite Historical Association Museum Bayou Des Arc Wildlife Mgmt. Area Bayou Des Arc Wildlife Mgmt. Area Bayou Des Arc Wildlife Mgmt. Area Bayou Meto Urban Canoe Trail Beates Park Beates Park Beates Park Bell Slough Wildlife Management Area and Nature Trail Bell Qusta Historical Museum Belle Grove Historic District Belle Museum and Chapel Belle Museum and Chapel Belle of Hot Springs. Belle of Ozarks/Beaver Lake Cruises Ben Geren Regional Park.	. 130 . 130 . 154 . 130 . 172 . 172 . 172 . 142 . 123 . 128 . 128 . 128 . 128 . 128 . 128 . 128 . 129 . 135 . 142 . 128 . 160 . 153 . 142 . 154 . 160
Fairgrounds Complex. Barton Rock and Roll Museum Basin Park Hotel Bass Pro Shop Bass Reeves Statue Batesville Community Center Batesville Motor Speedway Bathhouse Row Bathhouse Row Emporium. Battery C Park. Bauxite Historical Association Museum Bayou Des Arc Wildlife Mgmt. Area Bayou Des Arc Wildlife Mgmt. Area Baetes Park Beateles Park. Bell Slough Wildlife Management Area and Nature Trail Bell Slough Wildlife Management Area and Nature Trail Belle Grove Historical Museum Belle Grove Historical Park Belle Grove Historical Park Belle Museum and Chapel Belle of Hot Springs. Belle of Ozarks/Beaver Lake Cruises Ben Geren Regional Park Ben Geren Regional Park	. 130 . 130 . 154 . 160 . 172 . 172 . 142 . 123 . 128 . 128 . 128 . 128 . 128 . 128 . 128 . 129 . 135 . 129 . 135 . 147 . 122 . 142 . 152 . 160 . 154 . 160 . 160
Fairgrounds Complex. Barton Rock and Roll Museum Basin Park Hotel Bass Pro Shop Bass Reeves Statue Batesville Community Center Batesville Historic Downtown Batesville Motor Speedway Batthhouse Row Batthhouse Row Emporium. Battery C Park. Baum Gallery Bauxite Historical Association Museum Bayou Des Arc Wildlife Mgmt. Area Bayou Meto Urban Canoe Trail Beacon of Peace and Hope Beat Creek Cycle Trail Beateles Park. Bell Slough Wildlife Management Area and Nature Trail Belle Grove Historical Museum Belle of Hot Springs. Belle of Hot Springs. Belle of Ozarks/Beaver Lake Cruises Ben Geren Regional Park Ben Geren Regional Park Mountain Bike Trail System Bentonville Brewing Co.	. 130 . 130 . 154 . 160 . 172 . 172 . 142 . 123 . 128 . 135 . 147 . 152 . 154 . 160 . 152
Fairgrounds Complex. Barton Rock and Roll Museum Basin Park Hotel Bass Pro Shop Bass Reeves Statue Bass Reeves Statue Batesville Community Center Batesville Motor Speedway Batthouse Row Battery C Park. Baux Gallery Bauxite Historical Association Museum Bayou Des Arc Wildlife Mgmt. Area Bayou Meto Urban Canoe Trail Beacon of Peace and Hope Bear Creek Cycle Trail Beates Park. Bell Slough Wildlife Management Area and Nature Trail Bell Slough Wildlife Management Area and Nature Trail Belle Grove Historic District Belle Grove Historic District Belle of Hot Springs. Belle of Ozarks/Beaver Lake Cruises Ben Geren Regional Park Ben Geren Regional Park Ben Geren Regi	. 130 . 130 . 154 . 130 . 154 . 160 . 172 . 142 . 128 . 129 . 135 . 147 . 152 . 160 154 154 154
Fairgrounds Complex. Barton Rock and Roll Museum Basin Park Hotel Bass Pro Shop Bass Reeves Statue Batesville Community Center Batesville Historic Downtown Batesville Motor Speedway Batthhouse Row Batthhouse Row Emporium. Battery C Park. Baum Gallery Bauxite Historical Association Museum Bayou Des Arc Wildlife Mgmt. Area Bayou Meto Urban Canoe Trail Beacon of Peace and Hope Beat Creek Cycle Trail Beateles Park. Bell Slough Wildlife Management Area and Nature Trail Belle Grove Historical Museum Belle of Hot Springs. Belle of Hot Springs. Belle of Ozarks/Beaver Lake Cruises Ben Geren Regional Park Ben Geren Regional Park Mountain Bike Trail System Bentonville Brewing Co.	130 130 .154 130 .154 130 .172 .172 .172 .172 .128 .128 .128 .128 .128 .128 .128 .12



INDEX

Big Axe Battleground	142
Big Creek Natural Area	173
Big Dam Bridge	0,135
Big Lake National Wildlife Refuge	118
Big River Crossing	
Big Rock Fun Park	. 130
Bill and Alice Nix Petting Zoo	117
Billy's House of Guitars.	140
Black Apple Crossing	
Blanchard Springs Caverns	
Blue Bridge Center for the Delta Arts.	
Blue Mountain Lake	
Blue Mountain Wildlife Demonstration Area.	
Blue Spring Heritage Center.	
Blytheville Air Force Base Exhibition	
Bobby Ferguson Park	150
	. 150
Bobby L. Roberts Library of Arkansas History and Art	100
Bona Dea Trails and Sanctuary	
Boone County Heritage Museum	
Boston Mountain Brewing	158
Botanical Garden of the Ozarks	
Bradbury Art Museum	
Bradley County Historical Museum	
Bradley County Veterans Museum	
Bradley House Museum	
Bridal Veil Falls	173
Brightwater: A Center for the Study of Food .	
Buckstaff Bathhouse	
Buffalo National River	
Buffalo River Canopy Tour	
Buffalo River Float Service	
Buffalo River Outfitters	176
Bull Shoals Caverns	172
Bull Shoals-White River State Park	174
Burns Park	135
Burns Park Disc Golf Course,	
Golf Course, Tennis Center	135
Cabot Art Walk	128
Cabot BMX Track	128
Cabot Community Pond and Walking Track .	128
Cabot Sportsplex and Aquatic Park	128
Cache River Wildlife Management Area	117
Caddo Indian Memorial and River Walk	
Caddo River	. 140
Caddo Valley City Park	
Cadron Settlement Park	
Calico Rock Historic District	
Calico Rock Museum and Visitor Center	
Camden Riverfront	
Camden Visitors Center and Museum	
Camp Nelson Confederate Cemetery	
Camp Ouachita Girl Scout Camp	20
Historic District	136
Cane Creek State Park.	127

INDEX

Capital Hotel.	130
Captain Jack's Lake Cruises	.142
Capture of Confederate General	
Jeff Thompson Site Marker	
Carnegie Public Library	
Carnes Park & Splash Pad	
Carroll County Heritage Center.	
Cecil Traylor Wilson Garden	
Cedar Glades Park	
Center on the Square	. 120
Performing Arts/Dinner Theatre	136
Centerville Dragway	
Centerville Super Speedway	
Central Arkansas Fishing Guide Services	
Central Bowling Lanes	
Central Delta Depot Museum	
and Visitors Center	.123
Century Wall	
Chaffee Barbershop Museum	
Chaffee Crossing	
Chaffee Crossing Historic District	
Chalk Bluff Natural Area and Battlefield Park	
Charlotte Street Historic District	
Charlotte's Eats and Sweets Chateau Aux Arc Vineyards and Winery	
Cherokee Village	
Cherry Street Historic District	
Cherry Street Pavilion	
Chocoville Cabin.	
Choctaw Island Wildlife Management Area	
Civil Axe Throwing.	
Civil War Monument	
Civil War River Walk Memorial Trail	.120
Clark County Arts and Humanities Council/	
Arkadelphia Arts Center	.138
Clark County Forme are Market	
Clark County Farmers Market	
Clark County Historical Museum	.138
Clark County Historical Museum	.138 160
Clark County Historical Museum	.138 160 .173
Clark County Historical Museum	.138 160 .173 .164
Clark County Historical Museum	.138 160 .173 .164 .152
Clark County Historical Museum	.138 160 .173 .164 .152 130
Clark County Historical Museum Clayton House Cleburne County Historical Society Cliff House Inn and Restaurant Climb Bentonville Clinton Presidential Center and Park Clinton Presidential Park Bridge	.138 160 .173 .164 .152 130 ,135
Clark County Historical Museum Clayton House Cleburne County Historical Society Cliff House Inn and Restaurant Climb Bentonville Clinton Presidential Center and Park Clinton Presidential Park Bridge 130 Clinton Tour	.138 160 .173 .164 .152 130 ,135 .142
Clark County Historical Museum Clayton House Cleburne County Historical Society Cliff House Inn and Restaurant Climb Bentonville Clinton Presidential Center and Park Clinton Presidential Park Bridge	.138 160 .173 .164 .152 130 ,135 .142 .162
Clark County Historical Museum Clayton House Cleburne County Historical Society Cliff House Inn and Restaurant Climb Bentonville Clinton Presidential Center and Park Clinton Presidential Park Bridge Coal Miner's Memorial	.138 160 .173 .164 .152 130 ,155 .142 .162 .173
Clark County Historical Museum	.138 160 .173 .164 .152 130 0,135 .142 .162 .173 .118
Clark County Historical Museum	.138 160 .173 .164 .152 130 ,135 .142 .162 .173 .118 .147 .158
Clark County Historical Museum	.138 160 .173 .164 .152 130 ,135 .142 .162 .173 .118 .147 .158 .152
Clark County Historical Museum	.138 160 .173 .164 .152 130 ,135 .142 .135 .142 .162 .173 .118 .147 .158 .152 .138
Clark County Historical Museum	.138 160 .173 .164 .152 130 0,135 .142 .162 .173 .118 .147 .158 .152 .138 .128
Clark County Historical Museum	.138 160 .173 .164 .152 130 ,135 .142 .162 .173 .147 .158 .147 .158 .152 .138 .128 .128
Clark County Historical Museum	.138 160 .173 .164 .152 130 ,135 .142 .162 .173 .118 .147 .158 .152 .138 .128 .128 .128
Clark County Historical Museum	.138 160 .173 .164 .152 130 ,135 .142 .162 .173 .118 .147 .158 .152 .138 .128 .128 .128
Clark County Historical Museum	.138 160 .173 .164 .152 130 .135 .142 .162 .135 .142 .162 .173 .18 .147 .158 .128 .128 .170
Clark County Historical Museum	.138 160 .173 .164 .152 130 .135 .142 .162 .135 .142 .162 .173 .18 .147 .158 .128 .128 .170 .154
Clark County Historical Museum	.138 160 .173 .164 .152 130 ,135 .142 .162 .173 .18 .147 .158 .128 .128 .128 .128 .120 .154 .153
Clark County Historical Museum	.138 160 .173 .164 .152 130 ,135 .142 .162 .173 .118 .147 .158 .128 .128 .128 .128 .128 .120 .154 .153 .147
Clark County Historical Museum	.138 160 .173 .164 .152 130 .142 .162 .133 .142 .162 .173 .118 .147 .158 .128 .128 .128 .128 .128 .153 .154 .153 .147 .151
Clark County Historical Museum	.138 160 .173 .164 .152 130 .135 .142 .162 .173 .18 .128 .128 .128 .128 .128 .128 .128
Clark County Historical Museum	.138 160 .173 .164 .152 130 .135 .142 .162 .173 .18 .128 .128 .128 .128 .128 .128 .128
Clark County Historical Museum	.138 160 .173 .164 .152 130 .135 .142 .162 .135 .142 .135 .142 .158 .128 .128 .128 .128 .128 .128 .128 .12
Clark County Historical Museum	.138 160 .173 .164 .152 130 .135 .142 .162 .135 .142 .135 .142 .153 .128 .128 .128 .128 .128 .128 .128 .128
Clark County Historical Museum	.138 160 .173 .164 .152 130 .152 .142 .162 .133 .142 .153 .147 .158 .128 .128 .128 .128 .128 .128 .152 .153 .147 .151 .151 .151 .151 .151 .152 .128 .128 .128 .128 .128 .128 .128 .12
Clark County Historical Museum	.138 160 .173 .164 .152 130 .135 .142 .162 .173 .142 .162 .173 .142 .153 .142 .153 .147 .154 .154 .154 .154 .154 .154 .154 .154
Clark County Historical Museum	.138 160 .173 .164 .152 130 .135 .142 .162 .173 .142 .162 .173 .142 .153 .128 .128 .128 .128 .128 .128 .170 .154 .154 .170 .127 .165 .165 .165 .130

Crater of Diamonds State Park	
Crawford County Courthouse	. 171
Creekmore Express	
Crenshaw Springs Water Park	
Crescent Hotel Ghost Tour	.154
Crisis Brewing Co	.158
Crittenden County Museum	. 117
Crooked Creek	
Cross County Museum and Archives	
Crossett Centennial Park	.123
Crossett City Park/Lucas Pond	.123
Crowley's Ridge Nature Center	
Crowley's Ridge State Park	.122
Crown Lake	. 174
Crystal Bridges Museum of American Art	.152
Crystal Mines/Gem, Mineral, Rock Shops	.148
Crystal Ridge Distillery	.144
Curran Hall Visitor Information Center	
Cut-Off Creek Wildlife Mgmt. Area	.126
Daisy Airgun Museum	166
Daisy Bates House.	130
Daisy State Park	.147
Dale Bumpers White River	
National Wildlife Refuge Visitors Center	. 127
Dallas County Museum	
Darby House Tour Home	
Darby Legacy Monument	
Dardanelle Rock	
Dave and Buster's	
Davidsonville Historic State Park.	
Deer Mountain Events	
Defy Extreme Air Sports.	
Defy Rogers Highrise Extreme Air Sports	166
DeGray Lake.	
DeGray Lake Resort State Park	
Delta Cultural Center	
Delta Dirt Distillery.	
Delta Gateway Museum	
Delta Heritage Tours	124
Delta Heritage Trail State Park	123
Delta Heritage Trail State Park Trailhead	
Delta Rivers Nature Center	
Delta Symphony Orchestra.	
Depot Museum	
Desha County Courthouse	
Desha County Museum	
DeSoto Bluff Trail Park.	120
Devil's Backbone Civil War Battlefield	162
Devil's Den State Park	
Diamond Bear Brewing Company	125
Diamond Lakes Regional Visitors Center	
Diamondhead Golf Club Dickey-Stephens Park	
Dionysus Wine and Brew	
Discovery Place	
Downtown Arkadelphia	
Downtown Ashdown	
Downtown Conway Farmers	.130
	100
and Crafts Market	
Downtown Fayetteville	
Downtown Fordyce Historic District.	
Downtown Fort Smith	
Downtown Jonesboro	
Downtown River Park	
Downtown Riverside RV Park	
Downtown Searcy Murals.	130
Dr. A. G. Anderson House	
Dreamland Ballroom	
Drew County Historical Museum Drewry Farm and Orchards	
DIEWEV FALLE AND CICUATOS	.104

Dryden Pottery	144
EACC Fine Arts Center	117
Eclectic Estates.	173
Eddie Mae Herron Center.	
Edgewater Resort & Lodge	
Edwardian Inn, The	124
El Dorado Entertainment District	
El Dorado Municipal Auditorium	. 139
El Dorado-Union County	
Recreation Complex	. 139
Elaine Massacre Monument	
Elliott Meek Nunnally Home, The	
Emerald Park	
Empress of Little Rock	
Escape Rooms, Hot Springs	
Esse Purse Museum and Store	132
Eureka Springs and North Arkansas Railway	154
Eureka Springs Downtown Historic District.	
Eureka Springs Gallery Association.	
Eureka Springs Historical Museum	. 156
Eureka Springs Trolley System and	
Visitor Welcome Center	. 156
Evans Museum	164
Explore Pine Bluff	
•	
Fairfield Bay Marina.	
Fairfield Bay Recreation Center	
Fallen Officers Memorial	122
Fast Lane Entertainment	. 166
Faulkner County Museum.	128
Faulkner Lake Orchard.	
Fayetteville Ale Trail	
Felsenthal National Wildlife Refuge	
Filling Sation, The	135
Firehouse Hostel and Museum	132
First Baptist Church of Eudora.	
First National Bank Arena	
Flag Plaza at Memorial Park	
Flad Plaza at Memorial Park	11/
Flatside Pinnacle Wilderness Area	. 136
	. 136
Flatside Pinnacle Wilderness Area	. 136
Flatside Pinnacle Wilderness Area Flyway Brewing Company Fordyce Bathhouse Museum &	. 136 135
Flatside Pinnacle Wilderness Area Flyway Brewing Company Fordyce Bathhouse Museum & Hot Springs National Park Visitor Center	. 136 135 144
Flatside Pinnacle Wilderness Area Flyway Brewing Company Fordyce Bathhouse Museum & Hot Springs National Park Visitor Center Fort Curtis	. 136 135 144 124
Flatside Pinnacle Wilderness Area Flyway Brewing Company Fordyce Bathhouse Museum & Hot Springs National Park Visitor Center Fort Curtis	. 136 135 144 124 . 160
Flatside Pinnacle Wilderness Area Flyway Brewing Company Fordyce Bathhouse Museum & Hot Springs National Park Visitor Center Fort Curtis	. 136 135 144 124 160 162
Flatside Pinnacle Wilderness Area Flyway Brewing Company Fordyce Bathhouse Museum & Hot Springs National Park Visitor Center Fort Curtis	. 136 135 144 124 . 160 162 162
Flatside Pinnacle Wilderness Area Flyway Brewing Company Fordyce Bathhouse Museum & Hot Springs National Park Visitor Center Fort Curtis	. 136 135 144 124 . 160 162 162
Flatside Pinnacle Wilderness Area. Flyway Brewing Company Fordyce Bathhouse Museum & Hot Springs National Park Visitor Center Fort Curtis Fort Smith City Parks Fort Smith Little Theatre. Fort Smith Museum of History. Fort Smith National Historic Site	. 136 135 144 124 160 162 162 162
Flatside Pinnacle Wilderness Area Flyway Brewing Company Fordyce Bathhouse Museum & Hot Springs National Park Visitor Center Fort Curtis Fort Smith City Parks	. 136 135 144 124 160 162 162 162 162
Flatside Pinnacle Wilderness Area. Flyway Brewing Company Fordyce Bathhouse Museum & Hot Springs National Park Visitor Center Fort Curtis Fort Smith City Parks Fort Smith Little Theatre. Fort Smith Museum of History. Fort Smith National Historic Site Fort Smith Regional Art Museum. Fort Smith River Park.	. 136 135 144 124 160 162 162 162 162 162
Flatside Pinnacle Wilderness Area. Flyway Brewing Company Fordyce Bathhouse Museum & Hot Springs National Park Visitor Center Fort Curtis Fort Smith City Parks. Fort Smith Little Theatre. Fort Smith Museum of History. Fort Smith National Historic Site Fort Smith Regional Art Museum. Fort Smith River Park. Fort Smith Symphony	. 136 135 144 124 160 162 162 162 162 162 162 162
Flatside Pinnacle Wilderness Area Flyway Brewing Company Fordyce Bathhouse Museum & Hot Springs National Park Visitor Center Fort Curtis	. 136 135 144 124 160 162 162 162 162 162 162 162 162 162
Flatside Pinnacle Wilderness Area. Flyway Brewing Company Fordyce Bathhouse Museum & Hot Springs National Park Visitor Center Fort Curtis Fort Smith City Parks Fort Smith Little Theatre. Fort Smith Museum of History. Fort Smith National Historic Site Fort Smith Regional Art Museum. Fort Smith River Park. Fort Smith Symphony Fort Smith Trolley Museum. Fort Southerland Park	. 136 135 144 124 160 162 162 162 162 162 162 162 162 162 162 138
Flatside Pinnacle Wilderness Area. Flyway Brewing Company Fordyce Bathhouse Museum & Hot Springs National Park Visitor Center Fort Curtis Fort Smith City Parks. Fort Smith Little Theatre. Fort Smith Museum of History. Fort Smith National Historic Site Fort Smith Regional Art Museum. Fort Smith River Park. Fort Smith Trolley Museum. Fort Smith Trolley Museum. Fort Smith Trolley Museum. Fort Smith Trolley Museum.	. 136 135 144 . 124 . 160 162 162 162 162 162 162 162 162 162 162 138 118
Flatside Pinnacle Wilderness Area. Flyway Brewing Company Fordyce Bathhouse Museum & Hot Springs National Park Visitor Center Fort Curtis Fort Smith City Parks. Fort Smith Little Theatre. Fort Smith Museum of History. Fort Smith National Historic Site Fort Smith Regional Art Museum. Fort Smith River Park. Fort Smith Symphony Fort Smith Trolley Museum. Fort Southerland Park	. 136 135 144 . 124 . 160 162 162 162 162 162 162 162 162 162 162 138 118
Flatside Pinnacle Wilderness Area. Flyway Brewing Company Fordyce Bathhouse Museum & Hot Springs National Park Visitor Center Fort Curtis Fort Smith City Parks. Fort Smith Little Theatre. Fort Smith Museum of History. Fort Smith National Historic Site Fort Smith Regional Art Museum. Fort Smith River Park. Fort Smith Trolley Museum. Fort Smith Trolley Museum. Fort Smith Trolley Museum. Fort Smith Trolley Museum.	. 136 135 144 124 160 162 162 162 162 162 162 162 162 162 162 162 138 118 118
Flatside Pinnacle Wilderness Area. Flyway Brewing Company Fordyce Bathhouse Museum & Hot Springs National Park Visitor Center Fort Curtis Fort Smith City Parks Fort Smith Little Theatre. Fort Smith Museum of History. Fort Smith Nuseum of History. Fort Smith Regional Art Museum. Fort Smith River Park. Fort Smith Trolley Museum. Fort Southerland Park Forum Theater Fossil Cove Brewing Co. Four States Auto Museum	. 136 135 144 124 162 162 162 162 162 162 162 162 162 162 162 162 188 118 158 150
Flatside Pinnacle Wilderness Area. Flyway Brewing Company Fordyce Bathhouse Museum & Hot Springs National Park Visitor Center Fort Curtis Fort Smith City Parks Fort Smith Little Theatre. Fort Smith Museum of History. Fort Smith National Historic Site Fort Smith Regional Art Museum. Fort Smith River Park. Fort Smith Tolley Museum. Fort Southerland Park Forum Theater Fossil Cove Brewing Co. Four States Auto Museum	 . 136 135 144 124 . 160 162 152 158 150 150
Flatside Pinnacle Wilderness Area. Flyway Brewing Company Fordyce Bathhouse Museum & Hot Springs National Park Visitor Center Fort Curtis Fort Smith City Parks Fort Smith Little Theatre. Fort Smith Museum of History. Fort Smith National Historic Site Fort Smith Regional Art Museum. Fort Smith River Park. Fort Smith Symphony Fort Southerland Park Forur Theater Fors Southerland Park Ford Sutherland Park Ford Sutherland Park Forur Theater Four States Auto Museum Four States Entertainment Center Fourche Creek Wetlands	. 136 135 144 124 . 160 162 162 162 162 162 162 162 162 162 162 162 162 162 158 118 158 150 132
Flatside Pinnacle Wilderness Area. Flyway Brewing Company Fordyce Bathhouse Museum & Hot Springs National Park Visitor Center Fort Curtis Fort Smith City Parks Fort Smith Little Theatre. Fort Smith Museum of History. Fort Smith National Historic Site Fort Smith Regional Art Museum. Fort Smith River Park. Fort Smith Symphony Fort Southerland Park Forum Theater Fossil Cove Brewing Co. Four States Auto Museum Four States Entertainment Center Fourche Creek Wetlands Fowler Center.	. 136 . 135 . 144 . 124 . 160 . 162 . 155 . 150 . 155 . 155 . 124 . 126 . 162 . 175 . 175
Flatside Pinnacle Wilderness Area Flyway Brewing Company Fordyce Bathhouse Museum & Fordyce Bathhouse Museum &	. 136 . 135 . 144 . 124 . 162 . 138 . 150 . 150 . 132 . 118 . 124
Flatside Pinnacle Wilderness Area. Flyway Brewing Company Fordyce Bathhouse Museum & Hot Springs National Park Visitor Center Fort Curtis Fort Smith City Parks. Fort Smith Little Theatre. Fort Smith Museum of History. Fort Smith National Historic Site Fort Smith Regional Art Museum. Fort Smith Regional Art Museum. Fort Smith Regional Art Museum. Fort Smith Trolley Museum. Fort Smith Trolley Museum. Fort Smith Cove Brewing Co. Four States Auto Museum Four States Auto Museum Four States Auto Museum Four States Auto Museum Foure Creek Wetlands Fowler Center. Fox Pass Pottery Freedom Park.	. 136 . 135 . 144 . 124 . 160 . 162 . 158 . 158 . 150 . 132
Flatside Pinnacle Wilderness Area Flyway Brewing Company Fordyce Bathhouse Museum & Fordyce Bathhouse Museum &	. 136 . 135 . 144 . 124 . 160 . 162 . 158 . 158 . 150 . 132
Flatside Pinnacle Wilderness Area. Flyway Brewing Company Fordyce Bathhouse Museum & Hot Springs National Park Visitor Center Fort Curtis Fort Smith City Parks. Fort Smith Little Theatre. Fort Smith Museum of History. Fort Smith National Historic Site Fort Smith Regional Art Museum. Fort Smith Regional Art Museum. Fort Smith Regional Art Museum. Fort Smith Trolley Museum. Fort Smith Trolley Museum. Fort Smith Cove Brewing Co. Four States Auto Museum Four States Auto Museum Four States Auto Museum Four States Auto Museum Foure Creek Wetlands Fowler Center. Fox Pass Pottery Freedom Park.	. 136 . 135 . 144 . 124 . 160 . 162 . 158 . 158 . 150 . 132
Flatside Pinnacle Wilderness Area Flyway Brewing Company Fordyce Bathhouse Museum & Fordyce Bathhouse Museum &	. 136 . 135 . 144 . 124 . 160 . 162 . 150 . 124 . 126 . 162 . 175 . 175
Flatside Pinnacle Wilderness Area Flyway Brewing Company Fordyce Bathhouse Museum &	. 136 . 135 . 144 . 124 . 162 . 164 . 175 . 162 . 162 . 162 . 162 . 162 . 162 . 162 . 162 . 175 . 175
Flatside Pinnacle Wilderness Area Flyway Brewing Company Fordyce Bathhouse Museum & Hot Springs National Park Visitor Center Fort Curtis	. 136 . 135 . 144 . 124 . 160 . 162 . 150 . 150 . 151 . 151 . 154 . 154 . 174 . 174.
Flatside Pinnacle Wilderness Area Flyway Brewing Company Fordyce Bathhouse Museum & Fordyce Bathhouse Museum &	. 136 . 135 . 144 . 124 . 160 . 162 . 178 . 178 . 150 . 124 . 125 . 124 . 124 . 125 . 125
Flatside Pinnacle Wilderness Area Flyway Brewing Company Fordyce Bathhouse Museum &	. 136 . 135 . 144 . 124 . 160 . 162 . 178 . 158 . 150 . 124 . 124 . 124 . 124 . 124 . 124 . 124 . 126 . 125 . 126 . 125 . 126 . 125 . 126 . 126 . 126 . 127 . 126 . 126
Flatside Pinnacle Wilderness Area Flyway Brewing Company Fordyce Bathhouse Museum & Hot Springs National Park Visitor Center Fort Curtis	. 136 . 135 . 144 . 124 . 160 . 162 . 150 . 150 . 150 . 150 . 120 . 121 . 124 . 124 . 124 . 124 . 124 . 124 . 162 . 178 . 174 . 174
Flatside Pinnacle Wilderness Area Flyway Brewing Company Fordyce Bathhouse Museum &	. 136 . 135 . 144 . 124 . 160 . 162 . 150 . 150 . 150 . 150 . 120 . 121 . 124 . 124 . 124 . 124 . 124 . 124 . 162 . 178 . 174 . 174
Flatside Pinnacle Wilderness Area Flyway Brewing Company Fordyce Bathhouse Museum & Hot Springs National Park Visitor Center Fort Curtis	. 136 . 135 . 144 . 124 . 160 . 162 . 150 . 150 . 150 . 150 . 120 . 144 . 124 . 124 . 124 . 124 . 125 . 120 . 144 . 124 . 124 . 124 . 124 . 124 . 125 . 120 . 121 . 121 . 121 . 121 . 121 . 121 . 121 . 121 . 121 . 122 . 124 . 124
Flatside Pinnacle Wilderness Area Flyway Brewing Company Fordyce Bathhouse Museum &	. 136 . 135 . 144 . 124 . 160 . 162 . 178 . 150 . 150 . 150 . 124 . 174 . 156 . 124 . 124 . 124 . 124 . 124 . 144 . 135 . 144 . 132 . 144 . 135 . 144 . 132 . 144 . 135 . 144 . 135
Flatside Pinnacle Wilderness Area Flyway Brewing Company Fordyce Bathhouse Museum & Hot Springs National Park Visitor Center Fort Curtis	. 136 . 135 . 144 . 124 . 160 . 162 . 178 . 178 . 178 . 178 . 178 . 174 . 174.
Flatside Pinnacle Wilderness Area Flyway Brewing Company Fordyce Bathhouse Museum & Hot Springs National Park Visitor Center Fort Curtis	. 136 . 135 . 144 . 124 . 160 . 162 . 178 . 158 . 150 . 124 . 124
Flatside Pinnacle Wilderness Area Flyway Brewing Company Fordyce Bathhouse Museum & Fordyce Bathhouse Museum &	. 136 . 135 . 144 . 124 . 160 . 162 . 178 . 178 . 178 . 178 . 178 . 178 . 178 . 178 . 178 . 174 . 124 . 124 . 124 . 124 . 144 . 135 . 144 . 139 . 144 . 139 . 144 . 135 . 144 . 139 . 144 . 139 . 144 . 139 . 144 . 139 . 144 . 124 . 139 . 144 . 124 . 139 . 144 . 135 . 144 . 124 . 135 . 144 . 135 . 144 . 124 . 135 . 144 . 124 . 124 . 135 . 144 . 124 . 125
Flatside Pinnacle Wilderness Area Flyway Brewing Company Fordyce Bathhouse Museum & Fordyce Bathhouse Museum &	. 136 . 135 . 144 . 124 . 160 . 162 . 178 . 178 . 178 . 178 . 178 . 178 . 178 . 178 . 178 . 174 . 124 . 124 . 124 . 124 . 144 . 135 . 144 . 139 . 144 . 139 . 144 . 135 . 144 . 139 . 144 . 139 . 144 . 139 . 144 . 139 . 144 . 124 . 139 . 144 . 124 . 139 . 144 . 135 . 144 . 124 . 135 . 144 . 135 . 144 . 124 . 135 . 144 . 124 . 124 . 135 . 144 . 124 . 125
Flatside Pinnacle Wilderness Area Flyway Brewing Company Fordyce Bathhouse Museum & Fordyce Bathhouse Museum &	. 136 . 135 . 144 . 124 . 160 . 162 . 178 . 174 . 174
Flatside Pinnacle Wilderness Area Flyway Brewing Company Fordyce Bathhouse Museum & Fordyce Bathhouse Museum &	. 136 . 135 . 144 . 124 . 160 . 162 . 178 . 174 . 174

Golf Mountain	
	166
Grand Prairie Center	. 127
Grand Promenade.	.144
Grange at Wilson Gardens, The	122
.	
Grant County Museum/Heritage Village	
Grassy Lake Water Trail	.134
Gravity Brewworks	
Great Passion Play, The	156
Greenwood Veterans' Memorial	.162
Greers Ferry Lake National Fish Hatchery	
Greg Smith Riverfront Trail	.162
Guitar Walk.	.122
Gulf Coast Axe House	
Gulpha Gorge Campground	.144
Hampson Archeological Museum State Park .	122
Harding University Benson Auditorium	
Harding University History House	136
Hardy Main Street District.	173
Harvey C. Couch Historical	
Four Room School House	. 147
Haunted Argenta.	136
Haunted Pocahontas Tour	
Haunted Tours, Hot Springs	.144
Haw Creek Falls Recreation Area	166
Hawk Moth Brewery and Beer Parlor	
Headquarters House Museum and Garden	160
Heifer International	132
Helena Museum of Phillips County	
Helena River Park	.124
Helena-West Helena	
	10.1
Historic Downtown Mural	.124
Hemingway-Pfeiffer Museum	
and Educational Center	120
Henderson State University's Arkansas Hall	
	.130
Heritage House Museum of	
Montgomery County	148
Hormon Davia State Dark	110
Herman Davis State Park	
Hestand Stadium	.126
Highway 89 Raceway	
Off-Road Sports Park.	126
011-nuau opulis Faik	
	100
Hilary Jones Wildlife Museum and	100
Elk Information Center	.164
Elk Information Center	.164 .132
Elk Information Center	.164 .132
Elk Information Center	.164 .132 .132
Elk Information Center	.164 .132 .132 .132
Elk Information Center	.164 .132 .132 .132 .172 .132
Elk Information Center	.164 .132 .132 .132 .172 .132
Elk Information Center	.164 .132 .132 .132 .172 .132 .152
Elk Information Center	.164 .132 .132 .172 .172 .132 .152 .152 .117
Elk Information Center	.164 .132 .132 .172 .132 .132 .152 .117 .165
Elk Information Center	.164 .132 .132 .172 .132 .132 .152 .117 .165
Elk Information Center	.164 .132 .132 .172 .132 .152 .152 .117 .165 .130
Elk Information Center	.164 .132 .132 .172 .132 .152 .152 .117 .165 130 .147
Elk Information Center	.164 .132 .132 .172 .132 .152 .152 .117 .165 130 .147 .118
Elk Information Center	.164 .132 .132 .172 .132 .152 .152 .117 .165 130 .147 .118
Elk Information Center	.164 .132 .132 .172 .132 .152 .152 .117 .165 130 .147 .118 .120
Élk Information Center Hillary Rodham Clinton Children's Library. Hindman Park Urban Canoe Trail. His Place Resort Historic Arkansas Museum. Historic Beaver Bridge Historic Downtown District, Ozark. Historic Downtown Magnolia Square. Historic Downtown Paragould. Historic Downtown Rogers.	.164 .132 .132 .172 .132 .152 .117 .165 .130 .147 .118 .120 .166
Elk Information Center	.164 .132 .132 .172 .132 .152 .117 .165 .130 .147 .118 .120 .166
Élk Information Center Hillary Rodham Clinton Children's Library. Hindman Park Urban Canoe Trail. His Place Resort Historic Arkansas Museum. Historic Beaver Bridge Historic Downtown District, Ozark. Historic Downtown Magnolia Square. Historic Downtown Paragould. Historic Downtown Rogers.	.164 .132 .132 .172 .132 .152 .117 .165 .130 .147 .118 .120 .166
Élk Information Center Hillary Rodham Clinton Children's Library. Hindman Park Urban Canoe Trail. His Place Resort Historic Bas Depot Historic Downtown District, Ozark Historic Downtown Magnolia Square. Historic Downtown Paragould. Historic Downtown Rogers. Historic Downtown Siloam Springs Historic Dyess Colony: Johnny Cash	.164 .132 .132 .172 .132 .152 .117 .165 .130 .147 .118 .120 .166 .168
Elk Information Center	.164 .132 .132 .172 .132 .152 .117 .165 .130 .147 .118 .120 166 168 .117
Elk Information Center Hillary Rodham Clinton Children's Library. Hindman Park Urban Canoe Trail. His Place Resort Historic Arkansas Museum. Historic Bus Depot Historic Downtown District, Ozark. Historic Downtown Magnolia Square. Historic Downtown Pocahontas Historic Downtown Rogers. Historic Downtown Siloam Springs Historic Dyess Colony: Johnny Cash Boyhood Home Historic Helena Civil War Interpretation	.164 .132 .132 .172 .132 .152 .117 .165 .130 .147 .118 .120 166 168 .117 .124
Elk Information Center	.164 .132 .132 .172 .132 .152 .117 .165 .130 .147 .118 .120 166 168 .117 .124
Elk Information Center Hillary Rodham Clinton Children's Library. Hindman Park Urban Canoe Trail. His Place Resort Historic Arkansas Museum. Historic Beaver Bridge. Historic Downtown District, Ozark. Historic Downtown Magnolia Square. Historic Downtown Pocahontas Historic Downtown Rogers. Historic Downtown Siloam Springs Historic Deves Colony: Johnny Cash Boyhood Home Historic Helena Civil War Interpretation	.164 .132 .132 .172 .132 .152 .152 .152 .152 .152 .152 .152 .15
Elk Information Center	.164 .132 .132 .132 .152 .152 .117 .165 .130 .147 .118 .120 166 168 .117 .124 .168 .154
Élk Information Center Hillary Rodham Clinton Children's Library. Hindman Park Urban Canoe Trail. His Place Resort Historic Arkansas Museum. Historic Beaver Bridge. Historic Bowntown District, Ozark. Historic Downtown Magnolia Square. Historic Downtown Paragould. Historic Downtown Rogers. Historic Downtown Rogers. Historic Downtown Rogers. Historic Downtown Siloam Springs Historic Divers Colony: Johnny Cash Boyhood Home. Historic Missouri-Pacific Depot. Historic Mural, Dardanelle. Historic Mural, Dardanelle.	.164 .132 .132 .172 .132 .152 .152 .152 .165 .165 .147 .18 .120 .166 .166 .168 .117 .124 .168 .154 .154 .154 .154
Elk Information Center Hillary Rodham Clinton Children's Library. Hindman Park Urban Canoe Trail. His Place Resort Historic Arkansas Museum. Historic Beaver Bridge. Historic Downtown District, Ozark. Historic Downtown Magnolia Square. Historic Downtown Paragould. Historic Downtown Rogers. Historic Downtown Rogers. Historic Downtown Siloam Springs Historic Helena Civil War Interpretation Historic Mirsouri-Pacific Depot. Historic Magnalelle. Historic Cowntown Rogers. Historic Downtown Rogers. Historic Downtown Siloam Springs Historic Ode Home. Boyhood Home. Historic Mural, Dardanelle. Historic Oark General Store and Cafe Historic Perot Theatre	.164 .132 .132 .172 .152 .152 .152 .157 .165 130 .147 .18 .120 166 168 .117 .124 168 .165 150
Élk Information Center Hillary Rodham Clinton Children's Library. Hindman Park Urban Canoe Trail. His Place Resort Historic Arkansas Museum. Historic Beaver Bridge. Historic Bowntown District, Ozark. Historic Downtown Magnolia Square. Historic Downtown Paragould. Historic Downtown Rogers. Historic Downtown Rogers. Historic Downtown Rogers. Historic Downtown Siloam Springs Historic Divers Colony: Johnny Cash Boyhood Home. Historic Missouri-Pacific Depot. Historic Mural, Dardanelle. Historic Mural, Dardanelle.	.164 .132 .132 .172 .152 .152 .152 .157 .165 130 .147 .18 .120 166 168 .117 .124 168 .165 150
Elk Information Center	.164 .132 .132 .172 .152 .117 .165 130 .147 .165 130 .147 .120 166 168 .124 168 .154 .154 .154 .150 .120
Élk Information Center Hillary Rodham Clinton Children's Library. Hindman Park Urban Canoe Trail. His Place Resort Historic Arkansas Museum. Historic Beaver Bridge. Historic Bus Depot Historic Downtown District, Ozark. Historic Downtown Magnolia Square. Historic Downtown Reo Historic Downtown Rogers. Historic Downtown Rogers. Historic Downtown Siloam Springs Historic Divers Colony: Johnny Cash Boyhood Home. Historic Missouri-Pacific Depot. Historic Oark General Store and Cafe Historic Perot Theatre Historic Randolph County Courthouse.	.164 .132 .132 .172 .152 .152 .117 .165 130 .147 .165 130 .147 .120 166 168 .117 .124 168 .154 .155 .150 .120 136
Elk Information Center Hillary Rodham Clinton Children's Library. Hindman Park Urban Canoe Trail. His Place Resort Historic Arkansas Museum. Historic Bus Depot Historic Downtown District, Ozark. Historic Downtown Magnolia Square. Historic Downtown Reo Historic Downtown Rogers. Historic Downtown Soloam Springs Historic Mural, Dardanelle. Historic Mural, Dardanelle. Historic Roundlop County Courthouse. Historic Roundlop County Courthouse. Historic Roundtop Filling Station Historic Roundtop Filling Station	.164 .132 .132 .172 .152 .152 .117 .165 .130 .147 .118 .120 166 168 .117 .124 168 .154 .154 .154 .150 .120 136 .120 .136 .120 .120 .136 .120 .120 .121 .132 .132 .132 .132 .132 .132 .132
Elk Information Center Hillary Rodham Clinton Children's Library. Hindman Park Urban Canoe Trail. His Place Resort Historic Arkansas Museum. Historic Bus Depot Historic Downtown District, Ozark. Historic Downtown Magnolia Square. Historic Downtown Reo Historic Downtown Rogers. Historic Downtown Soloam Springs Historic Mural, Dardanelle. Historic Mural, Dardanelle. Historic Roundlop County Courthouse. Historic Roundlop County Courthouse. Historic Roundtop Filling Station Historic Roundtop Filling Station	.164 .132 .132 .172 .152 .152 .117 .165 .130 .147 .118 .120 166 168 .117 .124 168 .154 .154 .154 .150 .120 136 .120 .136 .120 .120 .136 .120 .120 .121 .132 .132 .132 .132 .132 .132 .132
Elk Information Center Hillary Rodham Clinton Children's Library. Hindman Park Urban Canoe Trail. His Place Resort Historic Arkansas Museum. Historic Bus Depot Historic Downtown District, Ozark. Historic Downtown Magnolia Square. Historic Downtown Pragould. Historic Downtown Rogers. Historic Downtown Siloam Springs. Historic Dyess Colony: Johnny Cash Boyhood Home. Historic Missouri-Pacific Depot. Historic Nural, Dardanelle. Historic Randolph County Courthouse. Historic Roundtop Filling Station.	.164 .132 .132 .172 .152 .152 .117 .165 .130 .147 .118 .120 166 168 .117 .124 168 .154 .154 .154 .154 .150 .120 .136 .120 .120
Élk Information Center Hillary Rodham Clinton Children's Library. Hindman Park Urban Canoe Trail. His Place Resort Historic Arkansas Museum. Historic Beaver Bridge. Historic Bus Depot Historic Downtown District, Ozark. Historic Downtown Keo Historic Downtown Magnolia Square. Historic Downtown Paragould. Historic Downtown Rogers. Historic Downtown Siloam Springs Historic Missouri-Pacific Depot. Historic Missouri-Pacific Depot. Historic Mural, Dardanelle. Historic Randolph County Courthouse. Historic Randolph County Courthouse. Historic St. Joe Depot Museum. Historic St. Joe Depot Museum. Historic Walnut Ridge Walking Tour. Historic Washington State Park.	.164 .132 .132 .172 .152 .177 .165 .130 .147 .165 .120 166 168 .117 .124 168 .154 .165 150 .120 .136 .126 .126 .122 .151
Élk Information Center Hillary Rodham Clinton Children's Library. Hindman Park Urban Canoe Trail. His Place Resort Historic Arkansas Museum. Historic Beaver Bridge. Historic Downtown District, Ozark. Historic Downtown Magnolia Square. Historic Downtown Paragould. Historic Downtown Rogers. Historic Downtown Rogers. Historic Downtown Siloam Springs Historic Downtown Siloam Springs Historic Missouri-Pacific Depot Historic Mural, Dardanelle. Historic Randolph County Courthouse. Historic Randolph County Courthouse. Historic Wahut Ridge Walking Tour. Historic Washington State Park.	.164 .132 .132 .172 .152 .117 .165 .130 .147 .18 .120 166 168 .117 .124 168 .165 150 .120 136 .120 136 .176 .122 .151 .122
Élk Information Center Hillary Rodham Clinton Children's Library. Hindman Park Urban Canoe Trail. His Place Resort Historic Arkansas Museum. Historic Beaver Bridge. Historic Bus Depot Historic Downtown District, Ozark. Historic Downtown Keo Historic Downtown Magnolia Square. Historic Downtown Paragould. Historic Downtown Rogers. Historic Downtown Siloam Springs Historic Missouri-Pacific Depot. Historic Missouri-Pacific Depot. Historic Mural, Dardanelle. Historic Randolph County Courthouse. Historic Randolph County Courthouse. Historic St. Joe Depot Museum. Historic St. Joe Depot Museum. Historic Walnut Ridge Walking Tour. Historic Washington State Park.	.164 .132 .132 .172 .152 .117 .165 .130 .147 .18 .120 166 168 .117 .124 168 .165 150 .120 136 .120 136 .176 .122 .151 .122
Élk Information Center Hillary Rodham Clinton Children's Library. Hindman Park Urban Canoe Trail. His Place Resort Historic Raver Bridge. Historic Bus Depot Historic Downtown District, Ozark Historic Downtown Magnolia Square. Historic Downtown Paragould. Historic Downtown Rogers. Historic Oural, Dardanelle. Historic Mural, Dardanelle. Historic Malolph County Courthouse. Historic Randolph County Courthouse. Historic Roundtop Filling Station. Historic Walnut Ridge Walking Tour. Historic Washington State Park. Historic Wilson	.164 .132 .132 .172 .152 .152 .117 .165 130 .147 .185 166 168 .120 166 168 .154 .165 .120 136 .165 .120 136 .122 .151 .122 .138
Élk Information Center Hillary Rodham Clinton Children's Library. Hindman Park Urban Canoe Trail. His Place Resort Historic Bas Depot Historic Bus Depot Historic Downtown District, Ozark Historic Downtown Magnolia Square. Historic Downtown Paragould. Historic Downtown Rogers. Historic Downtown Rogers. Historic Downtown Rogers. Historic Downtown Siloam Springs Historic Mural, Dardanelle. Historic Oark General Store and Cafe Historic Randolph County Courthouse. Historic Randolph County Courthouse. Historic Walnut Ridge Walking Tour Historic Washington State Park. Historic Washington State Park.	.164 .132 .132 .172 .152 .117 .165 130 .147 .165 166 168 .120 166 168 .124 165 150 .120 136 .120 136 .120 136 .122 .151 .122 .138 166
Élk Information Center Hillary Rodham Clinton Children's Library. Hindman Park Urban Canoe Trail. His Place Resort Historic Reaver Bridge. Historic Bus Depot Historic Downtown District, Ozark. Historic Downtown Magnolia Square. Historic Downtown Magnolia Square. Historic Downtown Reo Historic Downtown Rogers. Historic Downtown Siloam Springs. Historic Downtown Siloam Springs. Historic Divers Colony: Johnny Cash Boyhood Home. Historic Nural, Dardanelle. Historic Randolph County Courthouse. Historic Randolph County Courthouse. Historic Walnut Ridge Walking Tour. Historic Walnut Ridge Walking Tour. Historic Walnut Ridge Walking Tour. Historic Walson Historic Walson Historic Walson Historic Kaloph State Park. Historic Walson Historic Walson Historic Randolph County Courthouse. Historic Roundtop Filling Station Historic Walnut Ridge Walking Tour. Historic Walnut Ridge Walking Tour. Historic Walson Historic Walson Histo	.164 .132 .132 .172 .152 .177 .165 .130 .147 .18 .120 166 168 .117 .124 168 .154 .154 .154 .154 .154 .154 .122 .136 .122 .138 .166 .164
Élk Information Center Hillary Rodham Clinton Children's Library. Hindman Park Urban Canoe Trail. His Place Resort Historic Arkansas Museum. Historic Beaver Bridge. Historic Downtown District, Ozark. Historic Downtown Keo Historic Downtown Magnolia Square. Historic Downtown Rogould. Historic Downtown Paragould. Historic Downtown Rogers. Historic Downtown Siloam Springs Historic Downtown Siloam Springs Historic Missouri-Pacific Depot. Historic Missouri-Pacific Depot. Historic Mural, Dardanelle. Historic Randolph County Courthouse. Historic Randolph County Courthouse. Historic St. Joe Depot Museum. Historic Walnut Ridge Walking Tour. Historic Walsland Cam	.164 .132 .132 .172 .152 .177 .165 .130 .147 .18 .120 166 168 .117 .124 168 .154 .165 .120 .120 .120 .120 .122 .136 .176 .122 .138 .164 .164
Élk Information Center Hillary Rodham Clinton Children's Library. Hindman Park Urban Canoe Trail. His Place Resort Historic Arkansas Museum. Historic Beaver Bridge. Historic Downtown District, Ozark. Historic Downtown Keo Historic Downtown Magnolia Square. Historic Downtown Rogould. Historic Downtown Paragould. Historic Downtown Rogers. Historic Downtown Siloam Springs Historic Downtown Siloam Springs Historic Missouri-Pacific Depot. Historic Missouri-Pacific Depot. Historic Mural, Dardanelle. Historic Randolph County Courthouse. Historic Randolph County Courthouse. Historic St. Joe Depot Museum. Historic Walnut Ridge Walking Tour. Historic Walsland Cam	.164 .132 .132 .172 .152 .177 .165 .130 .147 .18 .120 166 168 .117 .124 168 .154 .165 .120 .120 .120 .120 .122 .136 .176 .122 .138 .164 .164
Élk Information Center Hillary Rodham Clinton Children's Library. Hindman Park Urban Canoe Trail. His Place Resort Historic Arkansas Museum. Historic Beaver Bridge. Historic Downtown District, Ozark. Historic Downtown Magnolia Square. Historic Downtown Paragould. Historic Downtown Paragould. Historic Downtown Paragould. Historic Downtown Rogers. Historic Downtown Rogers. Historic Downtown Siloam Springs Historic Downtown Siloam Springs Historic Downtown Siloam Springs Historic Downtown Paragould. Historic Downtown Siloam Springs Historic Downtown Siloam Springs Historic Downtown Siloam Springs Historic Downtown Pacafic Depot. Historic Maral, Dardanelle. Historic Maral, Dardanelle. Historic Randolph County Courthouse. Historic Randolph County Courthouse. Historic Walnut Ridge Walking Tour. Historic Walnut Ridge Walking Tour. Historic Washington State Park. Historic Walson Historic Walnut Ridge Walking Tour. Historic Walnut Ridge Walking Tour. Histo	.164 .132 .132 .172 .152 .177 .165 .130 .147 .165 .147 .120 .166 .168 .117 .124 .168 .154 .165 .150 .120 .136 .176 .122 .151 .122 .138 .164 .164 .164
Élk Information Center Hillary Rodham Clinton Children's Library. Hindman Park Urban Canoe Trail. His Place Resort Historic Arkansas Museum. Historic Beaver Bridge. Historic Downtown District, Ozark. Historic Downtown Magnolia Square. Historic Downtown Paragould. Historic Downtown Paragould. Historic Downtown Paragould. Historic Downtown Rogers. Historic Downtown Rogers. Historic Downtown Siloam Springs Historic Downtown Pacafic Depot. Historic Maral, Dardanelle. Historic Maral, Dardanelle. Historic Randolph County Courthouse. Historic Randolph County Courthouse. Historic Walnut Ridge Walking Tour. Historic Walnut Ridge Walking Tour. </td <td>.164 .132 .132 .172 .152 .177 .165 .130 .147 .165 .166 .168 .117 .124 .168 .154 .165 .150 .120 .136 .176 .122 .151 .122 .151 .122 .151 .122 .151 .122 .155 .155</td>	.164 .132 .132 .172 .152 .177 .165 .130 .147 .165 .166 .168 .117 .124 .168 .154 .165 .150 .120 .136 .176 .122 .151 .122 .151 .122 .151 .122 .151 .122 .155 .155
Élk Information Center Hillary Rodham Clinton Children's Library. Hindman Park Urban Canoe Trail. His Place Resort Historic Arkansas Museum. Historic Beaver Bridge. Historic Downtown District, Ozark. Historic Downtown Magnolia Square. Historic Downtown Paragould. Historic Downtown Paragould. Historic Downtown Paragould. Historic Downtown Rogers. Historic Downtown Rogers. Historic Downtown Siloam Springs Historic Downtown Siloam Springs Historic Downtown Siloam Springs Historic Downtown Paragould. Historic Downtown Siloam Springs Historic Downtown Siloam Springs Historic Downtown Siloam Springs Historic Downtown Pacafic Depot. Historic Maral, Dardanelle. Historic Maral, Dardanelle. Historic Randolph County Courthouse. Historic Randolph County Courthouse. Historic Walnut Ridge Walking Tour. Historic Walnut Ridge Walking Tour. Historic Washington State Park. Historic Walson Historic Walnut Ridge Walking Tour. Historic Walnut Ridge Walking Tour. Histo	.164 .132 .132 .172 .152 .177 .165 .130 .147 .165 .166 .168 .117 .124 .168 .154 .165 .150 .120 .136 .176 .122 .151 .122 .151 .122 .151 .122 .151 .122 .155 .155

	129
Holland Bottoms Wildlife Management Area Hope Visitors Center and Museum	
Horsehead Lake Recreation Area	
Horseshoe Canyon Ranch	.164
Hot Spring County Museum/	
The Boyle House	
Hot Springs Bike Tours and Rentals	
Hot Springs Convention Center	
Hot Springs Country Club	
Hot Springs Family Fun Park	
Hot Springs Farmers and Artisans Market	
Hot Springs Gallery Walk	
Hot Springs Historic Baseball Trail	
Hot Springs Historic District	.144
Hot Springs KOA Mini Golf	
Hot Springs Mountain Tower	
Hot Springs National Park	
Hot Springs Off-Road Park	
Hot Springs Treehouses.	
Hot Springs Trolley Tours	
Hotel Hale	
Hotel Louis, The	
H.U. Lee International Gate and Garden	
I-30 Speedway	
Illinois Bayou River	.154
Imperial Dinner Theatre, The	
Indian Rock House Cave	. 172
Inn at the Mill	. 170
Intrigue Theater	156
Iron Mountain Depot	
Iron Mountain Lodge and Marina	
Iron Mountain Mountain Bike Trail System	
Irva Clark Park	
Ivory Bill Brewing Co.	
J. Austin White Cultural Center Jack Creek Recreation Area	
Jack R. Rhodes Lake Front Park	
Jackson County Courthouse	
Jackson Memorial Museum	. 110
of Funeral Service	. 118
Jacksonport State Park	
Jacksonville City Parks.	.129
Jacksonville Museum of Military History	.129
Jacksonville Museum of Military History Jacob Wolf House Historic Site	.129
Jacksonville Museum of Military History Jacob Wolf House Historic Site James Black School of Bladesmithing	.129 .176
Jacksonville Museum of Military History Jacob Wolf House Historic Site James Black School of Bladesmithing and Historic Trades	.129 .176 .151
Jacksonville Museum of Military History Jacob Wolf House Historic Site James Black School of Bladesmithing and Historic Trades Jamestown Crag	.129 .176 .151 .172
Jacksonville Museum of Military History Jacob Wolf House Historic Site James Black School of Bladesmithing and Historic Trades Jamestown Crag Janssen Park	.129 .176 .151 .172 .147
Jacksonville Museum of Military History Jacob Wolf House Historic Site James Black School of Bladesmithing and Historic Trades Jamestown Crag Janssen Park Jeff Anderson Memorial Trail	.129 .176 .151 .172 .147 .173
Jacksonville Museum of Military History Jacob Wolf House Historic Site James Black School of Bladesmithing and Historic Trades Jamestown Crag Janssen Park Jeff Anderson Memorial Trail Jefferson County Regional Park	.129 .176 .151 .172 .147 .173 .126
Jacksonville Museum of Military History Jacob Wolf House Historic Site James Black School of Bladesmithing and Historic Trades Jamestown Crag Janssen Park Jeff Anderson Memorial Trail Jefferson County Regional Park JeffFURson Dog Park.	.129 .176 .151 .172 .147 .173 .126 150
Jacksonville Museum of Military History Jacob Wolf House Historic Site James Black School of Bladesmithing and Historic Trades Jamestown Crag Janssen Park Jeff Anderson Memorial Trail Jefferson County Regional Park	.129 .176 .151 .172 .147 .173 .126 150 .149
Jacksonville Museum of Military History Jacob Wolf House Historic Site James Black School of Bladesmithing and Historic Trades Jamestown Crag Janssen Park Jeff Anderson Memorial Trail Jeffrugson County Regional Park JeffFURson Dog Park Jenkins Ferry Battleground State Park	.129 .176 .151 .172 .147 .173 .126 150 .149 .125
Jacksonville Museum of Military History Jacob Wolf House Historic Site James Black School of Bladesmithing and Historic Trades Jamestown Crag Janssen Park Jeff Anderson Memorial Trail Jefferson County Regional Park JefFURson Dog Park Jenkins Ferry Battleground State Park Jerome Relocation Center Historic Marker	.129 .176 .151 .172 .147 .173 .126 150 .149 .125 .173
Jacksonville Museum of Military History Jacob Wolf House Historic Site James Black School of Bladesmithing and Historic Trades Jamestown Crag Janssen Park Jeff Anderson Memorial Trail Jefferson County Regional Park JeffURson Dog Park Jerkins Ferry Battleground State Park Jerome Relocation Center Historic Marker JFK Overlook Park	.129 .176 .151 .172 .147 .173 .126 150 .149 .125 .173 .174
Jacksonville Museum of Military History Jacob Wolf House Historic Site James Black School of Bladesmithing and Historic Trades Jamestown Crag Jeff Anderson Memorial Trail Jeff Ande	.129 .176 .151 .172 .147 .173 .126 150 .149 .125 .173 .174 .134
Jacksonville Museum of Military History Jacob Wolf House Historic Site James Black School of Bladesmithing and Historic Trades Jamestown Crag Janssen Park Jeff Anderson Memorial Trail Jeff Anderson Memorial Trail Jeff Noderson Memorial Trail Jeff URson Dog Park Jeff URson Dog Park Jeff URson Dog Park Jerome Relocation Center Historic Marker JFK Overlook Park Jimmy Driftwood's Barn Joe Hogan State Fish Hatchery John Brown University John H. Johnson Cultural and	.129 .176 .151 .172 .147 .173 .126 150 .149 .125 .173 .174 .134 168
Jacksonville Museum of Military History Jacob Wolf House Historic Site James Black School of Bladesmithing and Historic Trades Jamestown Crag. Janssen Park Jeff Anderson Memorial Trail Jeff FURson Dog Park Jeff URson Dog Park Jeff URson Dog Park Jerome Relocation Center Historic Marker. JFK Overlook Park Jimmy Driftwood's Barn Joe Hogan State Fish Hatchery. John Brown University. John H. Johnson Cultural and Educational Museum	.129 .176 .151 .172 .147 .173 .126 150 .149 .125 .173 .174 .134 168 .123
Jacksonville Museum of Military History Jacob Wolf House Historic Site James Black School of Bladesmithing and Historic Trades Jamestown Crag. Janssen Park Jeff Anderson Memorial Trail Jeff FURson Dog Park Jeff URson Dog Park Jeff URson Dog Park Jerome Relocation Center Historic Marker. JFK Overlook Park Jimmy Driftwood's Barn Joe Hogan State Fish Hatchery. John Brown University. John H. Johnson Cultural and Educational Museum John Paul McConnell Exhibit	.129 .176 .151 .172 .147 .173 .126 150 .149 .125 .173 .174 .134 168 .123 .153
Jacksonville Museum of Military History Jacob Wolf House Historic Site James Black School of Bladesmithing and Historic Trades Jamestown Crag Janssen Park Jeff Anderson Memorial Trail Jefferson County Regional Park JeffPURson Dog Park Jerkins Ferry Battleground State Park Jerome Relocation Center Historic Marker. JFK Overlook Park Jor Hogan State Fish Hatchery. Joe Hogan State Fish Hatchery. John Brown University John Brown University John Paul McConnell Exhibit Johnson County Historic Sites	.129 .176 .151 .172 .147 .173 .126 150 .149 .125 .173 .174 .134 168 .123 .153
Jacksonville Museum of Military History Jacob Wolf House Historic Site James Black School of Bladesmithing and Historic Trades Jamestown Crag. Janssen Park. Jeff Anderson Memorial Trail Jefferson County Regional Park Jeff Anderson Memorial Trail Jefferson County Regional Park Jeff Anderson Memorial Trail Jefferson County Regional Park Jeff Anderson Memorial Trail Jefferson County Regional Park Jefferson County Regional Park Jefferson County Regional Park Jefferson County Regional Park Jerome Relocation Center Historic Marker. Jerome Relocation Center Historic Marker. John Brown University. John Brown University. John H. Johnson Cultural and Educational Museum John Paul McConnell Exhibit Johnson County Historica Society	.129 .176 .151 .172 .147 .173 .126 150 .149 .125 .173 .174 168 .123 .153 .154
Jacksonville Museum of Military History Jacob Wolf House Historic Site James Black School of Bladesmithing and Historic Trades Jamestown Crag Janssen Park Jeff Anderson Memorial Trail Jeff Anderson Nemorial Trail Jeff Anderson Dog Park Jeff URson Dog Park. JeffURson Dog Park. JeffURson Dog Park. Jerome Relocation Center Historic Marker. JFK Overlook Park Jimmy Driftwood's Barn. Joe Hogan State Fish Hatchery. John Brown University. John H. Johnson Cultural and Educational Museum John Paul McConnell Exhibit Johnson County Historic Sites Johnson County Historical Society Heritage Center.	.129 .176 .151 .172 .147 .173 .126 150 .149 .125 .173 .174 .134 168 .123 .154
Jacksonville Museum of Military History Jacob Wolf House Historic Site James Black School of Bladesmithing and Historic Trades Jamestown Crag Jenssen Park Jeff Anderson Memorial Trail Jefferson County Regional Park Jefferson County Regional Park Jefferson County Regional Park Jefferson Dog Park. Jefferson Dog Park Jerome Relocation Center Historic Marker. Jerome Relocation Center Historic Marker. JFK Overlook Park Jimmy Driftwood's Barn. Joe Hogan State Fish Hatchery. John Brown University. John Brown University. John H. Johnson Cultural and Educational Museum John Paul McConnell Exhibit Johnson County Historic Sites Johnson County Historical Society Heritage Center. Joint Theater and Coffeehouse, The	.129 .176 .151 .172 .147 .173 .126 150 .149 .125 .173 .174 .134 168 .123 .154 .154 136
Jacksonville Museum of Military History Jacob Wolf House Historic Site James Black School of Bladesmithing and Historic Trades Jamestown Crag Janssen Park Jeff Anderson Memorial Trail Jeff Roon Dog Park Jeff URson Dog Park Jeff URson Dog Park Jerome Relocation Center Historic Marker Jer Koverlook Park Jerome Relocation Center Historic Marker JFK Overlook Park Joe Hogan State Fish Hatchery John Brown University John H. Johnson Cultural and Educational Museum John Paul McConnell Exhibit Johnson County Historic Sites Johnson County Historic Sites	.129 .176 .151 .172 .147 .173 .126 150 .149 .125 .173 .174 .134 168 .123 .154 .154 136
Jacksonville Museum of Military History Jacob Wolf House Historic Site James Black School of Bladesmithing and Historic Trades Jamestown Crag Jenssen Park Jeff Anderson Memorial Trail Jefferson County Regional Park Jefferson County Regional Park Jefferson County Regional Park Jefferson Dog Park. Jefferson Dog Park Jerome Relocation Center Historic Marker. Jerome Relocation Center Historic Marker. JFK Overlook Park Jimmy Driftwood's Barn. Joe Hogan State Fish Hatchery. John Brown University. John Brown University. John H. Johnson Cultural and Educational Museum John Paul McConnell Exhibit Johnson County Historic Sites Johnson County Historical Society Heritage Center. Joint Theater and Coffeehouse, The	.129 .176 .151 .172 .147 .173 .126 150 .149 .125 .173 .174 168 .123 .154 .154 .154 .154
Jacksonville Museum of Military History Jacob Wolf House Historic Site James Black School of Bladesmithing and Historic Trades Jamestown Crag Janssen Park Jeff Anderson Memorial Trail Jeff Anderson Memorial Trail Jeff FURson Dog Park Jeff URson Dog Park Jeff Voerlook Park Jerome Relocation Center Historic Marker JFK Overlook Park Joe Hogan State Fish Hatchery John Brown University John Brown University John Paul McConnell Exhibit Johnson County Historic Sites Johnson County Historical Society Heritage Center Joint Theater and Coffeehouse, The Josephine Tussaud Wax and	.129 .176 .151 .172 .147 .173 .126 150 .149 .125 .173 .174 134 168 .123 .153 .154 .154 136 .170 .144
Jacksonville Museum of Military History Jacob Wolf House Historic Site James Black School of Bladesmithing and Historic Trades Jamestown Crag Janssen Park Jeff Anderson Memorial Trail Jeff Vason Dog Park . Jeff URson Dog Park . Jenkins Ferry Battleground State Park Jerome Relocation Center Historic Marker . JEK Overlook Park . Johron Patte Fish Hatchery. John Brown University . John Brown University . John Brown University . John Paul McConnell Exhibit Johnson County Historical Society Heritage Center . Joint Theater and Coffeehouse, The Jones Center, The . Josephine Tussaud Wax and Gambling Museum . Josh Park Memorial Trail	.129 .176 .151 .172 .147 .173 .126 150 .149 .125 .173 .125 .173 .174 .134 168 .123 .154 .154 136 .154 .154 .154 .154 .170 .170 .170 .151 .172 .147 .172 .147 .147 .147 .172 .147 .147 .147 .172 .147 .147 .147 .147 .147 .147 .147 .147
Jacksonville Museum of Military History Jacob Wolf House Historic Site James Black School of Bladesmithing and Historic Trades Jamestown Crag Janssen Park Jeff Anderson Memorial Trail Jeff Noerloo Nog Park Jeff URson Dog Park Jerome Relocation Center Historic Marker JEK Overlook Park Joe Hogan State Fish Hatchery John Brown University John Brown University John Paul McConnell Exhibit Johnson County Historic Sites Johnson County Historical Society Heritage Center Joint Theater and Coffeehouse, The Jones Center, The Jose Park Memorial Trail Josh Park Memorial Trail	.129 .176 .151 .172 .147 .126 150 .149 .125 .173 .126 150 .149 .125 .173 .154 .154 .154 .154 .170 .174 .174 .174 .174 .174 .174 .172 .125 .147 .147 .147 .147 .147 .147 .147 .147
Jacksonville Museum of Military History Jacob Wolf House Historic Site James Black School of Bladesmithing and Historic Trades Jamestown Crag Jeff Anderson Memorial Trail Jeff Anderson Memorial Trail Jeff Anderson Memorial Trail Jeff Roberson County Regional Park Jeff URson Dog Park Jeff URson Dog Park Jeff URson Dog Park Jerome Relocation Center Historic Marker Jerome Relocation Center Historic Marker JEK Overlook Park John Brown University John Brown University John Brown University John Paul McConnell Exhibit Johnson County Historic Sites Johnson County Historic Sites Johnson County Historic Sites Johnson County Historical Society Heritage Center. Jones Center, The Jones Center, The Jones Center, The Josephine Tussaud Wax and Gambling Museum Josh Park Memorial Trail Junction Bridge Keels Creek Winery.	.129 .176 .151 .172 .173 .126 150 .147 .125 .173 .126 150 .149 .125 .173 .154 .154 .154 .154 .154 .154 .154 .154
Jacksonville Museum of Military History Jacob Wolf House Historic Site James Black School of Bladesmithing and Historic Trades Jamestown Crag Janssen Park Jeff Anderson Memorial Trail Jeff Noerloo Nog Park Jeff URson Dog Park Jerome Relocation Center Historic Marker JEK Overlook Park Joe Hogan State Fish Hatchery John Brown University John Brown University John Paul McConnell Exhibit Johnson County Historic Sites Johnson County Historical Society Heritage Center Joint Theater and Coffeehouse, The Jones Center, The Jose Park Memorial Trail Josh Park Memorial Trail	.129 .176 .151 .172 .173 .126 150 .147 .173 .126 150 .149 .125 .173 .154 .154 .154 .154 .154 .154 .154 .154

Kidtopia Park	150
"King Biscuit Time" Radio Show	.125
King Opera House	. 171
Klipsch Museum of Audio History	140
Knoppers Ford Recreation Area	153
Korea and Vietnam Veterans	. 100
and Firefighters Memorials	150
	150
KWEM Radio	.122
KYYA	
Fayetteville	
Elm Springs	.154
La Hacienda Mexican Restaurant	
Benton	128
Hot Springs.	144
Hot Springs.	.144
Little Rock.	
La Petite Roche Plaza	
Lake Atalanta	166
Lake Catherine	.144
Lake Catherine State Park	
Lake Charles State Park	
Lake Chicot State Park	
Lake Columbia	. 147
Lake Conway	.128
Lake Dardanelle State Park	168
Lake Des Arc	
Lake Enterprise.	
Lake Fort Smith State Park	
Lake Frierson State Park	
Lake Greeson	
Lake Hamilton	.144
Lake Hinkle	
Lake Leatherwood Park	
Lake Ludwig.	
Lake Maumelle	
Lake Monticello	.126
Lake Ouachita.	.144
Lake Ouachita State Park	
Lake Ouachita Vista Trail (LOViT)	
Lake Poinsett State Park	
Lake Saracen Splash Pad	
Lake Sylvia Recreation Area	
Lakeport Plantation	.125
Larry S. Bryant Multi-Purpose	
WellnessCenter/Sports Complex	117
Lepanto's "A Painted House"	
	. 1/4
Lily Peter Auditorium	
Lindbergh Marker	.125
Little Italy Arkansas Heritage Society	
and Museum	130
Little Missouri Falls	140
Little Red River	
Little Rock Air Force Base	
Little Rock Audubon Center	
Little Rock Campaign Civil War Marker	.132
Little Rock Central High School	
National Historic Site	.132
Little Rock City Parks	130
Little Rock Climbing Center	
Little Rock Farmers Market.	
Little Rock Tours	
Little Rock Zoo	
Loberg Park	
Loco Ropes at Ozark Folk Center State Park	. 174
Log Cabin Museum	
Logan County Coal Miners	
	166
Logan County Museum	
Logoly State Park	
Lonesome D Horse Camp and RV Park	
Long Pool Recreation Area	
Lonoke County Museum	
	.134
Louisiana Purchase State Park	.123

INDEX

Lower White River Museum State Park	.128
Low Key Arts	.144
Lum and Abner Museum	
and Jot 'Em Down Store	
Lyon College.	
Lyon College Holloway Theatre	
Lyon College Kresge Gallery.	
Lyric Theater.	.164
MacArthur Museum of Arkansas	100
Military History	
Magic Springs Theme and Water Park	
Main Street Dumas	
Majestic Park	
Malvern City Park	
Malvern Country Club	
Malvern/HSC Boys & Girls Club.	
Mammoth Spring State Park.	
Maple Hill Cemetery and Helena	
Confederate Cemetery.	.125
Margaret Clark Adventure Park.	
Marianna/Lee County Museum	
Mark Martin Museum.	
Marked Tree Delta Area Museum	
Marks' Mills Battleground State Park	
Marks' Mills Cemetery	
Marlsgate Plantation	
Martha Mitchell Home	
Massard Prairie Civil War Battlefield Park	
Matilda and Karl Pfeiffer Museum	.120
Maxine's Live	.144
Maxwell Blade Theatre of Magic, The	.144
Maynard Pioneer Museum	. 118
McCain Shopping District	136
McClure Amphitheatre	
McCollum-Chidester House	.138
McMillan Park	
Melba Theater	
Memory Lane Museum	
Mena Art Gallery	
Mena Depot Museum and Visitor Center	
Merci Car	
Mid-America Science Museum	.144
Mike Freeze Wattensaw Wildlife	100
Mildred B. Cooper Memorial Chapel	
Military Road Museum	
Miller County Memorial	
Millwood Landing Resort	
Millwood State Park.	
Miss Laura's Players.	
Miss Laura's Visitor Center	
Mississippi County Courthouse.	
Mississippi County Historical Museum	
Mississippi River State Park	
Modern Mission	
Momentary, The	.152
Monster Mart	140
Montgomery County Front Porch Stage	
Monticello North Main Historic District	
Monument Plaza	150
Moro Bay State Park	
Morrilton Historic District	
Mosaic Madness	
Mosaic Templars Cultural Center	
Mossy Bluff Disc Golf Course	
Mossy Bluff Trail and Buckeye Trail	
Moss Mountain Farm	
Mount Bethel Winery	.152

Mount Holly Cemetery	.132
Mount Magazine State Park	166
Mount Nebo State Park	.154
Mount Sequoyah Recreation Center	
Mountain Harbor Resort & Spa	
Mountain Home Entertainment District	
Mountain Valley Spring Company	
Mountain View Tourism and Visitor Center.	
Mountain Village 1890	
5	
Mulberry River	.164
Murals	
Hot Springs.	
Texarkana	
Murphy Arts District	
Murry's Dinner Playhouse	.132
Museum of Automobiles	.135
Museum of Chaffee History	.162
Museum of Discovery	
Museum of Native American History	
Museum of Regional History.	
Museum of the Arkansas Grand Prairie	
Myrtie Mae's Cafè	
Mystic Caverns	
Nashville City Park.	
National Cemetery/Fayetteville	
National Cemetery/Fort Smith.	
National Cemetery/Little Rock	
National Commemorative Site	
National Park Duck Tours	
Native Dog Brewing.	.138
Natural Bridge	. 172
Neumeier Winery	. 171
Nevada County Depot Museum	.149
New Hope Missionary Baptist Church	.125
Newport Downtown Entertainment Park	. 118
Newton House Museum.	
Nimrod Lake	
Nite Lite Outdoors.	
Norfork Brewing Company.	
Norfork National Fish Hatchery	
North Cadron Creek	
North Central Arkansas Art Gallery	. 172
North Central Arkansas Foundation	
for the Arts and Education	
North Little Rock Heritage Center	
North Little Rock Welcome Center	
North Shore Riverwalk	
Northwest Arkansas Mall	160
Northwest Arkansas Naturals	. 170
Northwoods Trail System	.146
Oak Cemetery	
Oak Leaf Gallery and Gift Shop	
Oakland Cemetery	
Oaklawn Racing Casino Resort.	
Oil Heritage Park.	
Old Crossett Company House.	123
Old Frisco Depot.	
Old Independence Regional Museum	
Old Mill at T.R. Pugh Memorial Park, The.	
Old Post Mountain Bike Trail	
Old Rock Gym	
Old Spanish Treasure Cave	
Old State House Museum	
One Heart Playground	
Onyx Cave	. 156
Opera In The Ozarks at Inspiration Point	. 156
Osceola Municipal Golf Course.	
Osceola Parks & Recreation	118
Ouachita Artists Gallery and Studio	148
Ouachita Baptist University	
Jones Performing Arts Center	138
Ouachita Little Theatre.	
Ouachita National Forest	
	-

Ouachita National Recreation Trail 132	2, 148
Ouachita River Whitewater Park	
Our Lady of the Lake Church Museum	.125
Outlets of Little Rock	.132
Overflow National Wildlife Refuge	
Ozark Area Depot Museum	
Ozark Axe House	
Ozark Beer Co.	
Ozark Center Point Place	
Ozark Corn Maze	
Ozark Folkways Heritage Center	
Ozark Heritage Arts Center and Museum	
Ozark Highlands National	. 1/4
Recreation Trail	165
Ozark Highlands Nature Center	
Ozark Lake	
Ozark Mountain Music Makers	
Ozark Mountain Ziplines.	
Ozark National Forest, Sylamore District	
Paradise Cove Marina	
Paragould Community Center	
and Water Park	. 118
Paragould War Memorial/	
Statue of Liberty	. 118
Park at West End, The	.162
Parkin Archeological State Park	
Parrot Island Water Park	.162
Pea Ridge National Military Park	166
Peabody Splash Park	
Pedestal Rocks Scenic Area	166
Peebles Farm	. 117
Peel Ferry	.176
Peel Mansion Museum	
and Heritage Gardens	
Performing Arts Center	
Perry County Historical Museum	
Petit Jean State Park	
Photographer's Island	
Pickles Gap Village	
Pillow-Thompson House	
Pine Bluff City Parks	
Pine Bluff Convention Center	
Pine Bluff Historic Downtown Murals	.126
Pine Bluff/Jefferson County	100
Historical Museum	
Pinnacle Mountain State Park	
Pioneer Village, Rison	
Pioneer Village, Searcy	
Pirate's Cove Adventure Golf	146
Pivot Rock and Natural Bridge	
P.J. Ahern House.	
PJ's Corner	
Plantation Agriculture Museum State Park	
Pleasant Crossing	
Pleasant Hill Shooting Range	
Pocahontas Meteorite, The	.120
Pocket Community Theatre	.146
Pomeroy Planetarium	.126
Ponca Elk Education Center	166
Pond Creek National Wildlife Refuge	
Popeye Statue	
Poison Springs Battleground State Park	
Post Winery	
Potlatch Conservation Education Center	
Potts Inn Museum	166
Powhatan Historic State Park	
Prairie Grove Battlefield State Park	
Prescott Raceway Park	.149
President William Jefferson Clinton	140
Birthplace Home National Historic Site Presidential Park Wetlands	
Prim Rocks.	
	. 1/4

Pumpkin Hollow	0
Quapaw Baths and Spa	
Quapaw Canoe Company	
Quapaw Quarter	
Quarry Marina	
Quartz Crystal Mines/Rock Shops	
Queen Wilhelmina State Park	
Quigley's Castle 15	6
Quiver Archery Range	52
Rainbow Drive Resort	72
Randolph County Heritage Museum	
Rapps Barren Brewing Company	
Rapps Barren Settlement	
Rector Community Museum	
Red Curtain Theatre	8
Reed Mountain Park, Dam Overlook	
and River Bluff Nature Trail	65
Reed's Bridge Battlefield Heritage Park	9
Resettlement Village/Historic Clover Bend 12	22
Reynolds Performance Hall	
Reynolds Science Center Planetarium	
Rialto Community Arts Center	
Rialto Theatre, Searcy 13	
Rice-Upshaw House 1	17
Rick Evans Grandview Prairie	
Conservation Education Center	
and Wildlife Management Area 13	39
Ridges at Village Creek, The	
Riley Art Glass Studio	
Ritz Civic Theater	
Ritz Theatre14	
Riverfront Bike and Skate Park, Fort Smith 16	
River Lights in the Rock	34
River Market District	34
River Market Entertainment District	34
River Mountain Park	
Riverside International Speedway	
Riverside Park and River Center	
Riverview Skateboard Park 13	86
Robinson Center	86 84
	86 84
Robinson Center	86 84 18
Robinson Center. .13 Rock 'N' Roll Highway 67 Museum. .11	86 84 18 86
Robinson Center. .13 Rock 'N' Roll Highway 67 Museum. .11 Rock Region METRO Streetcars. .134, 13 Rock Town Distillery .13	86 84 18 86 84
Robinson Center. .13 Rock 'N' Roll Highway 67 Museum. .11 Rock Region METRO Streetcars. .134, 13 Rock Town Distillery .13 Rock Town River Outfitters. .134, 13	86 84 88 86 84
Robinson Center. .13 Rock 'N' Roll Highway 67 Museum. .11 Rock Region METRO Streetcars. .134,13 Rock Town Distillery .13 Rock Town River Outfitters. .134,13 Rock Town River Outfitters. .134,13 Rockport United Methodist Church. .14	86 84 86 84 86 87
Robinson Center. 13 Rock 'N' Roll Highway 67 Museum. 11 Rock Region METRO Streetcars. 134, 13 Rock Town Distillery 13 Rock Town River Outfitters. 134, 13 Rockport United Methodist Church. 14 Rockwater Marina. 13	36 34 18 36 34 36 47 36
Robinson Center. 13 Rock 'N' Roll Highway 67 Museum. 11 Rock Region METRO Streetcars. 134, 13 Rock Town Distillery 13 Rock Town River Outfitters. 134, 13 Rockport United Methodist Church. 14 Rockwater Marina. 13 Rogers Historical Museum 16	36 34 18 36 34 36 47 36
Robinson Center. 13 Rock 'N' Roll Highway 67 Museum. 11 Rock Region METRO Streetcars. 134, 13 Rock Town Distillery 13 Rock Town River Outfitters. 134, 13 Rockoport United Methodist Church. 14 Rockwater Marina. 13 Rogers Historical Museum 16 Rohwer Japanese American 16	86 84 86 86 86 86 86 86 86
Robinson Center. 13 Rock 'N' Roll Highway 67 Museum. 11 Rock Region METRO Streetcars. 134, 13 Rock Town Distillery .13 Rock Town River Outfitters. 134, 13 Rock Kown River Outfitters. 134, 13 Rockwater Marina. 13 Rogers Historical Museum 16 Rohwer Japanese American 12 Relocation Center 12	86 84 88 86 86 86 86 86 86 86 86 86 86 86 86
Robinson Center. 13 Rock 'N' Roll Highway 67 Museum. 11 Rock Region METRO Streetcars. 134, 13 Rock Town Distillery 13 Rock Town River Outfitters. 134, 13 Rockoport United Methodist Church. 14 Rockwater Marina. 13 Rogers Historical Museum 16 Rohwer Japanese American 16	86 84 88 86 86 86 86 86 86 86 86 86 86 86 86
Robinson Center. 13 Rock 'N' Roll Highway 67 Museum. 11 Rock Region METRO Streetcars. 134, 13 Rock Town Distillery .13 Rock Town River Outfitters. 134, 13 Rock Kown River Outfitters. 134, 13 Rockwater Marina. 13 Rogers Historical Museum 16 Rohwer Japanese American 12 Relocation Center 12	36 34 38 34 36 34 36 37 36 37 36 37 36 37 36 37 36 37 36 37 38 39
Robinson Center. 13 Rock 'N' Roll Highway 67 Museum. 11 Rock Region METRO Streetcars. 134, 13 Rock Town Distillery .13 Rock Town River Outfitters. 134, 13 Rock Kown River Outfitters. 134, 13 Rockyort United Methodist Church .14 Rockwater Marina. 13 Rogers Historical Museum 16 Rohwer Japanese American 12 Ron Coleman Mining .14	36 34 36 36 37 36 37 36 37 38 39 39 39 39 39 39 39 39 39 39 39 39 39 39 39 39 30 31 32 33 34 35 36 36 37 36 37 36 37 36 37 36 37 36 37 36 37 38 39 39 39 30 31 32 32
Robinson Center. 13 Rock 'N' Roll Highway 67 Museum. 11 Rock Region METRO Streetcars. 134, 13 Rock Town Distillery .13 Rock Town River Outfitters. 134, 13 Rockport United Methodist Church .14 Rockwater Marina. 13 Rogers Historical Museum .16 Rohwer Japanese American .12 Ron Coleman Mining .14 Ron Newport Recycle Education Park .12	36 34 36 36 37 36 37 36 37 36 37 38 39 34 35 36 37 38 39 34
Robinson Center. 13 Rock 'N' Roll Highway 67 Museum. 11 Rock Region METRO Streetcars. 134, 13 Rock Town Distillery 13 Rock Town Distillery 13 Rock Town River Outfitters. 134, 13 Rockport United Methodist Church. 14 Rockwater Marina. 13 Rogers Historical Museum 16 Rohwer Japanese American 12 Ron Coleman Mining 14 Ron Newport Recycle Education Park 12 Ron Robinson Theater 13 Royal Theatre 12	36 34 38 36 37 36 37 38 39 39 39 39 39 39 39 39 39 39 39 30 31 32 33 34 35 36 37 38 39 39 30 31 32 33 34 35 36 37 37 38 39 39 30 31 32 33 34 35 36 37 37 38 39 30 31
Robinson Center. 13 Rock 'N' Roll Highway 67 Museum. 11 Rock Region METRO Streetcars 134, 13 Rock Town Distillery 13 Rock Town Distillery 13 Rock Town River Outfitters 134, 13 Rockyort United Methodist Church 14 Rockwater Marina 13 Rogers Historical Museum 16 Rohwer Japanese American 12 Ron Coleman Mining 14 Ron Newport Recycle Education Park 12 Ron Robinson Theater 13 Royal Theatre 12 Rush Historic District, Buffalo National River 17	36 4 86 66 27 77 93 4 86 76 86 86 76 86 86 76 86 </td
Robinson Center. 13 Rock 'N' Roll Highway 67 Museum. 11 Rock Region METRO Streetcars. 134, 13 Rock Town Distillery 13 Rock Town River Outfitters 134, 13 Rock Town River Outfitters 134, 13 Rock Town River Outfitters 134, 13 Rockwater Marina 13 Rogers Historical Museum 14 Rohwer Japanese American 16 Roh Coleman Mining 14 Ron Robinson Theater 12 Ron Robinson Theater 13 Royal Theatre 12 Rush Historic District, Buffalo National River 13	36 4 86 4<
Robinson Center. 13 Rock 'N' Roll Highway 67 Museum. 11 Rock Region METRO Streetcars. 134, 13 Rock Town Distillery .13 Rock Town River Outfitters. 134, 13 Rock Town River Outfitters. .14, 13 Rock Town River Outfitters. .14, 13 Rockyort United Methodist Church .14 Rockwater Marina. .13 Rogers Historical Museum .16 Rohwer Japanese American .12 Ron Coleman Mining .14 Ron Robinson Theater .12 Ron Robinson Theater .12 Rush Historic District, Buffalo National River .17 Rusty Tractor Vineyards .13 Saddlebock Brewery and Restaurant. .17	36 4 86 4 66 4 70 4 86 4 70 4 86 4 70 4 86 4 70 4 86 4 70 4 70 4 70 4 70 1
Robinson Center. 13 Rock 'N' Roll Highway 67 Museum. 11 Rock Region METRO Streetcars. 134, 13 Rock Town Distillery .13 Rock Town River Outfitters. 134, 13 Rock Town River Outfitters. .134, 13 Rock Town River Outfitters. .14, 13 Rockwater Marina. .13 Rogers Historical Museum .16 Rohwer Japanese American .12 Ron Coleman Mining .14 Ron Robinson Theater .12 Ron Robinson Theater .13 Royal Theatre .12 Rush Historic District, Buffalo National River .17 Rush Historic District, Buffalo National River .17 Saddlebock Brewery and Restaurant. .17 Saline River .12	364 364 364 364 364 364 364 364 366 2747 348 364 0 365 366 3747 394 366 367 368 366 367 368 366 367 368 366 367 368 367 368 368 367 368 3
Robinson Center. 13 Rock 'N' Roll Highway 67 Museum. 11 Rock Region METRO Streetcars. 134,13 Rock Town Distillery 13 Rock Town Distillery 13 Rock Town River Outfitters. 134,13 Rockport United Methodist Church. 14 Rockwater Marina 13 Rogers Historical Museum 16 Rohwer Japanese American 12 Ron Coleman Mining 14 Ron Robinson Theater 13 Royal Theatre 12 Ron Robinson Theater 13 Royal Theatre 13 Saddlebock Brewery and Restaurant. 17 Saline River 12 Sandy Beach on Greers Ferry Lake 17	364 3
Robinson Center. 13 Rock 'N' Roll Highway 67 Museum. 11 Rock Region METRO Streetcars 134, 13 Rock Town Distillery 13 Rock Town Distillery 13 Rock Town Distillery 13 Rock Town River Outfitters 134, 13 Rockport United Methodist Church 14 Rockwater Marina 13 Rogers Historical Museum 16 Rohwer Japanese American 16 Rohwer Japanese American 12 Ron Coleman Mining 14 Ron Robinson Theater 12 Ron Robinson Theater 13 Royal Theatre 12 Rush Historic District, Buffalo National River 17 Rusty Tractor Vineyards 13 Saddlebock Brewery and Restaurant 17 Saline River 12 Sandy Beach on Greers Ferry Lake 17 Sandy Beach Park, Camden 13	364 364 364 367 36 27 294 364 70 874 99 363 364 366 37 37 99 4 86 40 874 99 364 365 37 37 99 4 86 40 874 99 365 37 39 4 86 40 874 99 365 367 36 37 37 99 48 66 40 874 99 367 <t< td=""></t<>
Robinson Center. 13 Rock 'N' Roll Highway 67 Museum. 11 Rock Region METRO Streetcars. 134,13 Rock Town Distillery 13 Rock Town Distillery 13 Rock Town River Outfitters. 134,13 Rockport United Methodist Church. 14 Rockwater Marina 13 Rogers Historical Museum 16 Rohwer Japanese American 12 Ron Coleman Mining 14 Ron Robinson Theater 13 Royal Theatre 12 Ron Robinson Theater 13 Royal Theatre 13 Saddlebock Brewery and Restaurant. 17 Saline River 12 Sandy Beach on Greers Ferry Lake 17	364 364 364 367 36 27 294 364 70 874 99 363 364 366 37 37 99 4 86 40 874 99 364 365 37 37 99 4 86 40 874 99 365 37 39 4 86 40 874 99 365 367 36 37 37 99 48 66 40 874 99 367 <t< td=""></t<>
Robinson Center. 13 Rock 'N' Roll Highway 67 Museum. 11 Rock Region METRO Streetcars 134, 13 Rock Town Distillery 13 Rock Town Distillery 13 Rock Town Distillery 13 Rock Town River Outfitters 134, 13 Rockport United Methodist Church 14 Rockwater Marina 13 Rogers Historical Museum 16 Rohwer Japanese American 16 Rohwer Japanese American 12 Ron Coleman Mining 14 Ron Robinson Theater 12 Ron Robinson Theater 13 Royal Theatre 12 Rush Historic District, Buffalo National River 17 Rusty Tractor Vineyards 13 Saddlebock Brewery and Restaurant 17 Saline River 12 Sandy Beach on Greers Ferry Lake 17 Sandy Beach Park, Camden 13	364 364 367 366 277 294 2864 0 287 29 363 364 366 277 294 286 40 287 29 38 364 368 367 366 277 294 286 40 2874 39 38 363 367 366 277 294 286 40 2874 39 38
Robinson Center. 13 Rock 'N' Roll Highway 67 Museum. 11 Rock Region METRO Streetcars 134, 13 Rock Town Distillery 13 Rock Town Distillery 13 Rock Town River Outfitters 134, 13 Rockyort United Methodist Church 14 Rockwater Marina 13 Rogers Historical Museum 16 Rohwer Japanese American 16 Roh Coleman Mining 14 Ron Coleman Mining 14 Ron Robinson Theater 12 Ron Robinson Theater 13 Royal Theatre 12 Rush Historic District, Buffalo National River 17 Saddlebock Brewery and Restaurant. 17 Saddlebock Brewery and Restaurant. 17 Sandy Beach on Greers Ferry Lake 17 Sandy Beach Park, Camden 13 Sans Souci Landing. 11 Saracen Casino Resort 12	364 364 367 36 277 94 864 98
Robinson Center. 13 Rock 'N' Roll Highway 67 Museum. 11 Rock Region METRO Streetcars. 134, 13 Rock Town Distillery 13 Rock Town River Outfitters 134, 13 Rock Town River Outfitters 134, 13 Rock Town River Outfitters 134, 13 Rockwater Marina 13 Rogers Historical Museum 14 Rohwer Japanese American 16 Rohver Japanese American 12 Ron Coleman Mining 14 Ron Newport Recycle Education Park 12 Ron Robinson Theater 13 Royal Theatre 12 Rush Historic District, Buffalo National River 17 Rush Historic District, Buffalo National River 17 Saddlebock Brewery and Restaurant 17 Saline River 12 Sandy Beach on Greers Ferry Lake 17 Sans Souci Landing 13 Saracen Casino Resort 12 Saracen Landing 14	364 364 367 36 27 294 364 37 398 364 398 36 37 394 366 36 37 398 36 37 398 36 37 398 36 37 398 36 37 398 36 37 398 36 37 398 36 37 398 36 37 38 36 37 398 36 37 38 36 37 38 38 36 37 38 38 36 37 38 38 36 37 38 38 36 37 38 38 36 37 38 38 36 37 38 38 36 37 38 38 36 37 38 38 36 37 38 38 36 37 38 38 36 37 38 38 36 37 38 38 36 37 38 38 36 37 38 38 36 37 38 <t< td=""></t<>
Robinson Center. 13 Rock 'N' Roll Highway 67 Museum. 11 Rock Region METRO Streetcars. 134, 13 Rock Town Distillery 13 Rock Town River Outfitters. 134, 13 Rock Town River Outfitters. 134, 13 Rock Town River Outfitters. 134, 13 Rockwater Marina. 13 Rogers Historical Museum 16 Rohwer Japanese American 16 Rohwer Japanese American 12 Ron Coleman Mining 14 Ron Newport Recycle Education Park 12 Ron Robinson Theater 13 Royal Theatre 12 Rush Historic District, Buffalo National River 17 Saddlebock Brewery and Restaurant 17 Saline River 12 Sandy Beach Park, Camden 13 Sans Souci Landing 11 Saracen Landing 112 Sasasfaras Springs Vineyard and Winery 16	364 3
Robinson Center. 13 Rock 'N' Roll Highway 67 Museum. 11 Rock Region METRO Streetcars. 134, 13 Rock Town Distillery	364 364
Robinson Center. 13 Rock 'N' Roll Highway 67 Museum. 11 Rock Region METRO Streetcars 134, 13 Rock Town Distillery 13 Rock Town Distillery 13 Rock Town Distillery 13 Rock Town River Outfitters 134, 13 Rockport United Methodist Church 14 Rockwater Marina 13 Rogers Historical Museum 16 Rohwer Japanese American 16 Rohwer Japanese American 14 Ron Coleman Mining 14 Ron Robinson Theater 13 Royal Theatre 12 Ron Robinson Theater 13 Saddlebock Brewery and Restaurant 17 Saldlebock Brewery and Restaurant 17 Salne River 12 Sandy Beach on Greers Ferry Lake 17 Sans Souci Landing 11 Saracen Casino Resort 12 Saracen Casino Resort 12 Saracen Casino Resort 12 Saracen Casino Resort 12 Saracen Landing 12 Sasafras Springs Vineyard and Winery	864 8
Robinson Center. 13 Rock 'N' Roll Highway 67 Museum. 11 Rock Region METRO Streetcars 134, 13 Rock Town Distillery 13 Rock Town Distillery 13 Rock Town River Outfitters 134, 13 Rock Town River Outfitters 134, 13 Rock Town River Outfitters 134, 13 Rockport United Methodist Church 14 Rockwater Marina 13 Rogers Historical Museum 16 Rohwer Japanese American 16 Rohwer Japanese American 12 Ron Coleman Mining 14 Ron Newport Recycle Education Park 12 Ron Robinson Theater 13 Royal Theatre 12 Rush Historic District, Buffalo National River 17 Saldlebock Brewery and Restaurant 17 Saldlebock Brewery and Restaurant 17 Sandy Beach Park, Camden 13 Sans Souci Landing 11 Saracen Casino Resort 12 Sasafras Springs Vineyard and Winery 16 Saunders Museum 15 Scott County Museum of History <td< td=""><td>864 8</td></td<>	864 8
Robinson Center. 13 Rock 'N' Roll Highway 67 Museum. 11 Rock Region METRO Streetcars 134, 13 Rock Town Distillery 13 Rock Town Distillery 13 Rock Town River Outfitters 134, 13 Rock Town River Outfitters 134, 13 Rock Town River Outfitters 134, 13 Rockyort United Methodist Church 14 Rockwater Marina 13 Rogers Historical Museum 16 Rohwer Japanese American Relocation Center Relocation Center 12 Ron Robinson Theater 12 Ron Robinson Theater 13 Royal Theatre 12 Rush Historic District, Buffalo National River 17 Rush Historic District, Buffalo National River 17 Saddlebock Brewery and Restaurant 17 Saldlebock Brewery and Restaurant 17 Sandy Beach Park, Camden 13 Saracen Casino Resort 12 Saracen Landing 12 Sact County Museum of History 16 Sauders Museum 15 Scott County Museum of History <td>648646766 2779486408498627037125</td>	648646766 2779486408498627037125
Robinson Center. 13 Rock 'N' Roll Highway 67 Museum. 11 Rock Region METRO Streetcars 134, 13 Rock Town Distillery 13 Rock Town River Outfitters 134, 13 Rock Town River Outfitters 134, 13 Rock Town River Outfitters 134, 13 Rockyort United Methodist Church 14 Rockwater Marina 13 Rogers Historical Museum 16 Rohwer Japanese American 12 Ron Coleman Mining 14 Ron Newport Recycle Education Park 12 Ron Robinson Theater 13 Royal Theatre 12 Rush Historic District, Buffalo National River 17 Rush Historic District, Buffalo National River 17 Saddlebock Brewery and Restaurant 17 Sandy Beach Or Greers Ferry Lake 17 Sanas Souci Landing 11 Saracen Casino Resort 12 Sanders Museum 15 Scott County Museum of History 16 Saunders Museum 15 Scott Settlement 13	6 4 8 6 4 6 7 6 6 7 7 9 4 8 6 4 0 8 4 9 8 6 7 0 3 7 2 5 6
Robinson Center. 13 Rock 'N' Roll Highway 67 Museum. 11 Rock Region METRO Streetcars. 134, 13 Rock Town Distillery 13 Rock Town River Outfitters 134, 13 Rockwater Marina 13 Rogers Historical Museum 14 Rohwer Japanese American 16 Rohwer Japanese American 12 Ron Coleman Mining 14 Ron Newport Recycle Education Park 12 Ron Robinson Theater 13 Royal Theatre 12 Rush Historic District, Buffalo National River 17 Rush Historic District, Buffalo National River 17 Saddlebock Brewery and Restaurant 17 Saldy Beach on Greers Ferry Lake 17 Sandy Beach Park, Camden 13 Saracen Landing 12 Saunders Museum 15 Scott County Museum of History 16 Saunders Museum 15 Scott County Museum	64 86 4 6 7 6 6 27 7 9 4 8 6 4 0 8 7 9 8 8 2 7 0 3 7 2 5 6 4
Robinson Center.13Rock 'N' Roll Highway 67 Museum.11Rock Region METRO Streetcars.134, 13Rock Town Distillery13Rock Town Distillery13Rock Town River Outfitters.134, 13Rockport United Methodist Church.14Rockwater Marina13Rogers Historical Museum16Rohwer Japanese American12Ron Coleman Mining14Ron Coleman Mining14Ron Robinson Theater13Royal Theatre12Ron Robinson Theater13Saddlebock Brewery and Restaurant.13Saddlebock Brewery and Restaurant.17Saine River12Sandy Beach On Greers Ferry Lake17Sans Souci Landing.11Saracen Casino Resort12Sact County Museum of History.15Scott County Museum of History.15Scott Joplin Mural18Scott Settlement13Saercy Art Gallery.13Searcy Art Gallery.13Searcy Art Gallery.13Saercy Art Gallery.13	648646766 277948640879886203725646
Robinson Center. 13 Rock 'N' Roll Highway 67 Museum. 11 Rock Region METRO Streetcars. 134, 13 Rock Town Distillery 13 Rock Town River Outfitters 134, 13 Rockwater Marina 13 Rogers Historical Museum 14 Rohwer Japanese American 16 Rohwer Japanese American 12 Ron Coleman Mining 14 Ron Newport Recycle Education Park 12 Ron Robinson Theater 13 Royal Theatre 12 Rush Historic District, Buffalo National River 17 Rush Historic District, Buffalo National River 17 Saddlebock Brewery and Restaurant 17 Saldy Beach on Greers Ferry Lake 17 Sandy Beach Park, Camden 13 Saracen Landing 12 Saunders Museum 15 Scott County Museum of History 16 Saunders Museum 15 Scott County Museum	648646766 277948640879886203725646
Robinson Center. 13 Rock 'N' Roll Highway 67 Museum. 11 Rock Region METRO Streetcars 134, 13 Rock Town Distillery 13 Rock Town Distillery 13 Rock Town Distillery 13 Rock Town River Outfitters 134, 13 Rockport United Methodist Church 14 Rockwater Marina 13 Rogers Historical Museum 16 Rohwer Japanese American 16 Rohwer Japanese American 14 Ron Coleman Mining 14 Ron Robinson Theater 13 Royal Theatre 12 Ron Robinson Theater 13 Saddlebock Brewery and Restaurant 17 Satdlebock Brewery and Restaurant 17 Sandy Beach on Greers Ferry Lake 17 Sans Souci Landing 11 Saracen Casino Resort 12 Sarafras Springs Vineyard and Winery 16 Scott County Museum of History 15 Scott Joplin Mural 18 Searcy Jorlin Mural 18 Seart Settlement 13 Searoty Art Galler	6486467666 2779486408498627037525646467
Robinson Center. 13 Rock 'N' Roll Highway 67 Museum. 11 Rock Region METRO Streetcars 134, 13 Rock Town Distillery 13 Rock Town River Outfitters 134, 13 Rock Town River Outfitters 134, 13 Rock Town River Outfitters 134, 13 Rockyort United Methodist Church 14 Rockwater Marina 13 Rogers Historical Museum 16 Rohwer Japanese American 16 Rohwer Japanese American 12 Ron Coleman Mining 14 Ron Newport Recycle Education Park 12 Ron Robinson Theater 13 Royal Theatre 12 Rush Historic District, Buffalo National River 17 Rush Historic District, Buffalo National River 17 Saldlebock Brewery and Restaurant 17 Saldlebock Brewery and Restaurant 17 Sandy Beach Park, Camden 13 Sans Souci Landing 11 Saracen Landing 12 Sasafras Springs Vineyard and Winery 16 Saunders Museum 15 Scott County Museum of Hi	64 864 864 864 984 986 986 703 725 646 647 6 10
Robinson Center. 13 Rock 'N' Roll Highway 67 Museum. 11 Rock Region METRO Streetcars 134, 13 Rock Town Distillery 13 Rock Town River Outfitters 134, 13 Rock Town River Outfitters 134, 13 Rock Town River Outfitters 134, 13 Rockport United Methodist Church 14 Rockwater Marina 13 Rogers Historical Museum 16 Rohwer Japanese American 16 Rohwer Japanese American 12 Ron Coleman Mining 14 Ron Newport Recycle Education Park 12 Ron Robinson Theater 13 Royal Theatre 12 Rush Historic District, Buffalo National River 17 Rusty Tractor Vineyards 13 Saddlebock Brewery and Restaurant 17 Saldlebock Brewery and Restaurant 17 Sandy Beach Park, Camden 13 Sans Souci Landing 11 Saracen Landing 12 Sasafras Springs Vineyard and Winery 16 Saunders Museum 15 Scott County Museum of History 15	64486467766 277948640849862037256646766
Robinson Center. 13 Rock 'N' Roll Highway 67 Museum. 11 Rock Region METRO Streetcars 134, 13 Rock Town Distillery 13 Rock Town Distillery 13 Rock Town River Outfitters 134, 13 Rock Town River Outfitters 134, 13 Rockyort United Methodist Church 14 Rockwater Marina 13 Rogers Historical Museum 16 Rohwer Japanese American Relocation Center Relocation Center 12 Ron Coleman Mining 14 Ron Newport Recycle Education Park 12 Ron Robinson Theater 13 Royal Theatre 12 Rush Historic District, Buffalo National River 17 Saddlebock Brewery and Restaurant 17 Saldlebock Brewery and Restaurant 17 Sandy Beach Park, Camden 13 Sans Souci Landing 11 Saracen Casino Resort 12 Saracen Landing 12 Sact County Museum of History 16 Saunders Museum 15 Scott Joplin Mural 13	648646766 27794864084986203725646467664
Robinson Center. 13 Rock 'N' Roll Highway 67 Museum. 11 Rock Region METRO Streetcars 134, 13 Rock Town Distillery 13 Rock Town River Outfitters 134, 13 Rock Town River Outfitters 134, 13 Rock Town River Outfitters 134, 13 Rockport United Methodist Church 14 Rockwater Marina 13 Rogers Historical Museum 16 Rohwer Japanese American 16 Rohwer Japanese American 12 Ron Coleman Mining 14 Ron Newport Recycle Education Park 12 Ron Robinson Theater 13 Royal Theatre 12 Rush Historic District, Buffalo National River 17 Rusty Tractor Vineyards 13 Saddlebock Brewery and Restaurant 17 Saldlebock Brewery and Restaurant 17 Sandy Beach Park, Camden 13 Sans Souci Landing 11 Saracen Landing 12 Sasafras Springs Vineyard and Winery 16 Saunders Museum 15 Scott County Museum of History 15	648646766 27794864084986203725646467664

Seven Devils Swamp Natural Area	126
Sevier County Museum	139
Shiloh Museum of Ozark History	170
Shoal Bay and Paris City Lake	. 166
Shoppach House Historic Park	
Shoppes at Pinnacle Hills, The	. 166
Shopping/Art Galleries, Heber Springs	
Shores Lake Recreation Area	
Siloam Springs Center for the Arts	
Siloam Springs Kayak Park.	
Siloam Springs Museum	
Simmons Bank Arena	
Skydive Fayetteville	
Slaughter Pen Bike Park.	
Slingshot Spa City Car Rentals	
Sorghum Hollow Horse Camp	
South Arkansas Arboretum	
South Arkansas Arts Center	
South Arkansas Symphony	
South Fork Nature Center	
South Fork of the Spring River	
South on Main.	
Southern Arkansas University	104
Brinson Fine Arts Building.	1/17
Southern Tenant Farmers Museum	
Southland Casino Racing.	
Spadra Waterfront Marina	
Spartan Adventure Park.	
Splash Pad at Tyndall Park	
Splash Zone Water Park, Jacksonville	
Spring Park	
Spring River	
Spirits of the Basin Tour	
Square Park	
St. Charles Museum	
St. Francis County Museum	
St. Francis National Forest	
St. Francis River Bridge	
St. Joseph Center of Arkansas	. 130
St. Mary's Catholic Church, Altus.	152
St. Mary Catholic Church,	105
Helena-West Helena State Line Post Office/Federal Building	125
Statehouse Convention Center.	
Steele Stevens Heritage Park	
Steinhouse Keller	
Studio Theatre and Lobby Bar	134
Subiaco Abbey, Subiaco Academy and	170
Coury House Retreat Center	
Sugar Loaf Mtn. National Nature Trail	
Sugarloaf Mountain	
Sultana Historic Marker	
SUP Outfitters	
Swan Sightings on Magness Lake	
Syllamo Mountain Bike Trail	
Symphony of Northwest Arkansas (SONA).	
T-Rex Go-Karts/Laser Tag/Ropes Course	
T-Rex Jurassic Golf	140
Talimena National Scenic Byway	1/10
Terra Studios Texarkana Entertainment District	
Texarkana Regional Arts Center	
Texarkana Symphony Orchestra	
Thad Kelly Courtyard	
TheatreSquared	160
Thorncrown Chapel.	
Three Rivers Trailhead	

Tilden Rodgers Sports Complex	.122
Tiny Town	
Toad Suck Park.	
Toltec Mounds Archeological State Park	
Tom Roe Riverfront Memorial Park	
Tom Tomlinson Art and Science Center	
Tommy Marshall Curiosity Center	
Tontitown Historical Museum	
Tontitown Winery	. 171
Topgolf	166
Trace Bicycle and Pedestrian Trail, The	139
Tracy's on the Lake	.173
Trail of Tears Exhibit.	136
Tri-County Lake	
Truman Baker Park	
Turner Neal Museum of Natural History	
Turpentine Creek Wildlife Refuge	
Turtle Back Ridge	.158
Twin Springs Park, City Park	
and Bob Henry Park	168
Two Rivers Museum	.138
Two Rivers Park and Bridge	.134
Tyler Bend Visitor Center,	
Buffalo National River.	176
Unexpected, The.	
Union Square District.	
United States Marshals Museum	
University Museum and Cultural Center	
University of Arkansas-Fayetteville	160
University of Arkansas-Fayetteville	
Sports Museums	160
University of Arkansas-Fort Smith	
Drennen-Scott Historical Site	. 171
University of Arkansas-Little Rock	
Fine Arts Galleries	12/
University of Arkansas-Pine Bluff	.134
	407
Fine Art Gallery	. 127
University of Arkansas-Pulaski Tech	
Center for Humanities and Arts	136
University of the Ozarks Walton	
Fine Arts Center	.154
Urban Air Adventure Park	
Urban Forest Axe House	
Urban Forge	
U.S. Civil Rights Trail.	
Valley Street Skate Park	
	.140
Van Buren County Historical	470
Society Museum	
Van Buren Downtown Historic District	
Ventris Trails End Resort	
Veteran's Memorial), 136
Veteran's Park, Keo	130
Veterans Wall of Honor, Bella Vista.	.152
Vietnam Veterans Museum.	
Village Creek State Park.	
Vineyard Cabin	.104
Walk Railroad History Hiking Trail	
Walmart AMP	166
Walmart Museum, The	.153
Walnut Ridge	
Army Flying School Museum, The	.122
Walnut Ridge Depot	.122
Walton Arts Center	160
Wapanocca National Wildlife Refuge	
War Eagle Cavern on Beaver Lake.	
War Eagle Mill/War Eagle Bridge	
	100
War Memorial Park Natural Play Area	10.4
and Pavilion	.134
War Memorial Stadium	
Warfield Concerts	
Warren Speedway	. 127
Wattensaw Bayou Water Trail	
Weekend Theater	
West Mountain Brewing Company.	
Western Arkansas Ballet	
Western Arkansas Ballet	.162

INDEX

White House Cafe
White Oak Lake State Park
White River
White River Inn, The
White River Trout Club
White Rock Mountain Recreation Area 165
Whitton Farms
Wiggins Cabin
Wild Bill's Outfitter
Wild Wilderness Drive-Through Safari 162
Wildwood Park for the Arts
William Carl Garner Visitor Center
William Looney Tavern
Wilson Café and Tavern, The
Winery of Hot Springs, The
Winthrop Rockefeller Institute
Withrow Springs State Park
Witt Stephens, Jr. Central Arkansas
Nature Center
Wolf Pen Gap
Wolf Pen Recreation Area
Womble Trail
Woodland Mead
Miniature Golf and Disc Golf
Woolly Hollow State Park
World War II Japanese American
Internment Museum
Yeager Junction Quick Stop

CITIES

Alma	2
Altus	2
Arkadelphia	8
Arkansas City	3
Ashdown	В
Augusta	7
Barton	3
Batesville	2
Bauxite	8
Beaver	2
Bella Vista	2
Benton	8
Bentonville	2
Berryville	3
Big Flat	2
Bismarck	В
Blytheville	7
Booneville	3
Boxley	3
Bradley	8
Brinkley	3
Bull Shoals	2
Cabot	В
Caddo Valley	8
Calico Rock	2
Camden	В
Casscoe	3
Centerville	3
Charleston	3
Cherokee Village	2
Clarksville	4
Clinton	2
Columbus 139	9
Conway	8
Corning	7
Cotter	2
Crossett	3
Dalton	
Dardanelle	4

	. 139
Des Arc	128
Dover	154
Dumas	123
Dyess	
Earle	
El Dorado	
Elm Springs	
Eudora	
Eureka Springs	
Fairfield Bay	
Fayetteville	
Flippin	
Fordyce	
Forrest City.	
Fort Smith	
Fouke	
Garfield	
Gilbert	
Gillett	
Glenwood	
Greenbrier	
Greenwood	
Greers Ferry.	
Hamburg	
Hardy.	
Harrisburg	
Harrison.	
Hazen	
Heber Springs	
Helena-West Helena	
Holiday Island	
Horseshoe Bend.	
Hot Springs	
Huntsville	
Jacksondorf.	117
JacksonportJacksonville	
Jacksonport	129
Jacksonville	129 164
Jacksonville	129 164 125
Jacksonville Jasper Jerome	129 164 125 125
JacksonvilleJasperJeromeJersey	129 164 125 125 125 147
Jacksonville	129 164 125 125 147 117
Jacksonville	129 164 125 125 147 117 129
Jacksonville	129 164 125 125 147 117 129 147 125
Jacksonville	129 164 125 125 147 147 129 147 125 125 174
Jacksonville	129 164 125 125 147 117 129 147 125 174 164
Jacksonville	129 164 125 125 147 117 129 147 125 147 125 174 164 118
Jacksonville	129 164 125 125 127 127 147 129 147 125 174 164 118 174
Jacksonville	129 164 125 125 147 117 129 147 125 174 164 118 174 164
Jacksonville	129 164 125 125 147 117 129 147 125 147 125 174 164 118 174 164 130
Jacksonville	129 164 125 125 147 117 129 147 125 147 125 174 164 118 174 164 118 174 164 130 130
Jacksonville	129 164 125 125 147 129 147 129 147 129 147 125 174 164 174 164 130 130 134
Jacksonville	129 164 125 125 147 129 147 129 147 125 147 125 174 164 164 130 134 134 118
Jacksonville	129 164 125 125 127 117 129 147 125 174 164 164 164 164 130 134 134 118 134 118
Jacksonville	129 164 125 125 147 125 147 129 147 125 174 164 164 164 130 134 118 164 118 164 147
Jacksonville	129 164 125 125 127 129 147 129 147 125 174 164 174 164 130 130 134 164 147 147
Jacksonville	129 164 125 125 127 129 147 129 147 125 174 164 164 164 130 130 134 164 118 164 118 164 118 125 147 164 130 134 134 134 134 134 147 124 147 125 147 125 147 164 130 134 147 124 147 147 147 147 147 144 144 114 144 144 144 144 144 144 144 144 144 144 147
Jacksonville	129 164 125 125 127 117 129 147 125 174 164 164 174 164 130 130 134 164 118 164 118 164 118 164 118 164 118 164 118 164 118 164 118 118 117 129 117 129 147 125 147 125 147 125 147 125 147 125 147 125 147 125 147 125 147 125 147 125 147 125 147 125 147 125 147 164 118 164 130 134 164 118 164 118 124 118
Jacksonville	129 164 125 125 127 117 129 147 125 147 125 174 164 174 164 130 130 134 164 118 164 147 174 118 164 118 164
Jacksonville	129 164 125 125 127 127 129 147 129 147 125 174 164 164 130 130 134 164 147 147 147 147 147 126
Jacksonville	129 164 125 125 127 129 147 129 147 125 174 164 174 164 130 130 130 131 164 147 126 118 164 126 126 118 125 117 129 147 129 147 125 147 125 147 125 147 125 147 147 125 147 147 144 118 174 164 147 147 147 147 164 147 147 147 164 147 147 147 164 147 147 164 147 147 164 147 144 147 147 144 147 144 147 144 147 144 147 144 147 144 126 144
Jacksonville	129 164 125 125 127 129 147 129 147 125 174 164 164 130 130 134 164 130 134 164 147 147 147 125 174 164 118 164 118 164 125 125 174 164 126 125 174 164 126 125 174 164 126 125 174 164 118 164 118 118
Jacksonville	129 164 125 125 127 129 147 129 147 125 174 164 164 164 130 134 164 118 164 118 164 118 164 118 118 117
Jacksonville	129 164 125 125 127 129 147 129 147 125 174 164 164 174 164 130 134 164 118 147 126 118 126 118 121 124 134
Jacksonville	129 164 125 125 127 117 129 147 125 174 164 164 164 164 130 130 134 164 118 164 118 164 126 118 126 118 126 118 121 121 121 125 124 164 118 124 124 126 120 120 124 126 124 126 124 126 124 126 124 126 127 134 134
Jacksonville . Jasper . Jerome . Jersey . Jessieville . Jonesboro . Keo . Kirby . Lake Village . Lakeview . Lakeview . Lavaca . Lepanto . Leslie . Lincoln . Little Italy . Little Italy . Little Rock . Lonoke . Madison . Magazine . Magnolia . Malvern . Mamoth Spring . Manila . Marion . Marion . Marion . Marked Tree . Marshall . Mayflower . Maynard . Mayflower . Maynard .	129 164 125 125 127 127 129 147 129 147 125 174 164 174 164 130 130 134 164 118 164 118 164 118
Jacksonville	129 164 125 125 127 129 147 129 147 125 174 164 174 164 130 130 130 130 130 131 164 147 126 118 126 118 126 118 126 118 126
Jacksonville	129 164 125 125 127 129 147 125 174 164 164 164 130 130 134 164
Jacksonville	129 164 125 125 127 129 147 129 147 125 174 164 164 130 130 134 164 147 147 147 126 118 164 118 164 118 164 118 164 118 164 126 117 125 174 164 130 130 134 126 117 125 174 164 130 134 126 118 126 117 125 174 164 130 134 126 118 126 118 126 118 126 118 126 118 124 118 124
Jacksonville . Jasper . Jerome . Jersey . Jessieville. Jonesboro . Keo . Kirby . Lake Village . Lakeview . Lavaca . Lepanto . Leslie . Lincoln . Little Italy . Little Italy . Little Italy . Little Rock . Lonoke. Madison . Magazine . Magazine . Magnolia . Malvern . Mammoth Spring . Manila . Mansfield . Marianna . Marianna . Marshall . Mayflower . Maynard . McGehee . McNeil . Mena . Monticello .	129 164 125 125 127 129 147 129 147 125 174 164 164 164 130 130 134 164 118 164 147 147 126 118 118 118 118 118 118 121
Jacksonville	129 164 125 125 127 129 147 129 147 125 174 164 164 164 174 164 130 130 134 164 118 164 147 126 147 126 147 126 134 126 134 126 134 126 134 126 134 126 127 125 134 126 134

Mountain Home																		. 174
Mountain Pine																		
Mountain View																		
																		.164
Mulberry																		
Murfreesboro																		
Nashville																		.149
Newport																		
Norfork																		
Norman																		
North Little Rock																		
Oark																		
Ola	•	•	•	•	•	•			•	•	•	•	•	•	•	•	•	.165
Osceola						•												. 118
Ozark						•												.165
Paragould																		. 118
Paris																		.165
Parkdale																		.126
Parkin																		.120
Pea Ridge																		166
																		.176
Pelsor																		
Perryville																		
Piggott.																		
Pine Ridge																		
Pocahontas																		.120
Ponca																		
Pottsville																		
Powhatan																		.120
Prairie Grove																		
Prescott				•		•						•				•		.149
Rector						•												.120
Rison																		.149
Rogers																		166
Rohwer																		. 127
Russellville																		166
Salem																		
Scott																		
Searcy																		
Sheridan																		.149
Sherwood																		136
Siloam Springs																		168
																		.149
Springdale																		
St. Charles																		
St. Francis			-		-		 -	-		-	-				-			
St. Joe																		
Star City				•		•						•				•		. 127
Stuttgart						•												. 127
Subiaco						•												. 170
Sulphur Springs																		. 171
Texarkana																		150
Tontitown																		. 171
Turrell																		.120
Tyronza																		
Van Buren																		
Walcott																		
Waldron																		
Walnut Ridge																		
Warren.																		
Washington																		
West Fork.																		
West Memphis																		
White Hall																		
Wickes																		
Wiederkehr Village																		
Wilmot																		
Wilson																		
Winslow																		
Wynne																		
Yellville						•												. 176

ATTRACTIONS

A.G. Russell Knives
Arkansas and Missouri Railroad 168
Arkansas Heritage
Arkansas Highway Safety Office 10
Arkansas Museum of Fine Arts
Arkansas National Guard Museum
Arkansas State Parks 14-15
Big Rock Fun Park131
Blytheville Air Force Base Exhibition
Bull Shoals Caverns
Chaffee Crossing
Cosmic Cavern
Crystal Bridges Museum of American Art 24
Delta Dirt Distillery
Eclectic Estates
Gangster Museum of America, The
Garvan Woodland Gardens
Grange, The
Great Passion Play, The
Hemingway-Pfeiffer Museum &
Educational Center
Historic Dyess Colony: Johnny Cash
Boyhood Home
Lakeport Plantation
Loco Ropes
Magic Springs Theme & Water Park
Momentary, The 24
Museum of Automobiles
Oaklawn Racing Casino Resort
Opera in the Ozarks
Outlets of Little Rock
Rogers Historical Museum
Ron Coleman Mining and Zip Lining
Scott Family Amazeum
Southern Tenant Farmers Museum 92
St. Mary Church
Sunken Lands Cultural Roadway
Superior Bathhouse Brewery 100
Terra Studios
Turpentine Creek Wildlife Refuge 156
William J. Clinton
Presidential Center and Park

CAMPING/CANOEING/ Cottages/Cabins

Arkansas State Parks	
Buffalo Camping and Canoeing	
Buffalo River Float Service	
Buffalo River Outfitters	
Razorback Camper Sales	
Wild Bill's Outfitter 31	

DESTINATION CITIES/COUNTIES

Bella Vista
Bentonville
Blytheville
Cherokee Village
Conway

Dumas
El Dorado
Eureka Springs
Fairfield Bay
Fayetteville
Forrest City
Fort Smith
Hardy
Harrison
Helena
Holiday Island
Hope
Jasper
Jonesboro
Hot Springs
Lake Village
Little Rock
Lowell
Marianna
McGehee
Mena
Monticello
Mountain Home
Murfreesboro
Newport
Newton County
North Little Rock
Osceola/South Mississippi County 89
Paragould61
Piggott
Pine Bluff
Randolph County
Russellville
Siloam Springs
Springdale
Stuttgart
Texarkana
Van Buren
Walnut Ridge 60
Weiderkehr Village
West Memphis
Wilson

LODGING

1886 Crescent Hotel and Spa
AC Hotel
Americas Best Value Inn, Arkadelphia 131
Americas Best Value Inn, Bryant
Americas Best Value Inn, Camden
Americas Best Value Inn, Little Rock
Americas Best Value Inn, Smackover
Basin Park Hotel
Best Western Inn of the Ozarks
Best Western Winners Circle 140
Best Westerns of Arkansas
Cliff House Inn
Country Inn and Suites, Hot Springs
Edwardian Inn





Home2 Suites, Hot Springs
Hot Springs Treehouses
Hotel Louis
Inn at the Mill
Knights Inn, Searcy
La Quinta Inn and Suites, Hot Springs
Motel 6, Hot Springs
Quality Inn, Hot Springs
Quality Inn and Suites, Mountain Home 176
Red Roof Inn, Hot Springs

REGIONAL TOURISM ASSOCIATIONS & VISITOR INFORMATION

Arkansas Delta Byways 61, 77, 84-97, 105,
108, 119, 124, 125, 127
Arkansas River Valley Tri-Peaks 135, 165
Arkansas' Land of Legends
Arkansas's Great Southwest
Diamond Lakes Travel Association
Heart of Arkansas 19, 38, 111, 137
Living in Arkansas
Ozark Gateway
Ozark Mountain Region IFC, 1, 6-7, 30-33, 51-53,
161, 163, 173, 175-176, 184, IBC
Western Arkansas' Mountain Frontier

RESORTS/MARINAS

Edgewater Resort
Gaston's White River Resort IBC
His Place Resort
Iron Mountain Lodge & Marina 45
Mountain Harbor Resort & Spa
Quarry Marina
Rainbow Drive Resort
Self Creek Lodge & Marina
Stetson's on the White
White River Inn, The
White River Trout Club

RESTAURANTS

La Hacienda Mexican Restaurant	143
Steinhaus Keller	145
Wilson Cafe & Tavern	.91

870-741-1789 ExploreHarrison.com






YOUR OUTDOOR HEADQUARTERS

Nestled in the Ozark Mountains of north central Arkansas, Harrison welcomes you with Southern hospitality to our vibrant blend of contemporary style and traditional Ozark heritage. Whether you're here for vacation fun, hiking, canoeing the Buffalo National River or winding through our hills on a bike or motorcycle, exploring Harrison will be a great experience.







A First-Class Time... EVERY TIME.

There's one name in trout fishing, and it is Gaston's. America's #1 trout fishing resort is legendary, luring anglers from coast to coast for the ultimate White River experience. Come fish in style and comfort as part of the Gaston's family.

- FIRST-CLASS GUIDE SERVICE
- LODGING
- ONE OF THE SOUTH'S FINEST RESTAURANTS
- PRIVATE CLUB
- TENNIS COURTS
- SWIMMING POOL
- NATURE TRAILS
- CONFERENCE LODGE
- LANDING STRIP FOR FLY-IN GUESTS



1777 River Road, Lakeview, AR 72642 870-431-5202 • Email gastons@gastons.com Lat 36° 20' 55" N Long 92° 33' 25" W



Gastons.com



Scan to see some great catches at Gaston's ARKANSAS TOURISM 1 Capitol Mall | Little Rock, ar 72201 Arkansas.com

